

PETITION FOR DIRECT ANNEXATION BY UNANIMOUS APPROVAL

TO: The Honorable Common Council of the City of New Holstein

Cullen Peltier, City Administrator/Clerk-Treasurer 2110 Washington Street New Holstein, Wisconsin 53061

State Department of Transportation – Division Administrator ("Petitioner") hereby respectfully petitions the Common Council of the City of New Holstein pursuant to Section 66.0217 of the Wisconsin Statutes, for the direct annexation to the City of New Holstein, Calumet County, Wisconsin (the "City"), and the detachment from the Town of New Holstein (the "Town"), of the territory described below in Paragraph 6 (the "Territory"). In support of this petition, the Petitioner alleges and represents the following:

- 1. The Petitioner is the sole owner of the right of way within the Territory.
- 2. There are no electors who reside in the Territory.
- 3. The population of the Territory is zero (0).
- 4. The purpose of this Petition for annexation of the Territory to the City is to obtain the benefits to be derived from owning the right of way located within the limits of the City, including, but not limited to having access to municipal services. The Petitioners believe it to be in their own best interests and the best interests of the surrounding area to have the Territory annexed to the City.
- 5. The Territory is contiguous to the City.
- 6. Part of the Southwest 1/4 of the Northeast 1/4 of Section 9, Township 17 North, Range 20 East, Town of New Holstein, Calumet County, Wisconsin more fully described as follows:

Commencing at the North 1/4 corner of said Section 9; thence S00°10'13"W, 1325.91 feet on the west line of said Northeast 1/4 to the northwest corner of said Southwest 1/4 of the Northeast 1/4; thence S89°28'42"E, 93.03 feet on the north line of said Southwest 1/4 of the Northeast 1/4 to the southwest right of way of State Trunk Highway '32-57', the POINT OF BEGINNING; thence continuing on said north line S89°28'42"E, 140.87 feet to the northeast right of way of said State Trunk Highway '32-57'; thence 453.14 feet on the arc of a 2241.94 foot radius curve to the left, having a long chord which bears S28°36'32"E, 452.37 feet on said northeast right of way; thence S34°23'27"E, 784.59 feet on said northeast right of way; thence 96.34 feet on the arc of a 2814.79 foot radius curve to the left, having a long chord which bears S35°22'17"E, 96.34 feet on said northeast right of way; thence N89°33'25"W, 123.70 feet to said southwest right of way; thence 25.66 feet on the arc of a 2914.79 foot radius curve to the right, having a long chord which bears N34°38'35"W, 25.66 feet on said

southwest right of way; thence N34°23'27"W, 784.58 feet on said southwest right of way; thence 319.60 feet on the arc of a 2341.94 foot radius curve to the right, having a long chord which bears N30°29'23"W, 319.35 feet on said southwest right of way; thence N32°08'33"W, 212.26 feet on said southwest right of way to the Point of Beginning.

7. Attached to this Petition as <u>Exhibit A</u> is a scale map which depicts the boundaries of the Territory.

Dated this 6th day of November, 2023

_Rebecca Burkel__

Rebecca Burkel – Division Administrator State Department of Transportation – Division of Transportation System Development

Right of Way Annexation Map





1250 Centennial Centre Blvd Hobart, WI 54155 920-662-9641 releeinc.com

RECEIVED

April 30, 2024

Municipal Boundary Review Wisconsin Dept. of Admin.

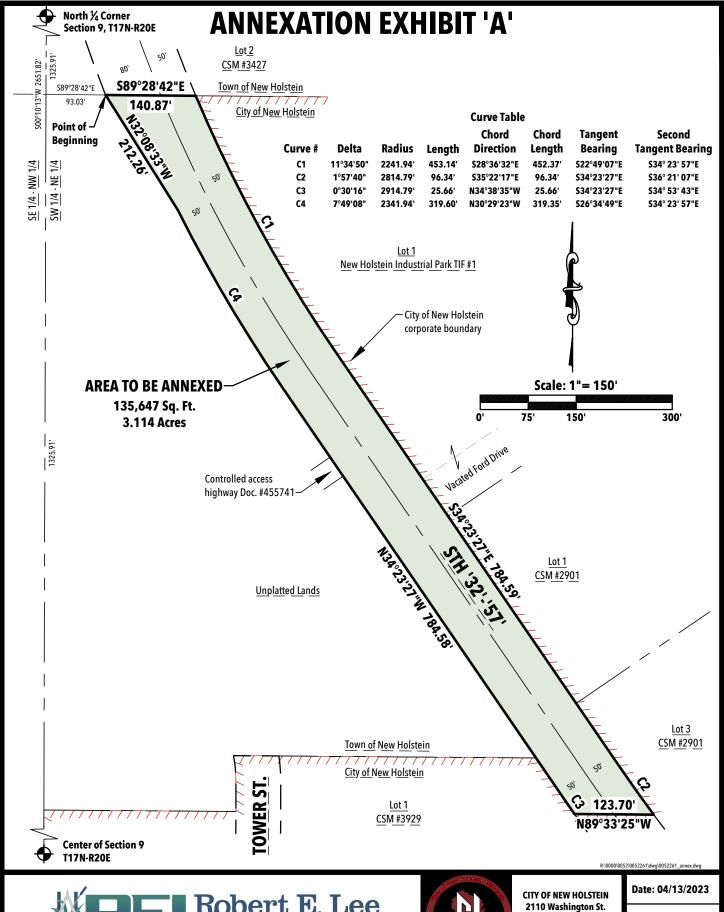
ANNEXATION LEGAL DESCRIPTION

Part of the Southwest 1/4 of the Northeast 1/4 of Section 9, Township 17 North, Range 20 East, Town of New Holstein, Calumet County, Wisconsin more fully described as follows:

Commencing at the North 1/4 corner of said Section 9; thence S00°10'13"W, 1325.91 feet on the west line of said Northeast 1/4 to the northwest corner of said Southwest 1/4 of the Northeast 1/4; thence S89°28'42"E, 93.03 feet on the north line of said Southwest 1/4 of the Northeast 1/4 to the southwest right of way of State Trunk Highway '32-57', the POINT OF BEGINNING; thence continuing on said north line S89°28'42"E, 140.87 feet to the northeast right of way of said State Trunk Highway '32-57'; thence 453.14 feet on the arc of a 2241.94 foot radius curve to the left, having a long chord which bears S28°36'32"E, 452.37 feet on said northeast right of way; thence S34°23'27"E, 784.59 feet on said northeast right of way; thence 96.34 feet on the arc of a 2814.79 foot radius curve to the left, having a long chord which bears S35°22'17"E, 96.34 feet on said northeast right of way; thence N89°33'25"W, 123.70 feet to said southwest right of way; thence 25.66 feet on the arc of a 2914.79 foot radius curve to the right, having a long chord which bears N34°38'35"W, 25.66 feet on said southwest right of way; thence N34°23'27"W, 784.58 feet on said southwest right of way; thence 319.60 feet on the arc of a 2341.94 foot radius curve to the right, having a long chord which bears N30°29'23"W, 319.35 feet on said southwest right of way; thence N32°08'33"W, 212.26 feet on said southwest right of way to the Point of Beginning.

As shown and dimensioned on the attached Annexation Exhibit 'A'.

Said parcel contains 135,647 Square Feet (3.114 Acres) of land more or less.







New Holstein, WI 53061

Office (920) 898-5766

REL Job #:0052261

Exhibit Sheet 1 of 1

Annexation Review Questionnaire

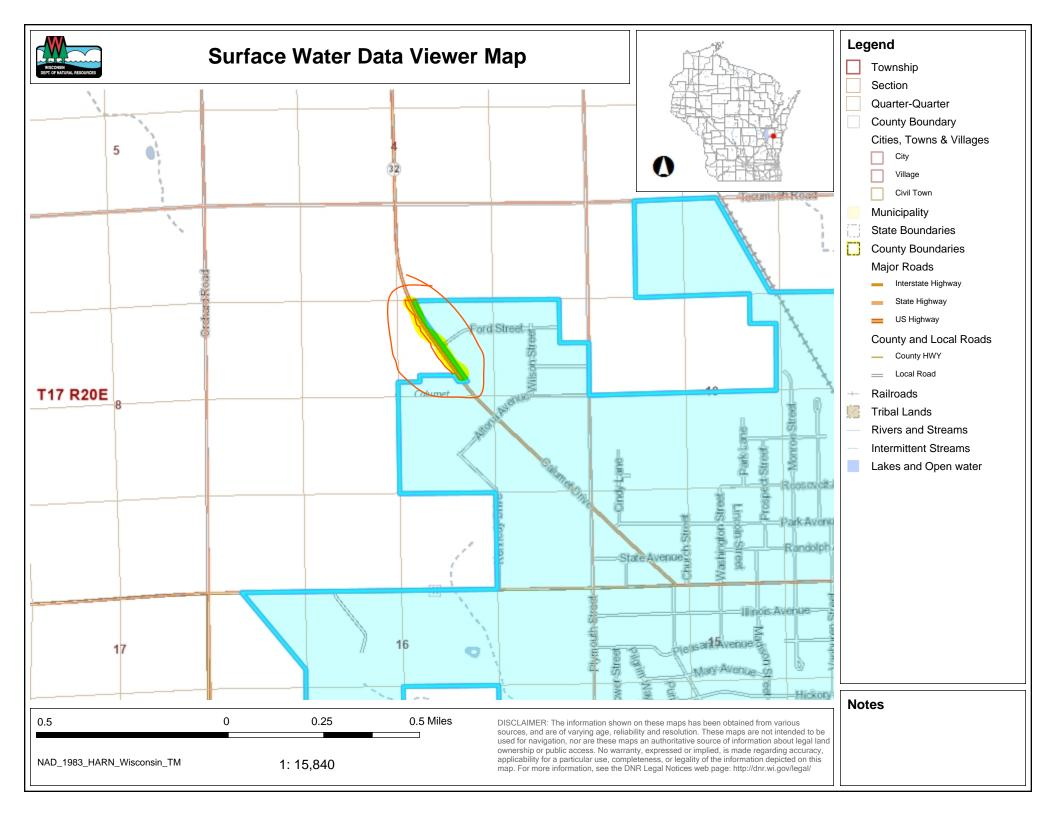
Wisconsin Department of Administration

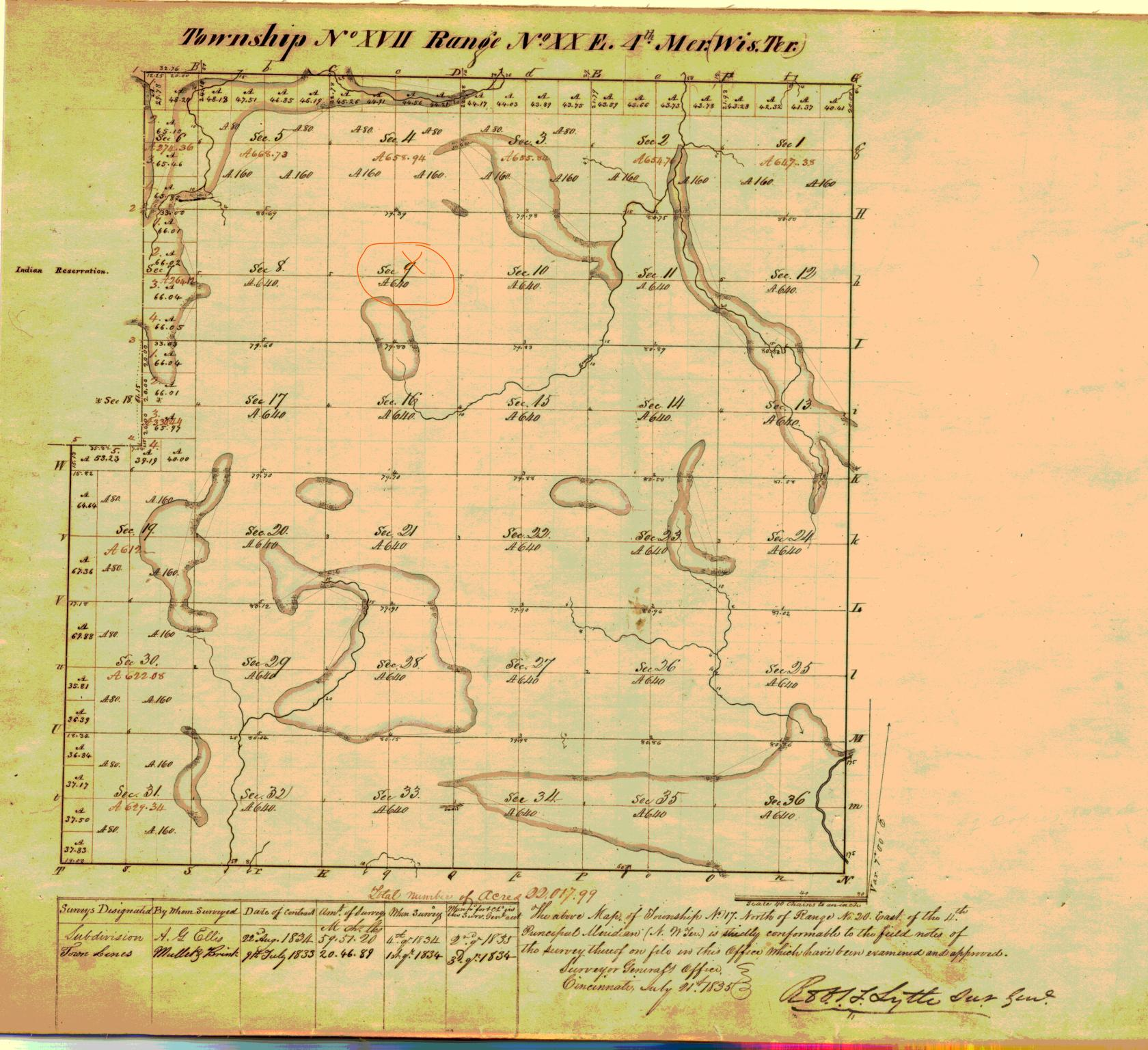
WI Dept. of Administration
Municipal Boundary Review
PO Box 1645
Madison WI 53701
608-264-6102 Fax: 608-264-6104
wimunicipalboundaryreview@wi.gov
http://doa.wi.gov/municipalboundaryreview

Petitioner: Wisconsin DOT		Detition	n Number: 14666	
1. Territory to be annexed: From TO	WN OF NEW HOLSTE	To CITY OF NEW HOLSTEIN	1	
2. Area (Acres): 3.114				
3. Pick one: Property Tax Payment	s	OR ☐ Boundary Agreement		
a. Annual town property tax on territory to be annexed:		a. Title of boundary agreement		
\$ <u>0</u>		b. Year adopted		
b. Total that will be paid to Town		c. Participating jurisdictions		
(annual tax multiplied by 5 years):		d. Statutory authority (pick one)		
c. Paid by: ☐ Petitioner ☐ City ☐] Village	□ s.66.0307 □ s.66.0225 □	s.66.0301	
☑ Other: N/A				
4. Resident Population: Electors:0 Total:0				
5. Approximate present land use of territory:				
Residential:% Recreati	ional:% Co	mmercial:% Industrial:	%	
Undeveloped:% N/A: Transportation				
6. If territory is undeveloped, what is the anticipated use ?				
Residential:% Recreational:% Commercial:% Industrial:%				
Other:%				
Comments: Highway right of way				
7. Has a □ preliminary or □ final plat been submitted to the Plan Commission: □ Yes □ No				
Plat Name: N/A				
8. What is the nature of land use adjacent to this territory in the city or village?				
Commerical and farmlands				
In the town?:farmlands				
9. What are the basic service needs that precipitated the request for annexation?				
☐ Sanitary sewer ☐ \	Water supply □ S	Storm sewers		
☐ Police/Fire protection ☐ I	EMS 🗆 2	Zoning		
Other N/A				

10. Is the city/village or town capable of providing needed utility services?				
City/Village ☑ Yes ☐ No Town	□ Yes □ No			
If yes, approximate timetable for providing service:	City/Village Town			
Sanitary Sewers immediately				
or, write in number of years.				
Water Supply immediately	ℷ 🗆			
or, write in number of years.				
Will provision of sanitary sewers and/or water supply to the territory proposed for annexation require capital				
expenditures (i.e. treatment plant expansion, new lift stations, interceptor sewers, wells, water storage facilities)?				
□ Yes ⊠ No				
If yes, identify the nature of the anticipated improvements and their probable costs:				
11. Planning & Zoning:				
a. Do you have a comprehensive plan for the City/Village/Town? ☐ Yes ☐ No				
Is this annexation consistent with your comprehensive plan? ☐ Yes ☐ No				
h. How is the appearation territory now zoned? Transportation				
b. How is the annexation territory now zoned?Transportation				
Transportation				
C. How will the land be zoned and used it annexed?				
12. Elections: ☐ New ward or ☐ Existing ward? Will the annexation create a new ward or join an existing ward? For more information, please contact the Wisconsin Election Commission at (608) 266-8005, elections@wi.gov or see their				
annexation checklist here: http://elections.wi.gov/forms/el-100				
N/A				
13. Other relevant information and comments bearing upon the public interest in the annexation:				
The City is working with WisDOT to transfer the right-of-way from the Town of New Holstein to the City of New Holstein for signage and drainage needs in the area.				
to the City of New Holstein for signage and drainage needs in the area.				
Prepared by: ☐ Town ☒ City ☐ Village	Please RETURN PROMPTLY to:			
Name: Cullen Peltier, Clerk	wimunicipalboundaryreview@wi.gov			
Email: cullenp@cnhwi.org	- Municipal Boundary Review			
Phone: 920-898-5766	PO Box 1645, Madison WI 53701			
Date: May 9, 2024	Fax: (608) 264-6104			
(March 2019)				

(March 2018)







TONY EVERS
GOVERNOR
KATHY BLUMENFELD
SECRETARY

Municipal Boundary Review PO Box 1645, Madison WI 53701

Voice (608) 264-6102 Fax (608) 264-6104 Email: wimunicipalboundaryreview@wi.gov Web: http://doa.wi.gov/municipalboundaryreview

May 21, 2024

PETITION FILE NO. 14666

CULLEN PELTIER, CLERK CITY OF NEW HOLSTEIN 2110 WASHINGTON STREET NEW HOLSTEIN, WI 53061-1045 LYNN PENDLETON, CLERK TOWN OF NEW HOLSTEIN W1465 TECUMSEH RD. NEW HOLSTEIN, WI 53061-9777

Subject: WISCONSIN DOT ANNEXATION

The proposed annexation submitted to our office on April 30, 2024, has been reviewed and found to be in the public interest. In determining whether an annexation is in the public interest, s. 66.0217 (6), Wis. Stats. requires the Department to examine "[t]he shape of the proposed annexation and the homogeneity of the territory with the annexing village or city...." so as, to ensure the resulting boundaries are rational and compact. The statute also requires the Department to consider whether the annexing city or village can provide needed municipal services to the territory. The subject petition is for territory that is reasonably shaped and contiguous to the City of New Holstein, which is able to provide needed municipal services.

The Department reminds clerks of annexing municipalities of the requirements of s. 66.0217 (9)(a), Wis. Stats., which states:

"The clerk of a city or village which has annexed shall file immediately with the secretary of administration a certified copy of the ordinance, certificate and plat, and shall send one copy to each company that provides any utility service in the area that is annexed. The clerk shall record the ordinance with the register of deeds and file a signed copy of the ordinance with the clerk of any affected school district..."

State and federal aids based on population and equalized value may be significantly affected through failure to file with the Department of Administration. Please file a copy of your annexing ordinance, including a statement certifying the population of the annexed territory. **Please include your MBR number 14666 with your ordinance.** Ordinance filing checklist available at http://mds.wi.gov/, click on "Help on How to Submit Municipal Records". Email scanned copy of required materials (color scan maps with color) to mds.gov or mail to: Wisconsin Department of Administration, Municipal Boundary Review, PO Box 1645, Madison WI 53701-1645.

The petition file is available for viewing at: http://mds.wi.gov/View/Petition?ID=2740
Please call me at (608) 264-6102, should you have any questions concerning this annexation review.

Sincerely,

Erich Schmidtke, Municipal Boundary Review

cc: petitioner