**Direct Annexation by unanimous** 

(Wis. Stat. 66.127 (2)

Approval of land to

the Village of Genoa City

Walworth County Wi.

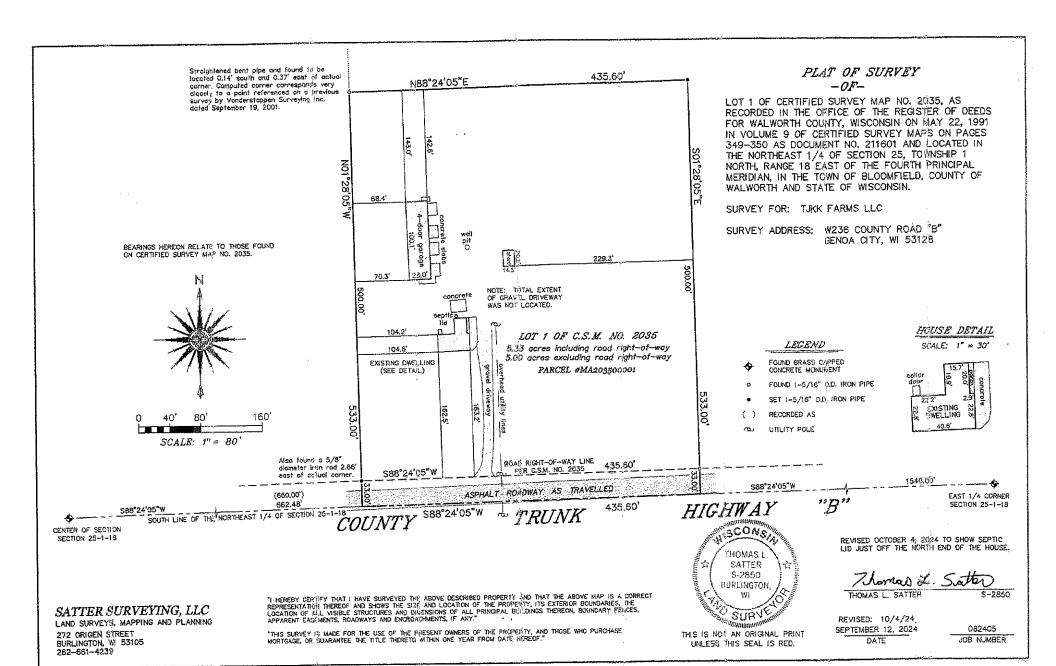
The undersigned Sara and Andrew Rubin as the property owner hereby petition the Village of Genoa City (herein after referred to as "village") for direct annexation to the village. Of the property described in paragraph 1. Below and in this regard requests and represents as follows.

- 1. Sara and Andrew as the property owner respectively of the real property currently located in the Town of Bloomfield, Walworth County, Wisconsin.
- 2. That attached scale map show boundaries and the full legal description to be annexed is attached and marked as Exhibit "A"
- 3. That property to be annexed is contiguous to the village.
- 4. That the population of the property is (0) and therefore there are zero (0) electors
- 5. The undersigned further requests the zoning classifications be permanently assigned to the property to be annexed legally described in exhibit "A" attached and shall be zoned Ag ( )
- 6. The undersigned owner reserves the right to withdraw this petition at any time prior to the adoption of the annexation ordinance should it appear that the village will not be able to provide necessary zoning, such other matter which would vitiate the development plans of the property owner.

The undersigned petitioner respectfully request direct annexation of the property described above to the Village of Genoa City pursuant to provisions of 66.127 Wis Stat and for permanent zoning approval set forth to be dated the 15<sup>th</sup> of October 2024

Property Owner

Sara and Andrew Rubin



## **EXHIBIT A**

## Lands to be Annexed 5.33 acres Village of Genoa City, Walworth County, WI

Lot 1 of Certified Survey Map No 2035, being a part of the Northeast 1/4 of Section 25, Town 1 North, Range 18 East, in the Town of Bloomfield, Walworth County, Wisconsin, bounded and described as follows:

Commencing at the Southeast corner of said Northeast 1/4 Section;

thence South 88°24′05″ West along the South line of said 1/4 Section 1545.79 feet to the point of beginning;

thence continuing South 88°24′05" West 435.60 feet to the point;

Thence North 01°28'05" West 533.00 feet to a point;

Thence North 88°24'05" East 435.60 feet to a point;

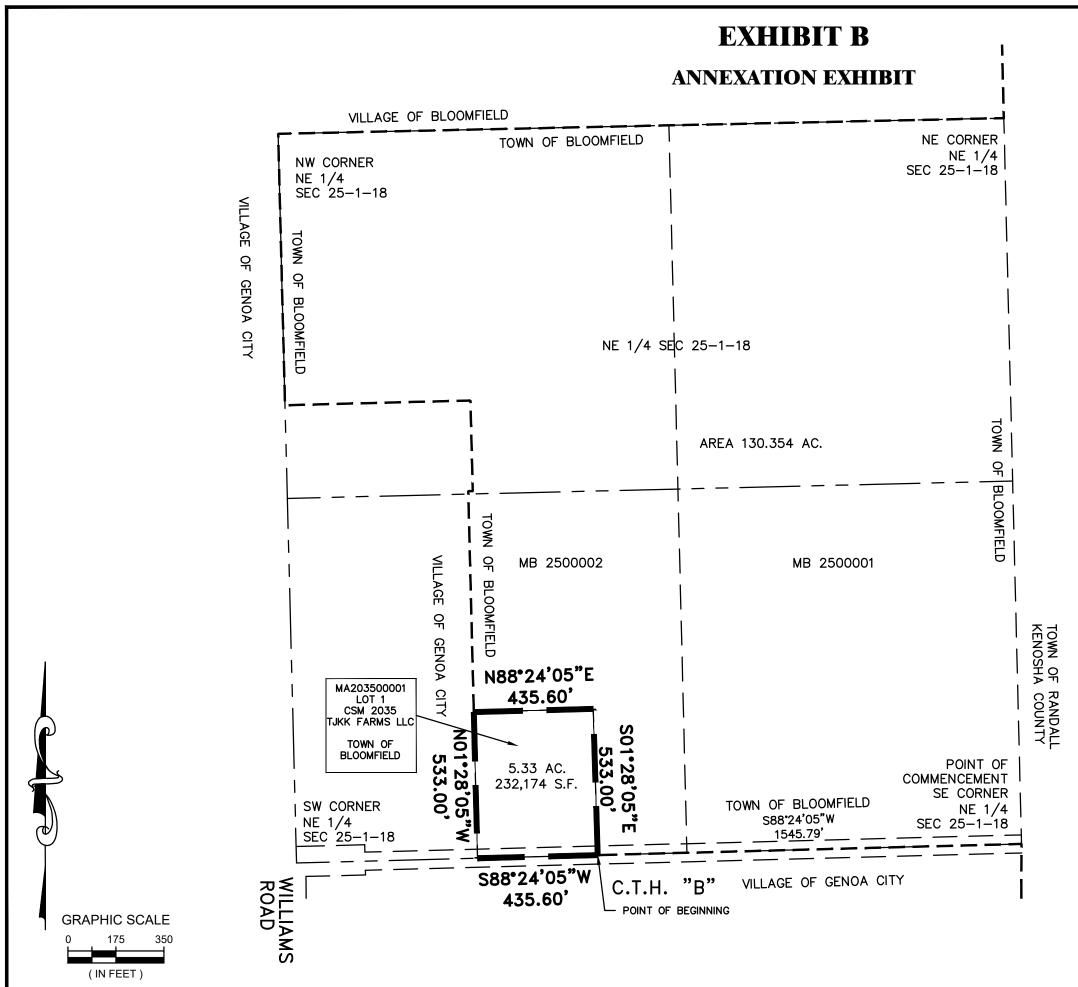
Thence South 01°28'05" East 533.00 feet to a point.

Containing 5.33 acres.

.

Prepared by: John P. Casucci, PLS Date: October 23, 2024

Project No.: 2240900



PREPARED FOR: VILLAGE OF GENOA CITY PROJECT NO. 2240900 JPC OCTOBER 23, 2024



16745 W. Bluemound Road Brookfield, WI 53005-5938 (262) 781-1000 rasmith.com

SHEET 1 OF 1

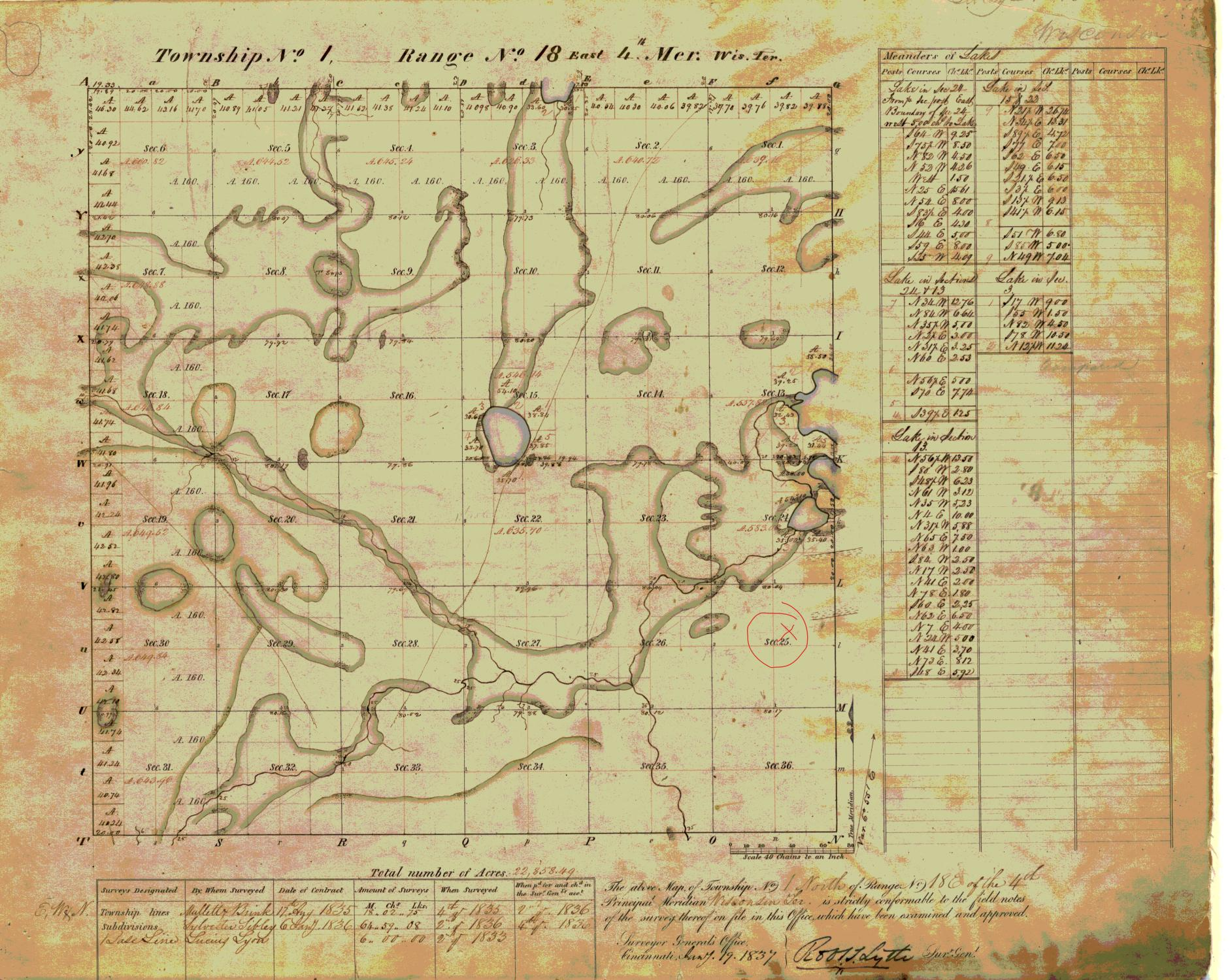
## **Annexation Review Questionnaire**

## Wisconsin Department of Administration

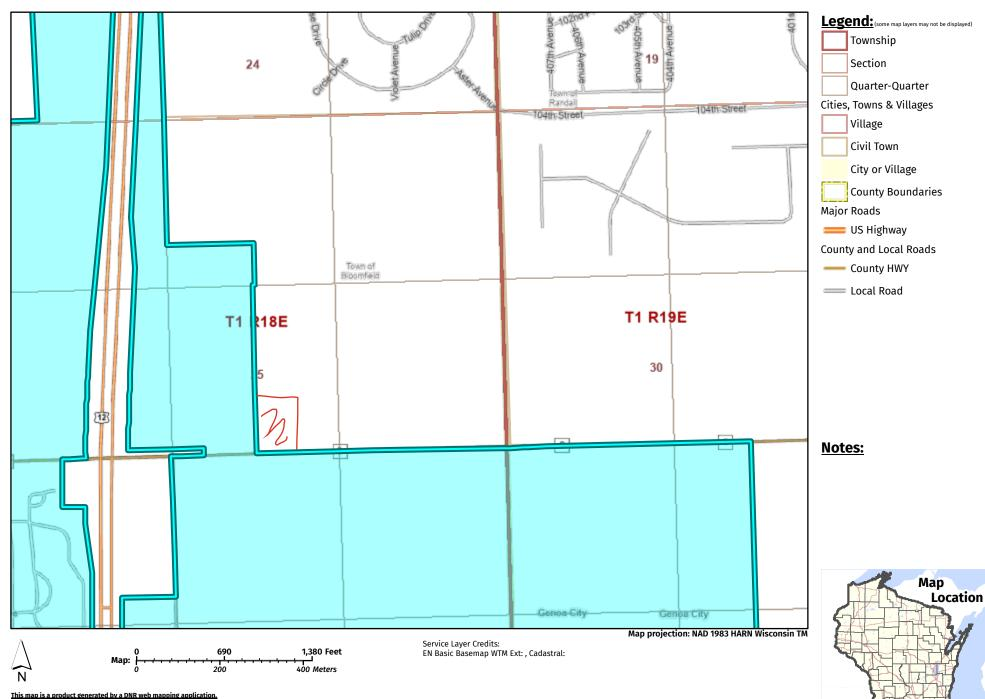
WI Dept. of Administration
Municipal Boundary Review
PO Box 1645
Madison WI 53701
608-264-6102 Fax: 608-264-6104
wimunicipalboundaryreview@wi.gov
http://doa.wi.gov/municipalboundaryreview

Petitioner: Rubin	Petition Number: 14735							
1. Territory to be annexed: From TOWN OF BLOOMFIELD	To VILLAGE OF GENOA CITY							
2. Area (Acres): 5. 3350	•							
3. Pick one:   ☐ Property Tax Payments  O	R							
a. Annual town property tax on territory to be annexed:	a. Title of boundary agreement							
\$ <u>765,59</u>	b. Year adopted							
b. Total that will be paid to Town	c. Participating jurisdictions							
(annual tax multiplied by 5 years): 3,827.95	d. Statutory authority (pick one)							
c. Paid by: ☐ Petitioner ☐ City     Village	□ s.66.0307 □ s.66.0225 □ s.66.0301							
☐ Other:								
4. Resident Population: Electors: 67 Total: 80								
5. Approximate <b>present land use</b> of territory:								
Residential: 100 % Recreational:% Com	mercial:% Industrial:%							
Undeveloped:%								
6. If territory is undeveloped, what is the anticipated use?								
Residential:% Recreational:% Commercial:% Industrial:%								
Other:%								
Comments:								
7. Has a □ preliminary or □ final plat been submitted to the Plan Commission: ℚ Yes □ No								
Plat Name:								
8. What is the nature of land use adjacent to this territory in the city or village?  Village of Genoa City								
In the town?:								
9. What are the <b>basic service needs</b> that precipitated the reque	act for appoyation?							
☐ Sanitary sewer ☐ Water supply ☐ Storm sewers								
Police/Fire protection								
Other	alling							

10. Is the city/village or town capable of providing needed utility services?								
City/Village 🔁 Y	es 🗆	No	Town		Yes	A	No	
If yes, approximate t	imetable	for providing	ng service:	City	/Village		Town	
Sa	<u>nitary Se</u>	wers imme	diately				N. A.	
or,	write in r	number of y	years.	-	_		Nevel	
W	ater Sunn	<u>ly</u> immedia	ately				Q ,	
		number of y					News	
OI,	wille iii i	iumber or y	years.	-			1132001	
Will provision of sanitary sewers and/or water supply to the territory proposed for annexation require capital expenditures (i.e. treatment plant expansion, new lift stations, interceptor sewers, wells, water storage facilities)?  ☐ Yes ☐ No								
If yes, identify the nature of the anticipated improvements and their probable costs:								
11. Planning & Zoning:								
a. Do you have a comprehensive plan for the City/Village/Town?								
Is this annexation consistent with your comprehensive plan?								
b. How is the annexation territory now zoned? Agricultural								
c. How will the land be zoned and used if annexed?								
12. Elections: New ward or □ Existing ward? Will the annexation create a new ward or join an existing ward? For more information, please contact the Wisconsin Election Commission at (608) 266-8005, elections@wi.gov or see their annexation checklist here: <a href="http://elections.wi.gov/forms/el-100">http://elections.wi.gov/forms/el-100</a>								
13. Other relevant information and comments bearing upon the public interest in the annexation:								
Prepared by: 💢 Town	☐ City	☐ Villaç	ge		Please	RE	TURN PROMPTLY to:	
Name: Lori	R. Do	mino			wimuni	cipa	alboundaryreview@wi.gov	
Email: townch	WKQ.	townof	bloomfield.	COM	*		oundary Review	
Phone: 262-279-6039 ext 6				PO Box 1645, Madison WI 53701				
Date: a los l	2025	5			Fax: (60	08) 2	264-6104	
(March 2018)								









TONY EVERS
GOVERNOR
KATHY BLUMENFELD
SECRETARY

**Municipal Boundary Review** PO Box 1645, Madison WI 53701

Voice (608) 264-6102 Fax (608) 264-6104 Email: <a href="mailto:wimunicipalboundaryreview@wi.gov">wimunicipalboundaryreview@wi.gov</a> Web: <a href="mailto:http://doa.wi.gov/municipalboundaryreview">http://doa.wi.gov/municipalboundaryreview</a>

February 15, 2025

PETITION FILE NO. 14735

JACKIE PETRITIS, CLERK VILLAGE OF GENOA CITY PO BOX 428 GENOA CITY, WI 53128-0428 LORI DOMINO, CLERK TOWN OF BLOOMFIELD PO BOX 704 PELL LAKE, WI 53157-0704

Subject: RUBIN ANNEXATION

The proposed annexation submitted to our office on January 24, 2025, has been reviewed and found to be in the public interest. In determining whether an annexation is in the public interest, s. 66.0217 (6), Wis. Stats. requires the Department to examine "[t]he shape of the proposed annexation and the homogeneity of the territory with the annexing village or city...." so as, to ensure the resulting boundaries are rational and compact. The statute also requires the Department to consider whether the annexing city or village can provide needed municipal services to the territory. The subject petition is for territory that is reasonably shaped and contiguous to the Village of Genoa City, which is able to provide needed municipal services.

The Department reminds clerks of annexing municipalities of the requirements of s. 66.0217 (9)(a), Wis. Stats., which states:

"The clerk of a city or village which has annexed shall file immediately with the secretary of administration a certified copy of the ordinance, certificate and plat, and shall send one copy to each company that provides any utility service in the area that is annexed. The clerk shall record the ordinance with the register of deeds and file a signed copy of the ordinance with the clerk of any affected school district..."

State and federal aids based on population and equalized value may be significantly affected through failure to file with the Department of Administration. Please file a copy of your annexing ordinance, including a statement certifying the population of the annexed territory. **Please include your MBR number 14735 with your ordinance.** Ordinance filing checklist available at <a href="http://mds.wi.gov/">http://mds.wi.gov/</a>, click on "Help on How to Submit Municipal Records". Email scanned copy of required materials (color scan maps with color) to <a href="make-mailto:mds.wi.gov">mds.wi.gov</a> or mail to: Wisconsin Department of Administration, Municipal Boundary Review, PO Box 1645, Madison WI 53701-1645.

The petition file is available for viewing at: <a href="http://mds.wi.gov/View/Petition?ID=2809">http://mds.wi.gov/View/Petition?ID=2809</a>
Please call me at (608) 264-6102, should you have any questions concerning this annexation review.

Sincerely,

Erich Schmidtke, Municipal Boundary Review

cc: petitioner