PETITION FOR DIRECT ANNEXATION

TO: Village of Reeseville Attn: Margaret Schmidt Village Clerk Municipal Building 206 S. Main Street Reeseville, WI 53579

> Town of Lowell Attn: Matt Yuenger Town Clerk W8906 W O'Sixteen Road Reeseville, WI 53579

The undersigned, constituting 100% of the owners of and electors residing in the following described territory located in the Town of Lowell, Dodge County, Wisconsin, lying contiguous to the Village of Reeseville, petition the Village Board of the Village of Reeseville to annex the territory described below and shown upon the attached map as permitted under Wis. Stat. sec. 66.0217, to the Village of Reeseville, Dodge County, Wisconsin.

The real property of the territory proposed to be annexed is particularly described as provided on the attached **Exhibit A** and as stated below:

A part of the Northwest 1/4 of the Northeast 1/4, Section 28, T. 10 N. – R. 14 E., Town of Lowell, Dodge County, Wisconsin and being more particularly described as follows:

Commencing at the Northwest corner of the Northeast 1/4, said Section 28; thence South 88°-42'-23" East along the North line of the Northeast 1/4, said Section 28, 1287.40 to the Northeast corner of the West 1/2 of the Northeast 1/4, said Section 28 and to the **point of beginning**; thence South 11°-28'-28" West along the Westerly line of Lot 1, Certified Survey Map No. 7094, recorded in Volume 48, Page 315, Certified Survey Maps, Dodge County Register of Deeds Office as Document No. 1237384, said line being the Westerly line of the plat of Whispering Woods, recorded in Plats, Cabinet "C", Page 2, said Register of Deeds Office as Document No. 1083401, said line further being a Westerly line of Lot 2, Certified Survey Map No. 5390, recorded in Volume 35, Page 185, said Certified Survey Maps as Document No. 1003385, 677.00 feet to a Northerly corner of said Lot 2, Certified Survey Map No. 5390; thence North 89°-02'-11" West along a North line of Lot 1 and Lot 2, said Certified Survey Map No. 5390, 322.80 feet; thence North 15°-54'-19" East, 358.02 feet; thence North 48°-52'-29" East, 477.01 feet to the point of beginning and containing 3.533 acres (153,902 Sq. Ft.) more or less and being subject to all easements and restrictions of record.

SAID PARCEL CONTAINS (+/-) 153,902 SQUARE FEET, OR (+/-) 3.533 ACRES

This petition is executed in duplicate for filing one copy with the Village Clerk of the Village of Reeseville, Dodge County, Wisconsin, and one copy with the Town Clerk of the Town of Lowell, Dodge County, Wisconsin. Attached to each copy as **Exhibit B** is a scale map

showing the boundary of the above-described real property and showing the relationship of such territory to the Village of Reeseville, Dodge County, Wisconsin.

The purpose of the proposed annexation is:

The undersigned has acquired the proposed annexation territory and the purchaser desires to annex the property to the Village of Reeseville and combine the same with adjacent property owned by the undersigned already within the Village of Reeseville. The undersigned will, as necessary connect to municipal services located within and available to properties located within the Village.

There are _____ persons residing in the territory.

t day of February 2025. Dated this

PES Real Estate, LLC By: Paul E. Scharfman

**All owners and residents (if any) of the territory to be annexed must sign. If the owner is a business entity, all appropriate officers or members of the business entity must sign.

State State and a state of the state of the

Exhibit A

Legal Description of Land to be Annexed

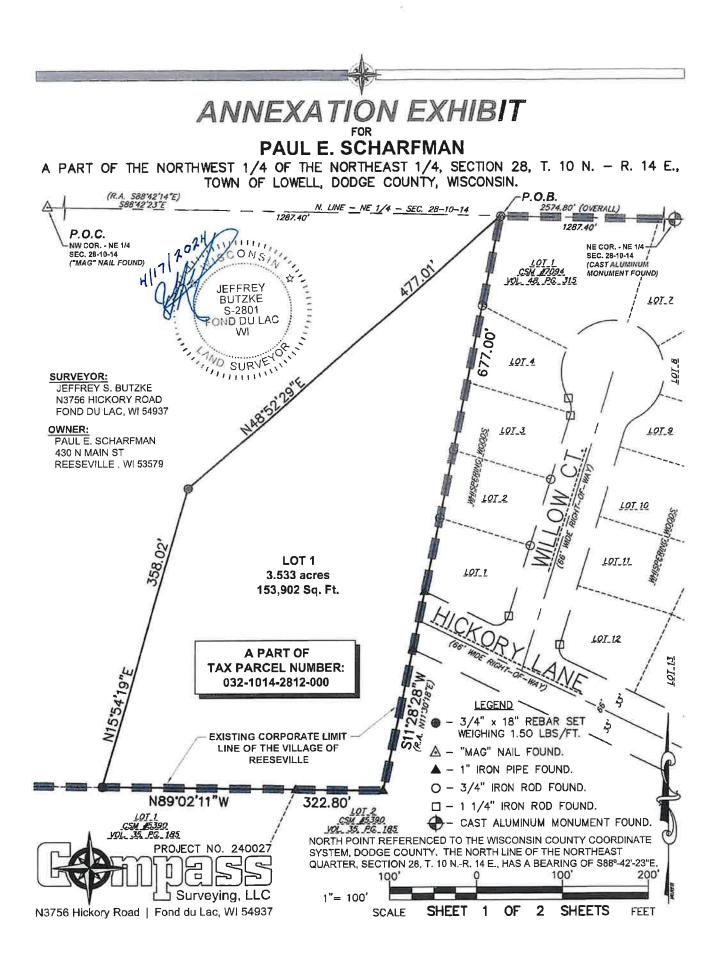
A part of the Northwest 1/4 of the Northeast 1/4, Section 28, T. 10 N. – R. 14 E., Town of Lowell, Dodge County, Wisconsin and being more particularly described as follows:

Commencing at the Northwest corner of the Northeast 1/4, said Section 28; thence South 88°-42'-23" East along the North line of the Northeast 1/4, said Section 28, 1287.40 to the Northeast corner of the West 1/2 of the Northeast 1/4, said Section 28 and to the **point of beginning**; thence South 11°-28'-28" West along the Westerly line of Lot 1, Certified Survey Map No. 7094, recorded in Volume 48, Page 315, Certified Survey Maps, Dodge County Register of Deeds Office as Document No. 1237384, said line being the Westerly line of the plat of Whispering Woods, recorded in Plats, Cabinet "C", Page 2, said Register of Deeds Office as Document No. 1083401, said line further being a Westerly line of Lot 2, Certified Survey Map No. 5390, recorded in Volume 35, Page 185, said Certified Survey Maps as Document No. 1003385, 677.00 feet to a Northerly corner of said Lot 2, Certified Survey Map No. 5390; thence North 89°-02'-11" West along a North line of Lot 1 and Lot 2, said Certified Survey Map No. 5390, 322.80 feet; thence North 15°-54'-19" East, 358.02 feet; thence North 48°-52'-29" East, 477.01 feet to the point of beginning and containing 3.533 acres (153,902 Sq. Ft.) more or less and being subject to all easements and restrictions of record.

SAID PARCEL CONTAINS (+/-) 153,902 SQUARE FEET, OR (+/-) 3.533 ACRES.

Exhibit B

Scale Map Showing Boundaries of Land to be Annexed





N3756 Hickory Road | Fond du Lac, WI 54937 | (920) 517-1683 | www.compass-surveying.com

ANNEXATION DESCRIPTION

A PARCEL OF LAND TO BE ANNEXED FROM THE TOWN OF LOWELL TO THE VILLAGE OF REESEVILLE, BEING A PART OF THE NORTHWEST 1/4 OF THE NORTHEAST 1/4, SECTION 28, T. 10 N. - R. 14 E., TOWN OF LOWELL, DODGE COUNTY, WISCONSIN.

A part of the Northwest 1/4 of the Northeast 1/4, Section 28, T. 10 N. - R. 14 E., Town of Lowell, Dodge County, Wisconsin and being more particularly described as follows:

Commencing at the Northwest corner of the Northeast 1/4, said Section 28; thence South 88°-42'-23" East along the North line of the Northeast 1/4, said Section 28, 1287.40 to the Northeast corner of the West 1/2 of the Northeast 1/4, said Section 28 and to the *point of beginning*; thence South 11°-28'-28" West along the Westerly line of Lot 1, Certified Survey Map No. 7094, recorded in Volume 48, Page 315, Certified Survey Maps, Dodge County Register of Deeds Office as Document No. 1237384, said line being the Westerly line of the plat of Whispering Woods, recorded in Plats, Cabinet "C", Page 2, said Register of Deeds Office as Document No. 1083401, said line further being a Westerly line of Lot 2, Certified Survey Map No. 5390, recorded in Volume 35, Page 185, said Certified Survey Maps as Document No. 1003385, 677.00 feet to a Northerly corner of said Lot 2, Certified Survey Map No. 5390; thence North 89°-02'-11" West along a North line of Lot 1 and Lot 2, said Certified Survey Map No. 5390, 322.80 feet; thence North 15°-54'-19" East, 358.02 feet; thence North 48°-52'-29" East, 477.01 feet to the point of beginning and containing 3.533 acres (153,902 Sq. Ft.) more or less and being subject to all easements and restrictions of record.



SHEET 2 OF 2 SHEETS

REAL PROPERTY LISTERS ANNEXATION REVIEW

1. Territory to be annexed:	From Town of:	To City/Village of:
PIN 032-1014-2812-007	Lowell (032)	Village of Reeseville (177)

2. Checklist: (Y) Yes; (N) No; (NA) Not applicable; (NC) Not checked

Location and Position

- _x_(1) Location description by government lot, recorded private claim, 1/4 1/4 section, section, township, range and county
- __x__(2) Contiguous with existing village/city boundaries
- _n/a_ (3) Creates an island area in Township (completely surrounded by city)
- _n/a_ (4) Creates an island area in City (completely surrounded by town)

Petition and Map Information

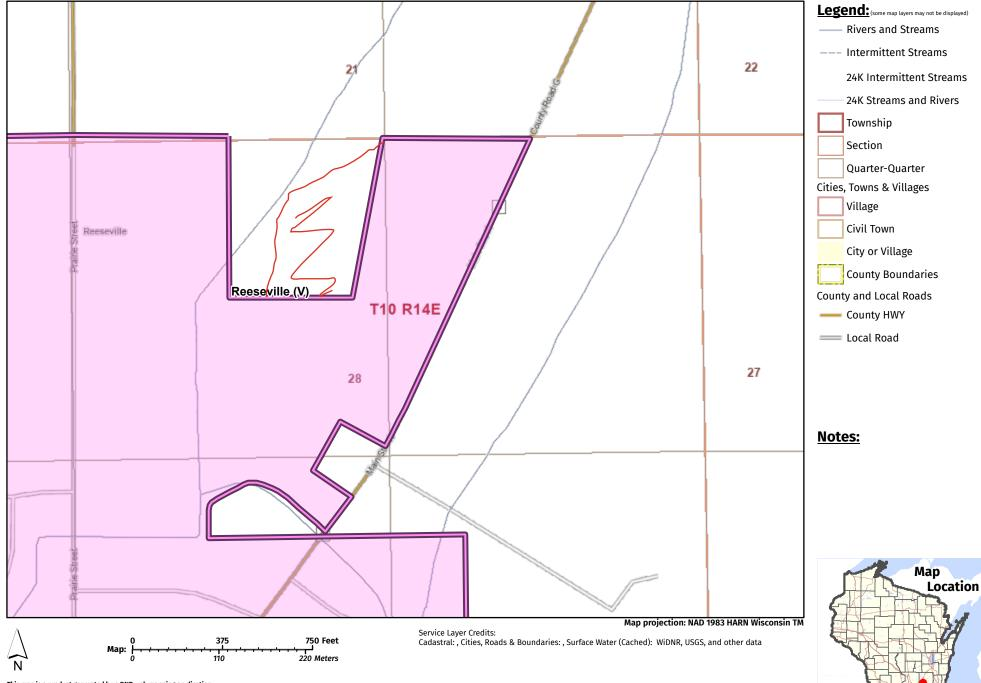
- _y_ (1) Identify owner(s) of annexed land
- __n__(2) Identify parcel ID numbers included in annexation.
- _n/a_ (3) Identify parcel ID numbers being split by annexation
- y_{4} North arrow
- _y_(5) Graphic Scale
- _y_(6) Streets and Highways shown and identified
- _y_(7) Legend
- __y_ (8) Total area/acreage of annexation
- 3. Other relevant information and comments:

The deed was recorded for it in June so technically it has been hanging out there as an unapproved land division since thenbut a new PIN was assigned in the Town of Lowell. The map DOES show the PIN from which it originated from ... just not the recently assigned PIN. I do not view that as a problem and it will be assigned a new PIN or perhaps merged with the owners existing lot already located in the Village of Reeseville.

Prepared by: Title:	David Addison Land Information Office/Manager
Phone:	920-382-5056
Date:	

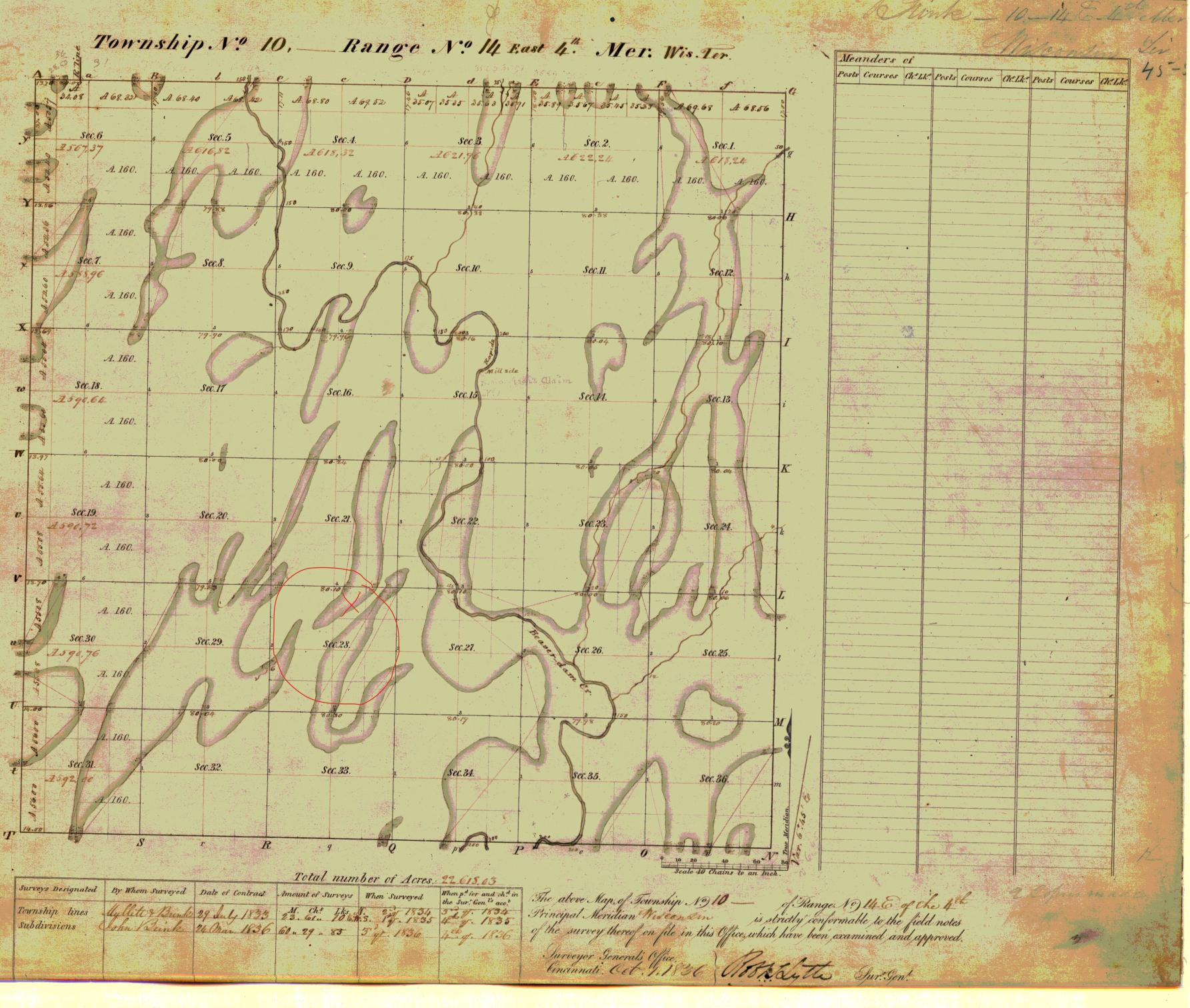
Please **RETURN PROMPTLY** to: Municipal Boundary Review PO Box 1645 Madison WI 53701 (608) 264-6102 **FAX** (608) 264-6104 wimunicipalboundaryreview@wi.gov





This map is a product generated by a DNR web mapping application.

This map is for informational purposes only and may not have been prepared for or be suitable for legal, engineering, or surveying purposes. The user is solely responsible for verifying the accuracy of information before using for any purpose. By using this product for any purpose user agrees to be bound by all disclaimers found here: https://dnr.wisconsin.gov/legal.



		By Whom Surveyed				When p.ª for and ch.ª in the Sur. Gen 1's acc.	inc avove. Man of Johnshing North
	Township lines	Myllett & Brink	29 July 1833	M. Ch' Lks	N. 2:0 1834 5. 14. 1835	3 - 1834 16 - 1834	Principal Meridian Wescon Sin
No.	Subdivisions	Myllett & Bunk	24 Mar. 1836	61 29 83	3'yr. 1836	4th g. 1836	of the survey thereof on file in this Of
				de la constante		and He	Surveyor General's Office.
		子子 法法律法					Cinannati Cet 11836



TONY EVERS GOVERNOR KATHY BLUMENFELD SECRETARY Municipal Boundary Review PO Box 1645, Madison WI 53701 Voice (608) 264-6102 Fax (608) 264-6104 Email: wimunicipalboundaryreview@.wi.gov Web: http://doa.wi.gov/municipalboundaryreview

PETITION FILE NO. 14746

March 27, 2025

MARGARET SCHMIDT, CLERK VILLAGE OF REESEVILLE PO BOX 273 REESEVILLE, WI 53579-0273 KIM M. MANN, CLERK TOWN OF LOWELL W8906 W. O'SIXTEEN RD REESEVILLE, WI 53579-9707

Subject: PES REAL ESTATE LLC ANNEXATION

The proposed annexation submitted to our office on March 07, 2025, has been reviewed and found to be in the public interest. In determining whether an annexation is in the public interest, s. 66.0217 (6), Wis. Stats. requires the Department to examine "[t]he shape of the proposed annexation and the homogeneity of the territory with the annexing village or city...." so as, to ensure the resulting boundaries are rational and compact. The statute also requires the Department to consider whether the annexing city or village can provide needed municipal services to the territory. The subject petition is for territory that is reasonably shaped and contiguous to the Village of Reeseville, which is able to provide needed municipal services.

The Department reminds clerks of annexing municipalities of the requirements of s. 66.0217 (9)(a), Wis. Stats., which states:

"The clerk of a city or village which has annexed shall file immediately with the secretary of administration a certified copy of the ordinance, certificate and plat, and shall send one copy to each company that provides any utility service in the area that is annexed. The clerk shall record the ordinance with the register of deeds and file a signed copy of the ordinance with the clerk of any affected school district..."

State and federal aids based on population and equalized value may be significantly affected through failure to file with the Department of Administration. Please file a copy of your annexing ordinance, including a statement certifying the population of the annexed territory. **Please include your MBR number 14746 with your ordinance.** Ordinance filing checklist available at <u>http://mds.wi.gov/</u>, click on "Help on How to Submit Municipal Records". Email scanned copy of required materials (color scan maps with color) to <u>mds@wi.gov</u> or mail to: Wisconsin Department of Administration, Municipal Boundary Review, PO Box 1645, Madison WI 53701-1645.

The petition file is available for viewing at: <u>http://mds.wi.gov/View/Petition?ID=2820</u> Please call me at (608) 264-6102, should you have any questions concerning this annexation review.

Sincerely,

Jand Le

Erich Schmidtke, Municipal Boundary Review

cc: petitioner