

#### **CERTIFICATE OF INCORPORATION**

# VILLAGE OF GREENVILLE OUTAGAMIE COUNTY, WISCONSIN

I, Joel T. Brennan, Secretary of Administration and Custodian of the Records relating to incorporations of villages and cities, **DO HEREBY CERTIFY THAT:** 

WHEREAS, The Clerk of Circuit Court in Outagamie County, Barb Bocik, did, on the 6th day of January, 2021 submit to the Secretary of Administration documents pertaining to the incorporation of a portion of the Town of Greenville as a village under the provisions of §66.0211 Wisconsin Statutes. Pursuant to the return of votes cast at the election held on November 3, 2020, and canvassed that same day, on the question of whether a portion of the Town of Greenville should be incorporated as a village, a majority of the votes were cast in favor of a village as follows:

FOR the village: 3952 AG

AGAINST the village: 1643

The territory for incorporation as the Village of Greenville has an estimated population of 9,617 persons.

NOW, THEREFORE, I, JOEL T. BRENNAN, Secretary of Administration, pursuant to Wisconsin Statutes 66.0211, do hereby declare that the area, as described in the attached legal description and map, and situated in the County of Outagamie, State of Wisconsin, is duly incorporated as a village and that from henceforth the said village shall be known as the:

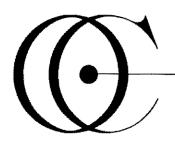
#### **VILLAGE OF GREENVILLE**

and be governed by the provisions of Chapter 66 of the Wisconsin Statutes and Laws amendatory thereof and supplementary thereto.

IN TESTIMONY WHEREOF, I have hereunto set my hand in the City of Madison, this 2 day of January, 2021.

Joel T. Brennan

**Secretary of Administration** 



## **OUTAGAMIE COUNTY**

320 S. WALNUT STREET, APPLETON, WISCONSIN 54911

#### **GOVERNMENT CENTER**

BARB BOCIK CLERK OF COURTS

#### **CLERK OF CIRCUIT COURTS**

PHONE (920) 832-5131

January 5, 2021

Secretary of Administration 101 E Wilson Street PO Box 1645 Madison, WI 53701 **RECEIVED** 

January 6, 2021

Municipal Boundary Review Wisconsin Dept. of Admin.

Sent via regular mail and via email to:

wimunicipalboundaryreview@wi.gov Erich.schmidtke@wisconsin.gov

In RE: In the Matter of the INCORPORATION OF A PORTION OF THE LANDS COMPRISING THE TOWN OF GREENVILLE, Outagamie County, Wisconsin, as a Village Pursuant to the Provisions in Ch. 66, Wisconsin Statutes

Outagamie County Case no: 18CV409

Dear Secretary Brennan:

Enclosed please find a copy of the Order Directing the Clerk of Courts to Certify Incorporation Referendum to the Secretary of Administration as well as the description of the legal boundaries, the associated population and a copy of the plat map. Pursuant to statute, please forward one copy to the Department of Transportation and one copy each to the Department of Administration and the Department of Revenue. Further, please issue and record the Certificate of Incorporation.

If anything further is needed, please let me know.

Sincerely,

Barb Bocik

Clerk of Circuit Court

**Enclosures** 

In the Matter of INCORPORATION OF A

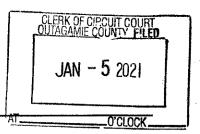
PORTION OF THE LANDS COMPRISING

Case no: 18 CV 409

THE TOWN OF GREENVILLE,

Outagamie County, Wisconsin, as a Village

Pursuant to the Provisions of Ch. 66, Wisconsin Statutes.



# CERTIFICATION THAT MAJORITY OF VOTES INCORPORATION REFERENDUM CAST IN FAVOR OF VILLAGE

I, Barb Bocik, Clerk of Court for Outagamie County, Wisconsin, by the powers vested in me pursuant to Wisconsin Statute § 66.0211(5), do hereby certify that the majority of the votes cast in an Incorporation Referendum were in favor of a Village. The population of the Village of Greenville is 9,617. Said Incorporation Referendum occurred on November 3, 2020, in the Town of Greenville pursuant to an Order filed on January 4, 2021, in Outagamie County Circuit Court under case number 18 CV 409.

In the Report for Shepherd of the Hills, 3,029 votes were cast in favor of a village and 1,321 votes were cast against a village.

In the Report for Town Hall, 923 votes were cast in favor of a village and 322 votes were cast against a village.

Attached hereto, is a certification of the Board of Canvassers and a Summary Statement of the Board of Canvassers pertinent to the subject referendum.

Dated: January 5, 2021

Barb Bocik, Clerk of Circuit Court

This document (\_\_\_\_\_pages) is a full and true copy of the original on file in the office of the Outagamie County Clerk of Circuit Court, State of Wisconsin\_\_\_\_

<u>1–5-৯৫३।</u> Date

te <u>Deputy/Clerk of Court</u>



### **Certification of the Board of Canvassers**

We, the undersigned, certify that we	are the members of the Board of Canvassers for
Tour of	? Greenville,
(insert municipality and county,	if county canvass insert county only)
We certify that the attached Tabular State Board of Canvassers, canvassed and prep original returns made to the	ement of Votes Cast and Summary Statement of the ared by us, are correct and true as compiled from the
(County, Municipal, School District)	_ Clerk.
We further determine and certify that the greatest (for primary only) number of vot	following persons received the greatest and the next to es for the respective office for which each was a
candidate on November 3, 2 (Insert date of primary or ele	
OFFICE Title of Office)  HIGHEST (Name of W	SECOND  HIGHEST CANDIDATE  (Name of Second Highest Candidate)  (For Primary Only)
November 3, 2020	BOARD OF CANVASSERS  (1) Com March 12  (2) When Routh Walk  (3) Melanu Call  (4) Dana Rome  (5)
(Date)	

This document is signed by:

For Municipal Elections

- The inspectors when there is only one polling place and one set of election results. s.7.53(1), Stats.
- The municipal board of canvassers when there are 2 or more reporting units. s.7.53(2)(a), Stats.

For State and County Elections

• The county board of canvassers. s.7.60(2), Stats.

EL-106 (Rev. 2016-10)

Certification - Board of Canvassers Report

## **Summary Statement of the Board of Canvassers**

(Name of Election)	Election MOV. 3 (Date of Election)	, 2020
4	(Date of Election)  - NCOV POV CATACY  (insert office)	vas
For A Village (candidate's name)		3,029
Against A VIIIC  (candidate's name)		1.32
OVEY (candidate's name)		309
Scattering (for county only)	received	
The total number of votes cast for of which	(insert office)	v <b>a</b> s
(candidate's name)	received	
(candidate's name)	received	-
(candidate's name)	received	
Scattering (for county only)	received	
The total number of votes cast for of which	(insert office)	as
(candidate's name)	received	
(candidate's name)	received	
(candidate's name)	received	
Scattering (for county only)	received	

EL-106 (Rev. 2016-10) Summary Statement - Board of Canvassers Report

## **Certification of the Board of Canvassers**

We, the undersigned, certify that we	are the members of the Board of Canvassers for
	veenuile.
	f county canvass insert county only)
We certify that the attached Tabular State Board of Canvassers, canvassed and preparent original returns made to the	ment of Votes Cast and Summary Statement of the ared by us, are correct and true as compiled from the
(County, Municipal, School District)	_ Clerk.
We further determine and certify that the greatest (for primary only) number of vote	following persons received the greatest and the next to es for the respective office for which each was a
candidate on November 3. (Insert date of primary or elec	<u>2020</u> .
itle of Office) (Name of Wi	CANDIDATE Inning Candidate)  A VILLAGE  (Name of Second Highest Candidate)  (For Primary Only)
	O BOARD OF CANVASSERS
	(1) Carrie 30tombl
	(2) Mistoria & Wolslogel
	(3) Hattina (3) Man
	(4)
November 3, 2020	(5)
(Date)	

This document is signed by:

For Municipal Elections

- The inspectors when there is only one polling place and one set of election results. s.7.53(1), Stats.
- The municipal board of canvassers when there are 2 or more reporting units. s.7.53(2)(a), Stats.

For State and County Elections

• The county board of canvassers. s.7.60(2), Stats.

EL-106 (Rev. 2016-10)

## **Summary Statement of the Board of Canvassers**

(Jenera)	_Election Nov. 3	, 2020
(Name of Election)	(Date of Election)	)
The total number of votes cast for of which		_was _ ,
of which	(insert office)	
For A Village,	received	923
Against A Village (candidate's name)	received	322
Over / (candidate's name)	received	84
Scattering (for county only)	received	
The total number of votes cast for		was
of which	(insert office)	
(candidate's name)	received	
(candidate's name)	_ received	
(candidate's name)	received	
Scattering (for county only)	received	
The total number of votes cast for		was
of which	(insert office)	***************************************
(candidate's name)	received	***
	received	
(candidate's name)	-	
(candidate's name)	received	
Scattering (for county only)	received	

EL-106 (Rev. 2016-10) Summary Statement - Board of Canvassers Report

FILED 01-04-2021 Clerk of Circuit Court Outagamie County 2018CV000409

DATE SIGNED: January 4, 2021

Electronically signed by John A. Des Jardins
Circuit Court Judge

STATE OF WISCONSIN

CIRCUIT COURT BRANCH VII

**OUTAGAMIE COUNTY** 


In the Matter of the INCOPORATION OF A PORTION OF LANDS COMPRISING THE TOWN OF GREENVILLE, Outagamie County, Wisconsin, as a Village Pursuant to the Provisions in Ch. 66, Wisconsin Statutes.

Case No.: 18-CV-409

# ORDER DIRECTING CLERK OF COURTS TO CERTIFY INCORPORATION REFERENDUM TO SECRETARY OF ADMINISTRATION

THE COURT HEREBY FINDS, upon the request filed with the Court by the Town of Greenville on December 23, 2020, and pursuant to Wis. Stats. §66.0211(5), that a majority of the votes in the incorporation referendum held on November 3, 2020 were cast in favor of a village.

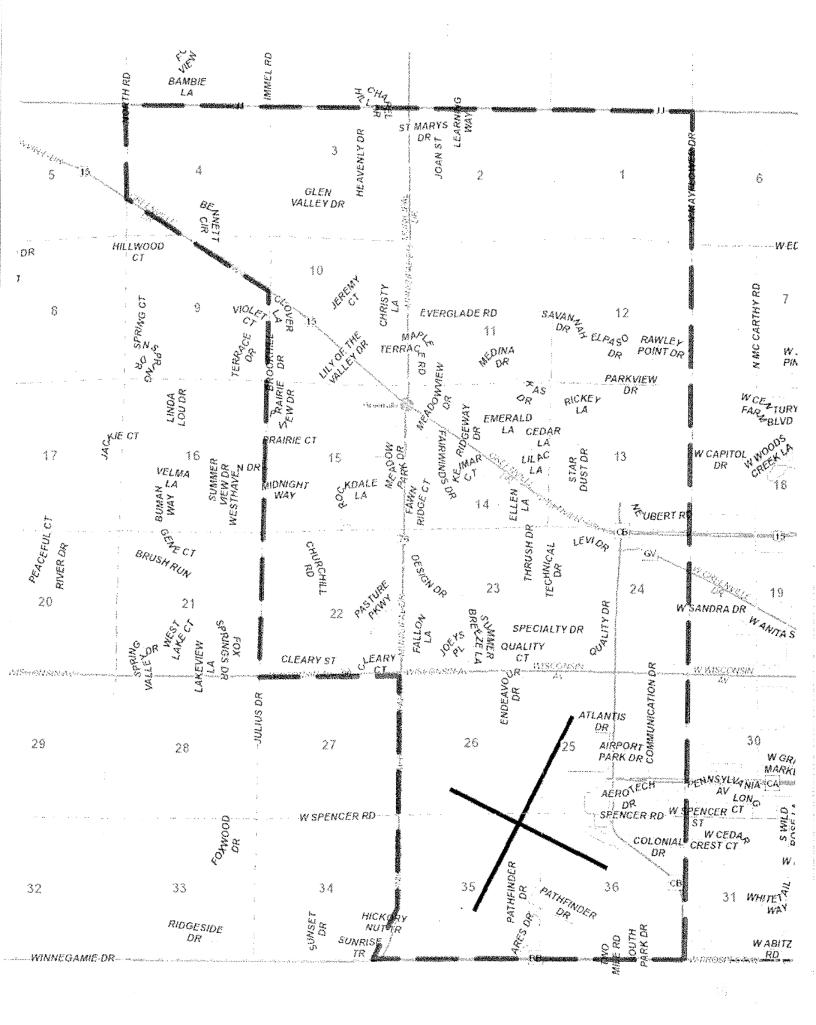
IT IS HEREBY ORDERED THAT the Clerk of the Outagamie County Circuit Court shall certify such referendum results to the secretary of administration and shall supply the secretary of administration with a copy of such description of the legal boundaries of the village and the associated population and a copy of such plat of the village as filed with the Court by the Town of Greenville on December 23, 2020, pursuant to Wis, Stat. § 66.0211(5).

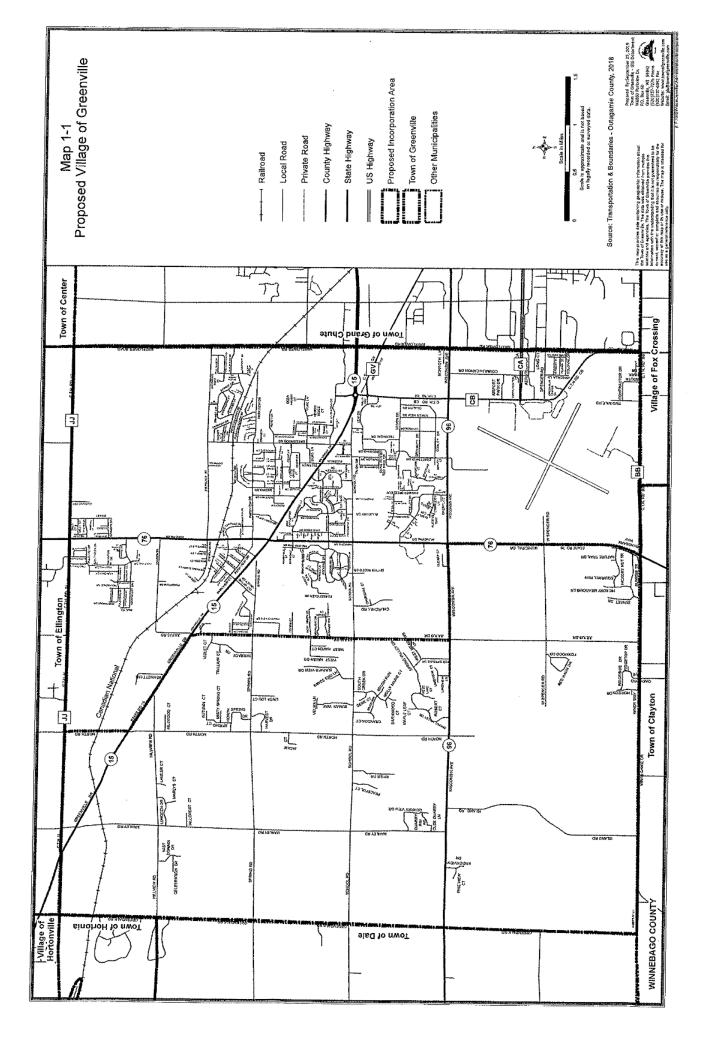


This document (\_\_\_\_pages) is a full and true copy of the original on file in the office of the Outagamie County Clerk of Circuit Court, State of Wisconsin.

1-5-3631 Date

Deputy/Clerk of Court





Jurisdiction	2010	2020	2025	2030	2035	2040
Village of Greenville	7,963	9,617	10,544	11,432	12,135	12,660
% Change from Prev. Period Town of Greenville	2 3/1/	20.8%	9.6% 3,106	8.4% 3,368	6.1% 3,575	4.3% 3,730
Outagamie County	182,921	191,635	200,630	208,730	213,500	215,290
% Change from Prev. Period	0.9%	4.8%	4.7%	4.0%	2.3%	0.8%
Wisconsin	5,783,278	6,005,080	6,203,850	6,375,910	6,476,270	6,491,635
% Change from Previous Period	0.5%	3.8%	3.3%	2.8%	1.6%	0.2%

ALTA SURVEYS
BOUNDARY SURVEYS
CERTIFIED SURVEY MAPS
CONDOMINIUM PLATS
CONSTRUCTION LAYOUT
FLOODPLAIN SURVEYS
LEGAL DESCRIPTIONS
SUBDIVISION DESIGN
TOPOGRAPHIC MAPPING





#### PROPOSED VILLAGE OF GREENVILLE CORPORATE LIMITS DESCRIPTION

All of Sections 1, 2, 3, 10, 11, 12, 13, 14, 15, 22, 23, 24, 25, 26, 35, 36 and parts of Sections 4, 9 and 34, all in Town 21 North, Range 16 East, formerly Town of Greenville, Outagamie County, Wisconsin described as follows:

Beginning at the Southeast corner of said Section 36; thence Northerly along the East lines of said Sections 36, 25, 24, 13, 12 and 1, being approximately along the centerline of Mayflower Drive, 6.0 miles, more or less, to the Northeast corner of said Section 1; thence Westerly along the North lines of said Sections 1, 2, 3 and 4, being approximately along the centerline of County Road "JJ", 4.0 miles, more or less, to the Northwest corner of said Section 4; thence Southerly along the West line of said Section 4, being approximately along the centerline of North Road, 3500 feet (0.7 mile), more or less, to the centerline of State Road "15"; thence Southeasterly along the centerline of State Road "15", 6370 feet (1.2 miles), more or less, to the intersection of said centerline and the West line of said Section 10; thence Southerly along the West lines of said Sections 10, 15 and 22, being the approximate centerline of Julius Road, 14210 feet (2.7 miles), more or less, to the Southwest corner of said Section 22; thence along the South line of said Section 22, being the approximate centerline of State Road "96", 1.0 mile to the Southeast corner of said Section 22; thence Southerly along the West lines of said Sections 26 and 35, being the approximate centerline of State Road "76", 8800 feet (1.7 miles), more or less, to a curve in the centerline of said State Road "76"; thence Southwesterly along the centerline of said State Road "76", 1940 feet (0.4 mile), more or less, to the South line of said Section 34; thence Easterly along the South lines of said Sections 34, 35 and 36, being the approximate centerline of County Road "BB", 11140 feet (2.1 miles), more or less, to the point of beginning.

Tax parcel numbers included in this description are on the succeeding sheets:

David H. Jacob, PLS

Jacob Land Surveying, LLC Fond du Lac, WI 54937

Project No. 201024 Date: 12/23/2020