ORD10399-Voided

# **RECEIVED**

02/10/2020

Municipal Boundary Review Wisconsin Dept. of Admin.

STATE OF WISCONSIN

CIRCUIT COURT

TREMPEALEAU COUNTY

TOWN OF LINCOLN,

Plaintiff,

V.

Case No. 15-CV-112

CITY OF WHITEHALL,

Defendant.

#### **ORDER**

On February 28, 2017, the Court entered an order dismissing all claims asserted in the above-captioned action. Plaintiff Town of Lincoln appealed from that order. On April 17, 2019, the Wisconsin Supreme Court issued a decision reversing the February 28, 2017 order and remanding the case to this Court. The record was remitted on May 21, 2019. For the reasons set forth in the Wisconsin Supreme Court's decision, the Court hereby ORDERS that the four annexation ordinances enacted by Defendant City of Whitehall on April 29, 2015, all of which annexed territory from Plaintiff Town of Lincoln, are hereby void and unenforceable.

THIS IS A FINAL ORDER FOR PURPOSES OF APPEAL.



## Office of the Secretary of State

C170


CITY OF WHITEHALL

TREMPEALEAU COUNTY

ANNEXATION ORDINANCE (phase 2)

FILED May 4, 2015

WHITEHALL ELECTRIC UTILITY WHITEHALL WATER DEPARTMENT WHITEHALL SEWER DEPARTMENT



TELEPHONE (715) 538-4353 FAX (715) 538-2301 whitehall@wppienergy.org

### CITY OF WHITEHALL

TREMPEALEAU COUNTY SEAT

18620 HOBSON STREET P.O. BOX 155 WHITEHALL, WI 54773 MAY - 4 2015


DOUGLAS LA FOLLETTE SECRETARY OF STATE

I, Ashley L. Slaby, City Clerk for the City of Whitehall, County of Trempealeau, State of Wisconsin, do hereby certify, that the attached ordinances and annexation maps are copies of the original ordinances and annexation maps that were approved by our Common Council on April 29, 2015. The annexed area has a total population of 20.

Ashley L. Slaby, City Clerk

#### ANNEXATION ORDINANCE

§66.0217(2), Wis. Stats,



THE COMMON COUNCIL OF THE CITY OF WHITEHALL DOES HEREBY ORDAIN AS FOLLOWS:

<u>Section One</u>: A Petition having been filed with the City Clerk seeking annexation of the following described territory to the City of Whitehall:

See attached Exhibit "A".

Exhibit "B" is a map of the property attached to the City under this Ordinance.

Pursuant to §66.0217(2), Wis. Stats., the said described real estate is hereby annexed to the City of Whitehall.

Section Two: Said real estate is hereby detached from the Town of Lincoln, Trempealeau County.

<u>Section Three</u>: The City Clerk is hereby instructed to file with the Secretary of State a certified copy of this Ordinance together with the attached plat and shall send one (1) copy each to each company that provides utility service in the area annexed. The Clerk shall also record the Ordinance with the Register of Deeds for Trempealeau County and shall file a signed copy with the Clerk of the Whitehall Area School District.

Section Four: This Ordinance shall become effective upon the date of its adoption as required by law and shall act to annex the described territory to the City.

<u>Section Five</u>: The City Planning Commission shall have the description of the annexed territory referred to it for its recommendation as to which zoning district it shall be placed in by the Common Council.

Section Six: The annexed territory shall be placed in Ward 5 of the City of Whitehall.

Section Seven: In accord with the Annexation Petition, the population of the territory annexed to the City under this Ordinance is four (4).

Section Eight: In accord with §66.0217(14)(a), Wis. Stats., the City shall, annually, for five (5) years following the year of annexation, pay to the Town of Lincoln an amount equal to the property taxes that the Town levied on the annexed property in the year in which the annexation is final.

Dated this 29 day of April 2015.

<u>~</u>			
1	\$5.4	STATE OF WISCONSIN RECEIVED & FILED	_
		MAY - 1	
		DOUGLAS LA FOLLETT, SECRETARY OF STATE	1
			]

CITY OF WHITEHALL

Bv:

Rodney Moen, Mayor

y: John Slak Ashley Slabyl Gity Clerk

# EXHIBIT A

## ANNEXATION MAP PHASE 2

- PARCEL 12— The Southeast Quarter of the Southeast Quarter, Section 16,
  Township 22 North, Range 8 West, Town of Lincoln, Trempealeau County,
  Wisconsin.
- PARCEL 13— The Northeast Quarter of the Southeast Quarter, Section 16, Township 22 North, Range 8 West, Town of Lincoln, Trempealeau County, Wisconsin.
- PARCEL 14-- The Northwest Quarter of the Southeast Quarter, Section 16,
  Township 22 North, Ronge 8 West, Town of Lincoln, Trempealeau County,
  Wisconsin.
- PARCEL 15— The Northeast Quarter of the Southwest Quarter, Section 16, Township 22 North, Range 8 West, Town of Lincoln, Trempealeau County, Wisconsin.
- PARCEL 16— The Southeast Quarter of the Northwest Quarter, Section 16, Township 22 North, Range 8 West, Town of Lincoln, Trempealeau County, Wisconsin.
- PARCEL 17— The Southwest Quarter of the Northwest Quarter, Section 16, Township 22 North, Range 8 West, Town of Lincoln, Trempealeau County, Wisconsin.

EXCEPTING therefrom the following described parcel;

That part of the Southwest Quarter of the Northwest Quarter of Section 16, Township 22 North, Range 8 West, Town of Lincoln, Trempealeau County, Wisconsin, described as follows:

Commencing at the southwest corner of the Northwest Quarter of said Section 16; thence N88\*49'38"E along the south line said Northwest Quarter 310.16 feet to the point of beginning; thence N00'41'42"E 260.14 feet; thence N88\*49'38"E 480.26 feet; thence S00'41'42"W 260.14 feet to the south line of said Northwest Quarter; thence S88\*49'38"W along said south line 480.26 feet to the point of beginning.

Said tract contains 2.87 acres more or less.

Said tract is subject to township road right-of-way easement on the south.

Said tract is subject to any other easements of record.

- PARCEL 18— The Southeast Quarter of the Northeast Quarter, Section 17,
  Township 22 North, Range 8 West, Town of Lincoln, Trempealeau County,
  Wisconsin, lying and being east of the centerline of Evenson Lane.
- PARCEL 19.— The Northeast Quarter of the Northeast Quarter, Section 17,
  Township 22 North, Range 8 West, Town of Lincoln, Trempealeau County,
  Wisconsin, lying and being east of the centerline of Evenson Lane..

STATE F WISCONSIN RECE VED & FILED

MAY 1

DOUGLAS LA FOLLETTE SECRET PRY OF STATE

I HEREBY CERTIFY THAT THIS SURVEY, PLAN, OR REPORT WAS PREPARED BY ME OR UNDER MY DIRECT SUPERVISION AND THAT I AM A DULY LICENSED LAND SURVEYOR UNDER THE LAWS OF THE STATE OF WISCONSIN.

PROJECT /: WHITEHALL RR COMPUTER FILE PHASE 2

CHAD

CHAD

NOLTE

2905

OLTE'S
SURVEYING
10488 COUNTY RD 139 SE
CHATFIELD, MN 55923
507-421-5427

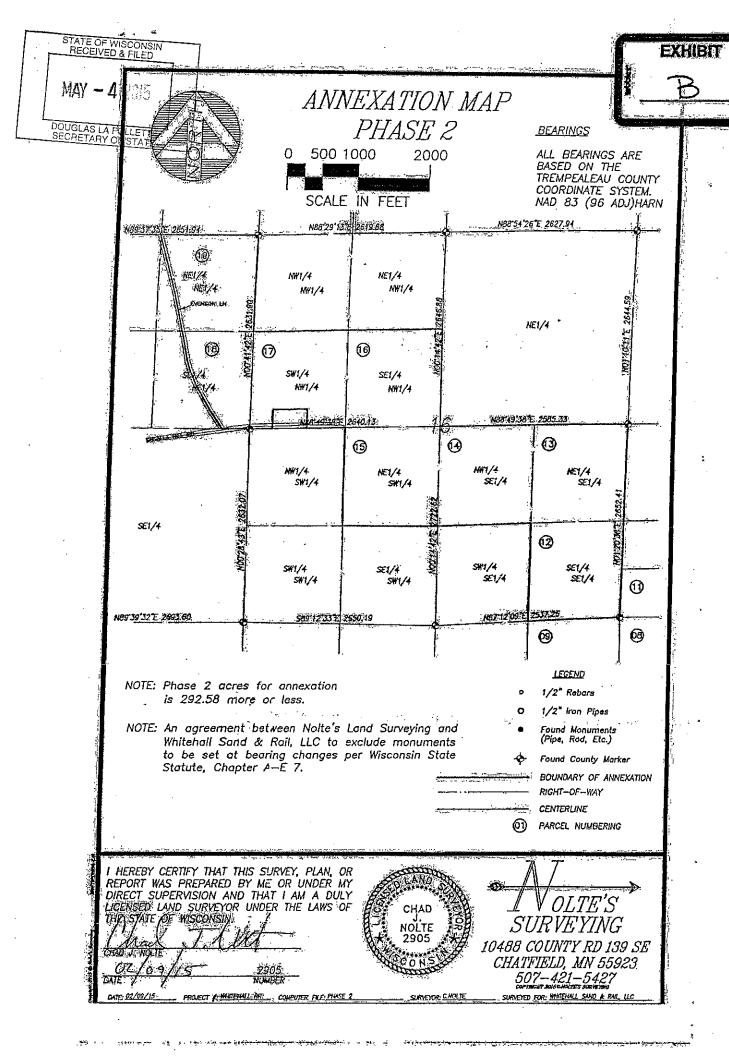
DATE 2905
NUMBER

CHAD J. NOLTE

DATE: 02/09/15

SURVEYOR CNOLTE

SURVEYED FOR MAINTENALL SAND & RAIL LLC





#### KOSTNER, KOSLO & BROVOLD LLC

ATTORNEYS AT LAW

# **RECEIVED**

December 27, 2019

Municipal Boundary Review Wisconsin Dept. of Admin.

December 20, 2019

Via U.S. Mail & UPS

Wisconsin Department of Administration P.O. Box 7864 Madison, Wisconsin, 53707

Wisconsin Department of Administration 101 E. Wilson Street, 10th Floor Madison, WI 53703

Re:

Town of Lincoln v. City of Whitehall - Annexation Invalidated

Our File No. 4490/008

#### Greetings,

Reference is made to the annexation ordinances ("Ordinances") of the City of Whitehall ("City") to annex land from the Town of Lincoln ("Town"). On November 13, 2019, the Circuit Court of Trempealeau County issued an order ("Order") invalidating and voiding the Ordinances. In accordance with *Wis. Stat.* § 66.0231, we are sending a certified copy of the Order to you. You may wish to note that we are also providing notice of the Order to other municipal agencies and utilities as specified under *Wis. Stat.* § 66.0227(5) and *Wis. Stat.* § 66.0217(9).

More specifically, enclosed are (i) a certified copy of the Order, invalidating and voiding the Ordinances, (ii) four (4) pages of legal descriptions describing the land annexed by the City through the Ordinances, and (iii) four (4) pages of maps showing the land annexed by the City through the Ordinances.

By the Order, the land annexed by the City through the Ordinances has been returned to the jurisdiction of the Town. Please take notice that you should update your records to show such property being within the boundaries of the Town.

ery truly yours,

TERRENCE J. MADDEN

esh

**Enclosures** 

cc: Eric Schmidtke (via electronic mail only)

Mr. Jack Speerstra

Attorney Peter Reinhardt

Filed 11-13-2019

Page 1 of 1

FILED 11-13-2019 Clerk of Circuit Court Trempealeau County 2015CV000112

DATE SIGNED: November 13, 2019

Electronically signed by Thomas W. Clark Circuit Court Judge

STATE OF WISCONSIN

CIRCUIT COURT

TREMPEALEAU COUNTY

TOWN OF LINCOLN,

Plaintiff,

٧.

Case No. 15-CV-112

CITY OF WHITEHALL,

Defendant.

#### **ORDER**

On February 28, 2017, the Court entered an order dismissing all claims asserted in the above-captioned action. Plaintiff Town of Lincoln appealed from that order. On April 17, 2019, the Wisconsin Supreme Court issued a decision reversing the February 28, 2017 order and remanding the case to this Court. The record was remitted on May 21, 2019. For the reasons set forth in the Wisconsin Supreme Court's decision, the Court hereby ORDERS that the four annexation ordinances enacted by Defendant City of Whitehall on April 29, 2015, all of which annexed territory from Plaintiff Town of Lincoln, were invalid and void.

\\wrprlacy\PMDocs\91688.0049\Order\_20191009 wpd

State of Wisconsin
County of Trempealeau
I hereby certify that this document
has been compared with the original now
on file in the official custody of this
Court, and it is a full, true and correct
copy of said original on file.

Michelle Weesenbergul

Michelle Weisenberger, Clerk of Court



- PARCEL 01— All that port of the Southeast Quarter of the Northeast Quarter of Section 22, Township 22 North, Range 8 West, Town of Lincoln, Trempealeau County, Wisconsin, Iying north of the northerly right—of—way line of the Fox Valley and Western Ltd. Railroad and west of the following described line:

  Commencing at the East Quarter Corner of said Section 22; thence N83'29'28"W 1275.78 feet to the northerly right—of—way line of the Fox Valley and Western Ltd. Railroad and the point of beginning of this line description; thence N25'37'58"E 1045.00 feet, more or less, to the center of the channel of the Trempealeau River; thence northerly along the center of the channel to the North line of the Southeast Quarter of the Northeast Quarter and the terminus of this line description.
- PARCEL C2- All that part of the Southwest Quarter of the Northeast Quarter of Section 22, Township 22 North, Range 8 West, Town of Lincoln, Trempealeau County, Wisconsin, lying north of the southerly right-of-way line of the Fox Valley and Western Ltd. Railroad,
- PARCEL 63— The Southeast Quarter of the Northwest Quarter, Section 22, Township 22 North, Range B West, Town of Lincoln, Trempealeou County, Wisconsin.

8 . 9

- PARCEL 04— The Southwest Quarter of the Northwest Quarter, Section 22, Township
  22 North, Range 8 West, Town of Lincoln, Trempedical County, Wisconsin.
- PARCEL 05— The South 15 rods of the West 22 rods of the Northeast Quarter of the Northeast Quarter of Section 22, Township 22 North, Range 8 West, Town of Lincoln, Trempealeau County, Wisconsin.
- PARCEL 06— All that part of the Northwest Quarter of the Northeast Quarter of Section 22, Township 22 North, Range 8 West, Town of Lincoln, Trempedicau County, Wisconsin, lying South and West of the waters edge of the Trempedicau River.
- PARCEL 07— The Northeast Quarter of the Northwest Quarter, Section 22, Township
  22 North, Range 8 West, Town of Lincoln, Trempedia County, Wisconsin.
- PARCEL 08- The Northwest Quarter of the Northwest Quarter, Section 22, Township 22 North, Range 8 West, Town of Lincoln, Trempealeau County, Wisconsin.
- PARCEL 09— The Northeast Quarter of the Northeast Quarter, Section 21,
  Township 22 North, Range 8 West, Town of Lincoln, Trempedieau County, Wiscunsin,
  lying and being north of the north right-of-way line of the Fox Valley & Western
  LTD. Rallroad.
- PARCEL 10— All that part of the Southwest Quarter of the Southeast Quarter of Section 15, Township 22 North, Range 8 West, Town of Lincoln, Trempealeau County, Wisconsin, lying South and West of the waters edge of the Trempealeau River.
- PARCEL 11— The Southwest Quarter of the Southwest Quarter of the Southwest Quarter, Section 15, Township 22 North, Range 8 West, Town of Lincoln, Trempedeau County, Wisconsin.

CHAD NOLTE	A VOLIHIS SURVEYING
0010	MIFIELD MN 55028
District	507-421-6427
	CHAD NOLTE 2905 1000





- PARCEL 12— The Southeast Quarter of the Southeast Quarter, Section 16, Township 22 North, Range 8 West, Town of Lincoln, Trempealeau County, Wisconsin.
- PARCEL 13— The Northeast Quarter of the Southeast Quarter, Section 16.
  Township 22 North, Range 8 West, Town of Lincoln, Trempealeou County,
  Wisconsin.
- PARCEL 14— The Northwest Quarter of the Southeast Quarter, Section 16,
  Township 22 North, Range 8 West, Town of Lincoln, Trempealeau County,
  Wisconsin.
- PARCEL 15— The Northeast Quarter of the Southwest Quarter, Section 16, Township 22 North, Range 8 West, Town of Lincoln, Trempealeau County, Wisconsin.
- PARCEL 16-- The Southeast Quarter of the Northwest Quarter, Section 16, Township 22 North, Range 8 West, Town of Lincoln, Trempealeau County, Wisconsin.
- PARCEL 17— The Southwest Quarter of the Northwest Quarter, Section 16,
  Township 22 North, Range 8 West, Town of Lincoln, Trempealeau County,
  Wisconsin.

EXCEPTING therefrom the following described parcel;

That part of the Southwest Quarter of the Northwest Quarter of Section 16, Township 22 North, Range 8 West, Town of Lincoln, Trempealeou County, Wisconsin, described as follows:

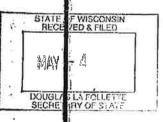
Commencing at the southwest corner of the Northwest Quarter of said Section 16; thence NB8'49'38"E along the south line said Northwest Quarter 310.16 feet to the point of beginning; thence N00'41'42"E 260.14 feet; thence NB8'49'38"E 480.26 feet; thence 500'41'42"W 260.14 feet to the south line of said Northwest Quarter; thence 588'49'38"W along said south line 480.26 feet to the point of beginning.

Said tract contains 2.87 acres more or less.

Said tract is subject to township road right-of-way easement on the south.

Said tract is subject to any other easements of record.

- PARCEL 18— The Southeast Quarter of the Northeast Quarter, Section 17, Township 22 North, Range 8 West, Town of Lincoln, Trempeoleou County, Wisconsin, lying and being east of the centerline of Evenson Lane.
- PARCEL 19— The Northeast Quarter of the Northeast Quarter, Section 17,
  Township 22 North, Range 8 West, Town of Lincoln, Trempealeau County,
  Wisconsin, Wing and being east of the centerline of Evenson Lane.



I HEREBY CERTIFY THAT THIS SURVEY, PLAN, OR REPORT WAS PREPARED BY ME OR UNDER MY DIRECT SUPERVISION AND THAT I AM A DULY LICENSED LAND SURVEYOR UNDER THE LAWS OF THE STATE OF WISCONSIN.

NO THAT I AM A DULY
NO THAT I AM A DULY
NOR UNDER THE LAWS OF
NOLTE
2905

OLTE'S
SURVEYING
10488 COUNTY RD 139 SE
CHATFIELD, MN 55923

507-421-5427 correct this content statistic

CHAD J. NOLTE


DATE

PROJECT J. METTHAL RR COMPLIES FUEL PLUST 2 ...

SURFETOR- CHOLIE

SURNEYED FOR MINTHALL SUND & RUE, LLC

### ANNEXATION MAP PHASE 3



PARCEL 26— The Northwest Quarter of the Northeast
Quarter, Section 8, Township 22 North, Range 8 West, Town of
Lincoln, Trempeoleau County, Wisconsin.

EXCEPTING therefrom the following described parcel;

That part of the Northwest Quarter of the Northeast Quarter of Section 8, Township 22 North, Range 8 West, Town of Lincoln, Trempealeau County, Wisconsin, described as follows:

Commencing at the northwest comer of said Northeast Quarter; thence N89'33'47"E along the north line of said Northeast Quarter 640.37 feet to the point of beginning; thence S13'25'19"E 1051.11 feet; thence N73'09'49"E 430.68 feet to the east line of the Northwest Quarter of said Northeast Quarter; thence N01'.01'24"E along said east line 902.93 feet to the northeast corner of said Northwest Quarter of the Northeast Quarter; thence S89'33'47"W along the north line of said Northeast Quarter 672.36 feet to the point of beginning.

- PARCEL 27— The Northeast Quarter of the Northwest Quarter, Section 8, Township 22 North, Range 8 West, Town of Lincoln, Trempedeau County, Wisconsin.
- PARCEL 28- The Southeast Quarter of the Northwest Quarter, Section 8, Township 22 North, Range 8 West, Town of Lincoln, Trempealeou County, Wisconsin.
- PARCEL 37— The Northeast Quarter of the Southwest Quarter, Section 8, Township 22 North, Range 8 West, Town of Lincoln, Trempealeau County, Wisconsin.

I HEREBY CERTIFY THAT THIS SURVEY, PLAN, OR REPORT WAS PREPARED BY ME OR UNDER MY DIRECT SUPERVISION AND THAT I AM A DULY LICENSED LAND SURVEYOR UNDER THE LAWS OF THE STATE OF WISCONSIN.

CHAO S. MOCHE 2905

CHAD NOLTE 2905 NOLTE'S
SURVEYING
10488 COUNTY RD 189 SE
CHATFIELD, MN 55923
507-421-5427

... SUMEOUR EHOLD

SUMMORD, FOR MENTANU, SWO & BUL LLC

E 91/99/15 MODECT /: METERAL PR COMPUTER THE PROSE 3

الولغ مستحر بيناته رفيش ويديد بدرياناته فلنراحى عم



FILED

STATE

STATE OF W

DOUGLAS LA P SECRETARY (

# ANNEXATION MAP PHASE 4

PARCEL 29— The Southwest Quarter of the Northwest Quarter, Section B, Township 22 North, Range B West, Town of Lincoln, Trempedeau County, Wisconsin.

PARCEL 30— The Southeast Quarter of the Northeast Quarter, Section 7, Township 22 North, Range 8 West, Town of Lincoln, Trempealeau County, Wisconsin.

EXCEPTING therefrom the following described parcel;

A purcel of land in the SE K of NE X Section 7, Township 22 North, Range 8 West, lying west of the centerline of Cierok Road and north of the following described line:

Beginning at a found P.K. Nail monument which is N31'08'30'W 454.58 feet from the southeast corner of the Northeast Quarter of said Section 7; thence N69'44'24'W 292.19 feet to a found from Pipe monument; thence N22'44'57'W 83.46 feet to a found from Pipe monument; thence N84'05'25'W 111.68 feet to a found from Pipe monument; thence N22'48'49'W 70.25 feet to a found from Pipe monument; thence N49'39'54'W 1054.36 feet to the north fine of the South Hulf of the Northeast Quarter of said Section 7 and there terminating.

PARCEL 31— The Southwest Quarter of the Northeast Quarter, Section 7, Township 22 North, Range B West, Town of Lincoln, Trempedical County, Wisconsin.

EXCEPTING therefrom the following described parcel;

A parcel of land in the SW X of NE X Section 7, Township 22 North, Range 8 West, lying northeast of the following described line:

Beginning at a found P.K. Noil monument which is NJ1'08'30"W 454.58 feet from the southeast corner of the Northeast Quarter of said Section 7; thence N69'44'24"W 292.19 feet to a found fron Pipe monument; thence N22'44'57"W 83.46 feet to a found fron Pipe monument; thence N84'05'25"W 111.68 feet to a found fron Pipe monument; thence N22'48'49"W 70.25 feet to a found fron Pipe monument; thence N49'39'54"W 1054.36 feet to the north line of the South Half of the Northeast Quarter of said Section 7 and there terminating.

PARCEL 32— The Northeast Quarter of the Southeast Quarter, Section 7, Township 22 North, Range 8 West, Town of Lincoln, Trempealeau County, Wisconsin.

PARCEL 33— The Southeast Quarter of the Southeast Quarter, Section 7, Township 22 North, Range B West, Town of Lincoln, Trempealeau County, Wisconsin.

EXCEPTING therefrom the following described parcel;

A parcel of land in the SE ¼ of SE ¼ Section 7, Township 22 North, Range 8 West, described as follows:

Commencing where the centerline of the private drive intersects with the East boundary line of said forty; thence due West 190 feet; thence due North 228 feet; thence due East 190 feet to the East boundary line of said forty; thence due South 228 feet to the place of beginning.

PARCEL 34- The Southwest Quarter of the Southeast Quarter, Section 7, Township 22 North, Range 8 West, Town of Lincoln, Trempealeau County, Wisconsin.

PARCEL 35— The Northwest Quarter of the Northeast Quarter, Section 18, Township 22 North, Range 8 West, Town of Lincoln, Trempedieau County, Wisconsin.

PARCEL 36— The Northwest Quarter of the Southwest Quarter, Section 8, Township 22 North, Range 8 West, Town of Lincoln, Trempediate County, Wisconsin.

I HEREBY CERTIFY THAT THIS SURVEY, PLAN, OR REPORT WAS PREPARED BY ME OR UNDER MY DIRECT SUPERVISION AND THAT I AM A DULY LICENSED LAND SURVEYOR UNDER THE LAWS OF THE STATE OF WISCONSIN.

CHAD NOLTE 2905

NOLTE'S
SURVEYING
10488 COUNTY RD 139 SE
CHATFIELD, MN 55923
507-421-5427

DATE 92/08/15 PROJECT I METERAL RR COMPUTER RED PRISE A

SURVEYOR, CHOLIE

SWOOD FOR MITTIFUL SWO & MI. ILC

STATE OF WISCONSIN RECEIVED & FILED EXHIBIT ANNEXATION MAP PHASE 1 DOUGI S LA FOLLETTE ARY OF STAYE **BEARINGS** ALL BEARINGS ARE BASED ON THE TREMPEALEAU COUNTY COORDINATE SYSTEM. NAD 83 (96 ADJ)HARN 500 1000 2000 SCALE IN FEET 12 SE1/4 SE1/4 SW1/4 0 HOT-12 09 E 2537125 6 0 0 0 NE1/4 NE1/4 HW1/4 HEI/4 NW1/4 NET/4 ME1/4 0 ❷ 0 SW1/4 **£1/4** SE1/4 HH1/4 NEI/4 H693422 E 2590.51 NOTE: Phase 1 acres for annexation 1/2" Rebars is 277.15 more or less. 1/2" Iron Pipes NOTE: An agreement between Nolte's Land Surveying and Found Monuments (Pipe, Rad, Etc.) Whitehall Sand & Rail, LLC to exclude monuments to be set at bearing changes per Wisconsin State Statute, Chapter A-E 7. Found County Marker BOUNDARY OF ANNEXATION RIGHT-OF-WAY CENTERLINE 0 PARCEL NUMBERING I HEREBY CERTIFY THAT THIS SURVEY, PLAN, OR REPORT WAS PREPARED BY ME OR UNDER MY DIRECT SUPERVISION AND THAT I AM A DULY LICENSED LAND SURVEYOR UNDER THE LAWS OF SURVEYING 10488 COUNTY RD 139 SE CHATFIELD, MN 55923

507-421-5427 CONTROL BUT STATES STATES PROCESS FOR MISSELL SHIP & BAN.

STATE OF WISCO RECEIVED & FI	ONSIN LED	and the state of the state of		AND MEDIAL STREET	•	EXHIBIT
MAY - 4		AN 0 500 SCAL	NEXATION PHASE 1000 200 E IN FEET	2	BEARINGS  ALL BEARINGS  BASED ON THE TREMPEALEAU COORDINATE NAD 83 (96	HE COUNTY SYSTEM
uų	1075 10 255 105 11 10 10 10 10 10 10 10 10 10 10 10 10 10 1	NW1/4 MW1/4	NE1/4 NW1/4 16 SE1/4 NW1/4		NE1/4 *	NOVOTAT 254.59
	SEI/4	MV1/4 SW1/4 SW1/4 SW1/4 SW1/4	22:10.13: (15) HE1/4 SH1/4 SE1/4 SH1/4	₩ ₩ ₩ ₩ ₩ ₩ ₩ ₩ ₩ ₩ ₩ ₩ ₩ ₩ ₩ ₩ ₩ ₩ ₩	MEI/A SEI/A 120 SEI/A SEI/A	WOKZOWE 2 2652.41
No	is 292.58 of the control of the cont	cres for annexation more or less. ment between Nolte's and & Roil, LLC to at bearing changes mapter A—E 7.	Land Surveying exclude monume	ents '	1/2" Robars 1/2" Robars 1/2" Iron Pipes Found Monument (Pipe, Rod, Etc.) Found County M. BOUNDARY OF AI RIGHT-OF-WAY CENTERLINE	arker
REPOI DIRECT LIGENI THE S GROWN	RT WAS PREPARED T SUPERVISION A SED LAND SURVEY TATE OF WISCONSI THE SUPERVISION A T	THIS SURVEY, PLAN, D BY ME OR UNDER AND THAT I AM A DU OR UNDER THE LAWS 2505.	MY ILY OF CHAD NOLTE 2905	10488 CHAN 5		S G 139 SE 5923

This is the first of the second of the secon

EXHIBIT STATE OF WISCONSIN RECEIVED & FILED ANNEXATION MAP PHASE 3 DOUGLAS LA FOLLE SECHETARY OF SE BEARINGS 500 1000 2000 ALL BEARINGS ARE BASED ON THE TREMPEALEAU COUNTY COORDINATE SYSTEM. NAD 83 (96 ADJ)HARN SCALE IN FEET 989'57'52'E 2625.46 N89'33'47'E 2625.46 0 0 NET/4 MW1/4 NET/4 HE1/4 HU1/4 NW1/4. H#1/4 29 23 3 29 SW1/4 SW1/4 SE1/4 SE1/4 NE1/4 NE1/4 MY1/4 NW1/4 109'07 30'E 2621.00 N69'24'21'E 2638'89 N89 24'21'E 2845.04 2 2 23 (6) 1 NW1/4 SE1/4 HE1/4 SW1/4 NE1/4 MY1/4 SE1/4 SH1/4 0 SW1/4 SE1/4 SE1/4 SW1/4 SW1/4 SW1/4 SE1/4 SW1/4 SE1/4 SW1/4 M88 29 137 2619.80 N89'87'358 7651.04 X09:42'46'E 2623.25 LEGEND NOTE: Phase 1 acres for annexation 1/2" Rebars is 277.15 more or less. 1/2" Iron Pipes Found Monuments (Pipe, Rod, Etc.) NOTE: An agreement between Nolte's Land Surveying and Whitehall Sand & Rail, LLC to exclude monuments to be set at bearing changes per Wisconsin State Found County Marker Statute, Chapter A-E 7s. BOUNDARY OF ANNEXATION RIGHT-OF-WAY CENTERLINE 0 PARCEL NUMBERING

I HEREBY CERTIFY THAT THIS SURVEY, PLAN, OR REPORT WAS PREPARED BY ME OR UNDER MY DIRECT SUPERVISION AND THAT I AM A DULY LICENSED LAND SURVEYOR UNDER THE LAWS OF THE STATE OF WISCONSIN. CONSUMER FILE BYESE 3

PROJECT 1: HHITEINUL PR

*SURVEYING* 10488 COUNTY RD 139 SE CHATFIELD, MN 55923 507-421-5427

SURFERED FOR MERRIAL-SUID & RAS. 115

