Village of Fox Crossing Municipal Complex 2000 Municipal Drive Neenah, WI 54956



Darla M. Fink Village Clerk (920) 720-7103 Fax (920) 720-7112 Email: <u>dfink@foxcrossingwi.gov</u>

# ORD11516

### CERTIFICATE OF VILLAGE CLERK

STATE OF WISCONSIN ) COUNTY OF WINNEBAGO ) RECEIVED 12/19/2022 Municipal Boundary Review Wisconsin Dept. of Administration

I, Darla M. Fink, hereby certify that I am the duly appointed, qualified and acting VILLAGE CLERK of the VILLAGE OF FOX CROSSING, Winnebago County, State of Wisconsin, and as such have charge of the official records of the Village. I further certify that the attached is a true and correct copy of Ordinance No. **221010-1** entitled:

<u>Ordinance to Accomplish Boundary Line Change Referenced in Intergovernmental</u> <u>Agreement between the City of Menasha and the Village of Fox Crossing</u>

The population of said area is zero (0).

IN WITNESS WHEREOF, I have hereunto set my hand and the seal of the Village of Fox Crossing, this 12<sup>th</sup> day of October, 2022.



Darla M. Fink Village Clerk

### ORD #221010-1:ORD First Reading, Second Reading, Adoption ORDINANCE TO ACCOMPLISH BOUNDARY LINE CHANGE REFERENCED IN INTERGOVERNMENTAL AGREEMENT BETWEEN THE CITY OF MENASHA AND THE VILLAGE OF FOX CROSSING

WHEREAS, the Village of Fox Crossing and the City of Menasha are parties to an intergovernmental agreement entered into pursuant to Wis. Stat. § 66.0301 (hereinafter, the "Agreement"); and

WHEREAS, under the terms of the Agreement, following the Agreement's effective date, the Village is to attach certain territory previously located in the City; and

WHEREAS, under the terms of the Agreement, the attachment is to occur through the adoption of an ordinance by the Village under Wis. Stat. § 66.0301(6)(e); and

WHEREAS, this Ordinance is intended to serve as that ordinance.

NOW, THEREFORE, the Village Board of the Village of Fox Crossing, Winnebago County, Wisconsin, pursuant to the terms and conditions of the Agreement, together with the powers conferred pursuant to Wis. Stat. § 66.0301(6), does hereby ordain as follows:

SECTION 1. The lands set forth in <u>Exhibit A</u>, <u>Exhibit B</u>, and <u>Exhibit G</u> are hereby attached to the Village effective immediately.

SECTION 2. The Village Clerk is directed to file the documents required by Wis. Stat. § 66.0301(6)(e) and to take all other necessary action to implement this Ordinance.

SECTION 3. This Ordinance shall take effect immediately upon its adoption.

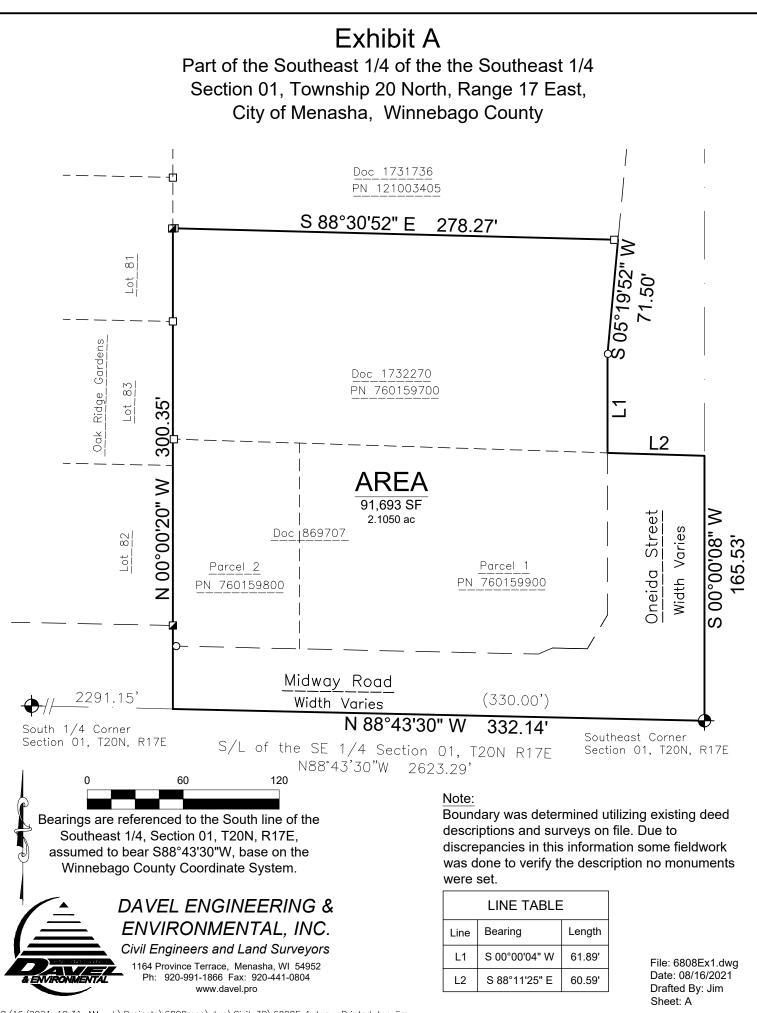
SECTION 4. The associated population of land referenced in <u>Exhibit A</u>, <u>Exhibit B</u>, and <u>Exhibit G</u> is zero (0).

Date Introduced:October 10, 2022Date Adopted:October 10, 2022

Requested by: Dale A. Youngquist, Village President Submitted by: Dale A. Youngquist, Village President

Dale A. Youngquist, Village President

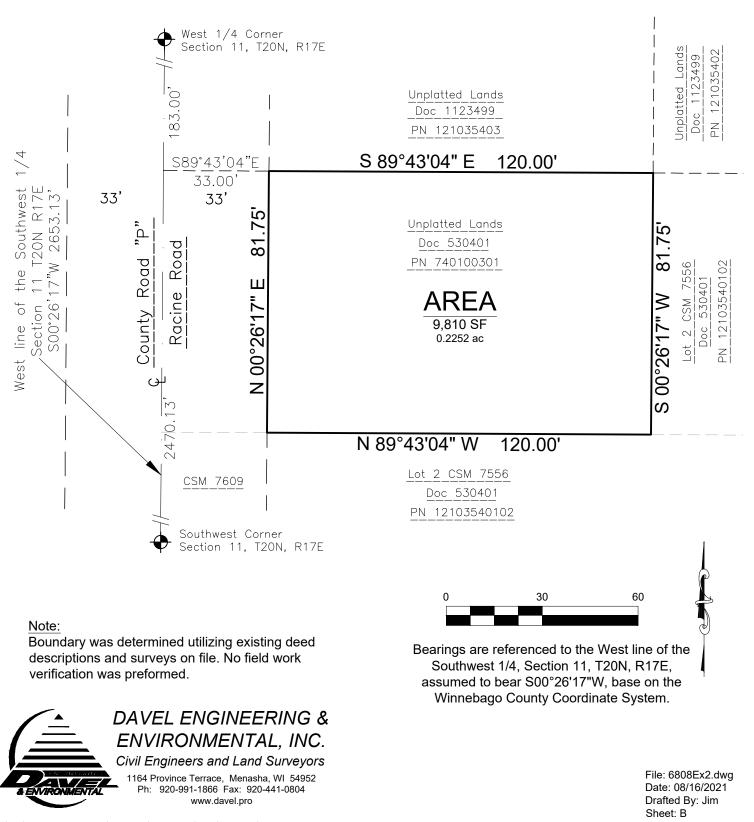
Attest: Darla M. Fink, Village Clerk



3/16/2021 10:31 AM J:\Projects\6808men\dwg\Civil 3D\6808Ex1.dwg Printed by: jim

# Exhibit B

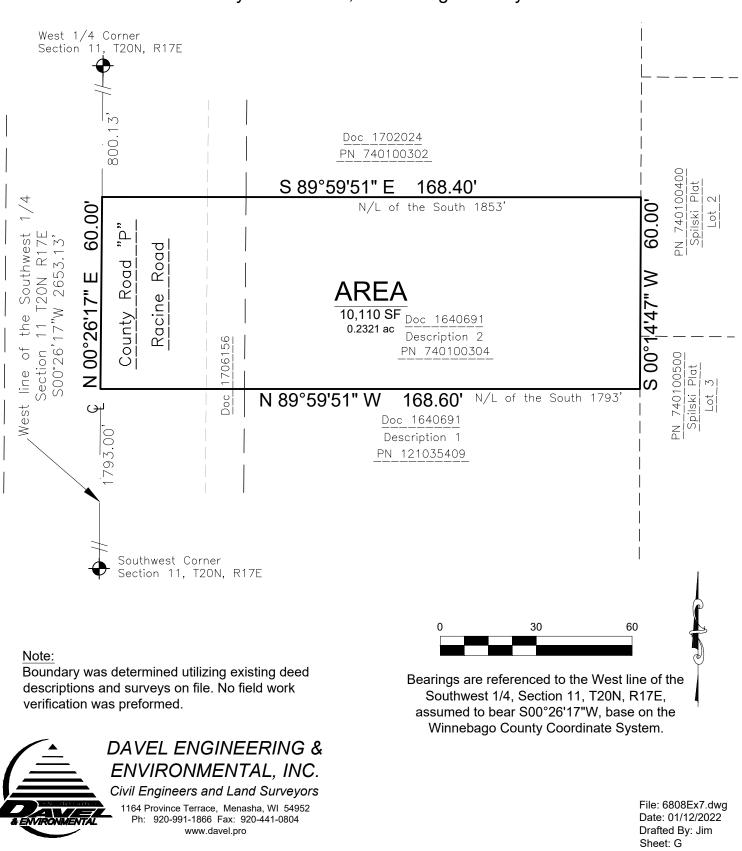
Part of the Northwest 1/4 of the Southwest 1/4 Section 11, Township 20 North, Range 17 East, City of Menasha, Winnebago County



8/16/2021 6:41 AM J:\Projects\6808men\dwg\Civil 3D\6808Ex2.dwg Printed by: jim

# Exhibit G

Part of the Northwest 1/4 of the the Southwest 1/4 Section 11, Township 20 North, Range 17 East, City of Menasha, Winnebago County



/12/2022 3:34 PM J:\Projects\6808men\dwg\Civil 3D\6808Ex7.dwg Printed by: jim

## Lands Transferred to Village of Fox Crossing

#### Description A:

Part of the Southeast 1/4 of the Southeast 1/4, Section 01, Township 20 North, Range 17 East, City of Menasha, Winnebago County, containing 91,693 Square Feet (2.1050 Acres) of land described as follows:

Beginning at the Southeast corner of Section 01; thence, along the South line of the Southeast 1/4 of said Section 01, N88°43'30"W, 332.14 feet; thence, along the East line of Oak Ridge Estates and the extension thereof, N00°00'20"W, 300.35 feet to the South line of lands described in Doc 1731736; thence, along said South line, S88°30'52"E, 278.27 feet, to the West right of way line of USH 10/S. Oneida Street; thence, along said West right of way line, S05°19'52"W, 71.50 feet; thence, along, continuing along said West right of way line, S00°00'04"W, 61.89 feet to the North line, per found monuments, of lands described in Doc 869707; thence, S88°11'25"E, 60.59 feet to the East line of said Southeast 1/4; thence, along said East line, S00°00'08"W, 165.53 feet to the point of beginning.

Parcel Numbers 760159700; 760159800; 760159900 & Right of way

#### **Description B:**

Part of the Northwest 1/4 of the Southwest 1/4, Section 11, Township 20 North, Range 17 East, City of Menasha, Winnebago County, containing 9,180 Square Feet (0.2252 Acres) of land described as follows:

Commencing at the West 1/4 corner of Section 11; thence, along the West line of the Southwest 1/4 of said Section 11, S00°26'17"W, 183.00 feet; thence, parallel with the North line of said Southwest 1/4, S89°43'04"E, 33.00 feet to East right of way line of CTR "P"/Racine Road, said point being the point of beginning; thence, along the South line of Lands described in Doc 1123499 said line also being parallel with said North line of Southwest 1/4, S89°43'04"E, 120.00 feet to the Northwest corner of Lot 2 of Certified Survey Map 7556; thence, along the West line of said Lot 2, S00°26'17"W, 81.75 feet; thence, along a North line of said Lot 2, said line being 264.75 feet South and parallel with said North line of the Southwest 1/4, N89°43'04"W, 120.00 feet to the said East right of way line of CTR "P"/Racine Road; thence, along said East right of way line, N00°26'17"E, 81.75 feet to the point of beginning.

Parcel Number 740100301

Description G:

Part of the Northwest 1/4 of the Southwest 1/4, Section 11, Township 20 North, Range 17 East, City of Menasha, Winnebago County, containing 10,110 Square Feet (0.2321 Acres) of land described as follows:

Commencing at the West 1/4 corner of Section 11, thence, along the West line of the Southwest 1/4 of said Section 11, S00°26'17"W, 800.13 feet to the North line of the South 1853 feet the Southwest 1/4 said point being the point of beginning; thence along said North line, S89°59'51"E, 168.40 feet to the West line of Spilski Plat; thence, along said West line, S00°14'47"W, 60.00 feet to the North line of the South 1793 feet; thence, along said North line, N89°59'51"W, 168.80 feet to said West line of the Southwest 1/4; thence, along said West line, N00°26'17"E, 60 feet to the point of beginning.

Parcel Number 740100304 & right of way

### Lands Transferred to City of Menasha

#### **Description C:**

Part of the Southeast 1/4 of the Southeast 1/4, Section 10, Township 20 North, Range 17 East, Village of Fox Crossing, Winnebago County, containing 35,936 Square Feet (0.8250 Acres) of land described as follows:

Commencing at the Southeast corner of Section 10; thence, along the South line of the Southeast 1/4 of said Section 10, N88°50'49"W, 273.00 feet, to the Southeast Corner of Lot 1 CSM 2522 said point being the point of beginning; thence, continuing along said South line, N88°50'49"W, 162.59 feet to the center line of Racine Road as originally platted; thence, along said center line, 208.80 feet along the arc of a curve to the right with a radius of 763.94 feet and a chord of 200.23 feet which bears N10°07'16"E to the extension of North line of lands described in V991 P 117; thence, along said extension of the North line, N88°50'49"W, 34.35 feet to the Westerly right of way line of Racine Road as originally platted; thence, along said Westerly right of way line, 161.86 feet along the arc of a curve to the right with a radius of 796.94 feet and a chord of 161.58 feet which bears N22°46'06"E to the intersection of said Westerly right of way line and the extension of the North line of Lot 2, Certified Survey Map 2522; thence, along said extension, S88°50'51"E, 75.26 feet to the East line of said Lot 2; thence, along said East line of Lot 2, 210.90 feet along the arc of a curve to the left with a radius of 730.94 feet and a chord of 210.17 feet which bears S23°02'29"W, to the North line of said Lot 1 Certified Survey Map 2522; thence, along said North line, S88°50'51"E, 107.34 feet to the East line of said Lot 1, S00°25'54"W, 153.00 feet to the point of beginning.

Parcel Numbers 121032500; 12132503 & right of way

#### Description E:

Part of the Northwest 1/4 of the Northwest 1/4, Section 12, and part of the Northeast 1/4 of the Northeast 1/4, Section 11, all located in Township 20 North, Range 17 East,

Village of Fox Crossing, Winnebago County, containing 94,366 Square Feet (2.1663 Acres) of land described as follows:

Commencing at the Northwest corner of Section 12; thence, along the West line of the Northwest 1/4 of said Section 12, S00°43'02"W, 421.39 feet to the point of beginning; thence, continuing along said West line, S00°43'02"W, 74.34 feet; thence S89°36'35"E. 405.87 feet to the West line of Lot 1 of Certified Survey Map 6988; thence, along said West line, S00°43'02"W, 136.50 feet, to the North line of lands annexed, to the City of Menasha, by Doc 992626; thence, along said North line, N89°36'35"W, 330.59 feet, to the East right of way line of STH 47/Appleton Road; thence, along said East line, S00°11'28"E, 28.63 feet; thence, continuing along said East line, 166.33 feet along the arc of a curve to the right with a radius of 1975.08 feet and a chord of 166.28 feet which bears S02°13'21"W, to the South west corner of Lot 1 Certified Survey Map 1735; thence N88°57'35"W 71.36 feet to a point on said West line of the Northwest 1/4; thence, along said West line, S00°43'02"W, 67.44 feet; thence N89°24'41"W, 60.10 feet to the Southeast corner of Lot1 Certified Survey Map 7193; thence, along the East line of said Lot 1, 231.82 feet along the arc of a curve to the left with a radius of 1850.08 feet and a chord of 231.67 feet which bears N03°23'59"E; thence continuing along said East line, N00°11'28"W, 241.00 feet to the Northeast Corner of said Lot 1; thence. S89°20'02"E, 53.07 feet to the point of beginning.

Parcel Number 121038001 & right of way

Village of Fox Crossing Municipal Complex 2000 Municipal Drive Neenah, WI 54956



Darla M. Fink Village Clerk (920) 720-7103 Fax (920) 720-7112 Email: <u>dfink@foxcrossingwi.gov</u>

# ORD11516

## CERTIFICATE OF VILLAGE CLERK

RECEIVED 07/05/2022 Municipal Boundary Review WI Dept. of Administration

STATE OF WISCONSIN ) ) COUNTY OF WINNEBAGO )

I, Darla M. Fink, hereby certify that I am the duly appointed, qualified and acting VILLAGE CLERK of the VILLAGE OF FOX CROSSING, Winnebago County, State of Wisconsin, and as such have charge of the official records of the Village. I further certify that the attached is a true and correct copy of Ordinance No. **220214-1** entitled:

<u>Ordinance to Accomplish Boundary Line Change Referenced in Intergovernmental</u> <u>Agreement between the City of Menasha and the Village of Fox Crossing</u>

The population of said area is zero (0).

IN WITNESS WHEREOF, I have hereunto set my hand and the seal of the Village of Fox Crossing, this 17<sup>th</sup> day of February, 2022.



Darla M. Fink Village Clerk

#### ORD #220214-1:ORD First Reading, Second Reading, Adoption ORDINANCE TO ACCOMPLISH BOUNDARY LINE CHANGE REFERENCED IN INTERGOVERNMENTAL AGREEMENT BETWEEN THE CITY OF MENASHA AND THE VILLAGE OF FOX CROSSING

WHEREAS, the Village of Fox Crossing and the City of Menasha are parties to an intergovernmental agreement entered into pursuant to Wis. Stat. § 66.0301 (hereinafter, the "Agreement"); and

WHEREAS, under the terms of the Agreement, following the Agreement's effective date, the Village is to attach certain territory previously located in the City; and

WHEREAS, under the terms of the Agreement, the attachment is to occur through the adoption of an ordinance by the Village under Wis. Stat. § 66.0301(6)(e); and

WHEREAS, this Ordinance is intended to serve as that ordinance.

NOW, THEREFORE, the Village Board of the Village of Fox Crossing, Winnebago County, Wisconsin, pursuant to the terms and conditions of the Agreement, together with the powers conferred pursuant to Wis. Stat. § 66.0301(6), does hereby ordain as follows:

SECTION 1. The lands set forth in <u>Exhibit A</u>, <u>Exhibit B</u>, and <u>Exhibit G</u> are hereby attached to the Village effective immediately.

SECTION 2. The Village Clerk is directed to file the documents required by Wis. Stat. § 66.0301(6)(e) and to take all other necessary action to implement this Ordinance.

SECTION 3. This Ordinance shall take effect immediately upon its adoption.

SECTION 4. The associated population of land referenced in <u>Exhibit A</u>, <u>Exhibit B</u>, and <u>Exhibit B</u> is zero (0).

Date Introduced: February 14, 2022 Date Adopted: February 14, 2022

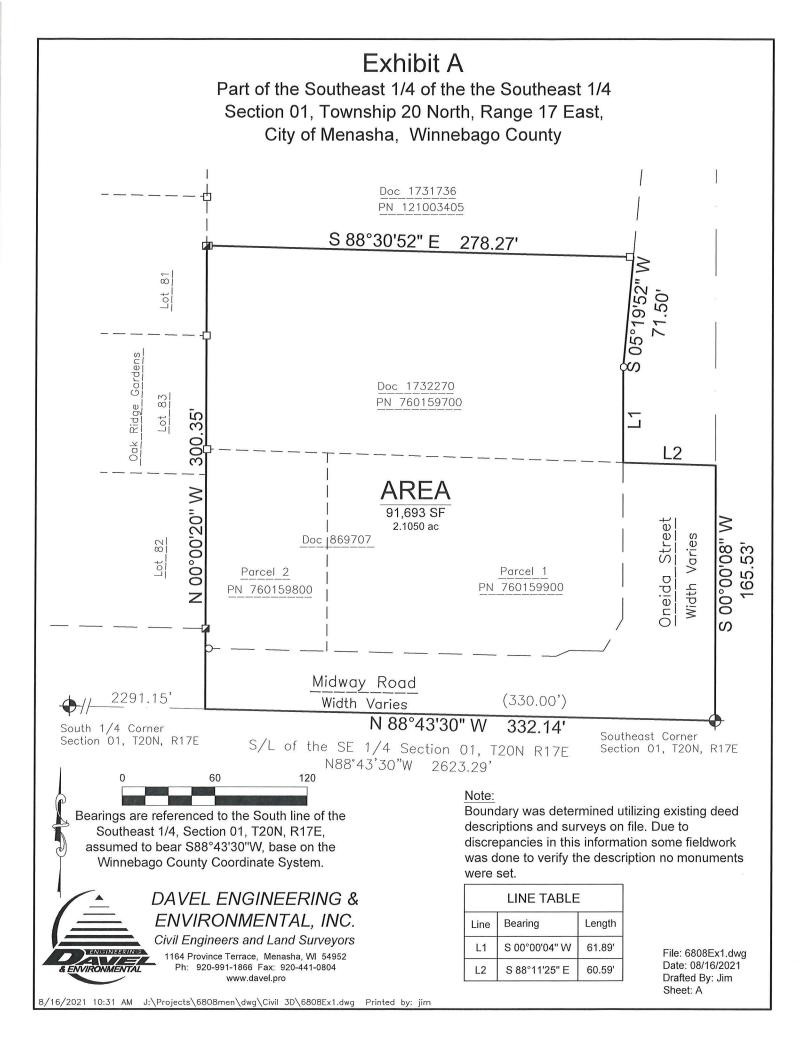
1

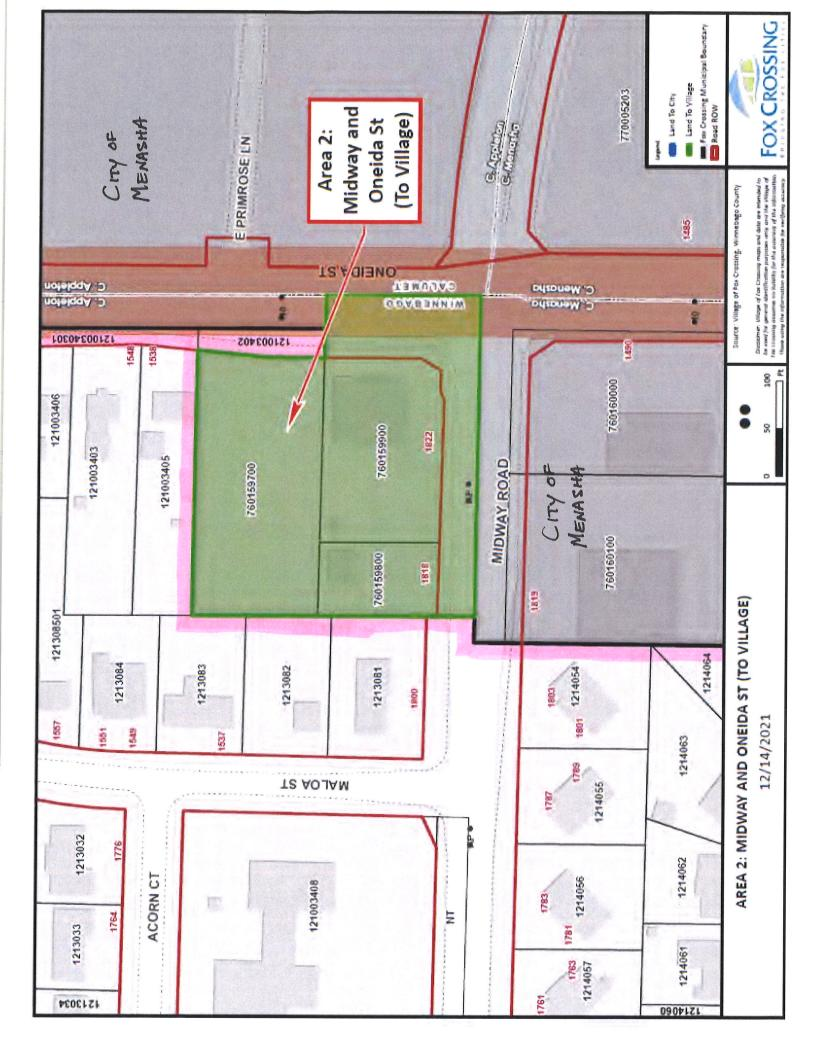
Requested by: Dale A. Youngquist, Village President Submitted by: Dale A. Youngquist, Village President

- On Junigers

Dale A. Youngquist, Village President

Attest: Darla M. Fink, Village Clerk





# Exhibit B

Part of the Northwest 1/4 of the Southwest 1/4 Section 11, Township 20 North, Range 17 East, City of Menasha, Winnebago County

