

City Clerk-Treasurer City Hall 100 State Street Beloit, Wisconsin 53511 608-364-6680 (Office) 608-364-6642 (Fax) beloitwi.gov Equal Opportunity Employer

ORD11703



FINANCE AND ADMINISTRATIVE SERVICES

I, Marcy J Granger, City Clerk-Treasurer of the City of Beloit, Rock County, Wisconsin, do hereby certify that the attached is a true copy of Ordinance No. 3803 to repeal Ordinance 3795: An Ordinance Annexing the two properties located on the 5000 Block of County Road X to the City of Beloit, enacted by the City Council of the City of Beloit, Wisconsin, at the regular meeting held September 5, 2023 and will be effective on September 13, 2023. See attached Ordinance #3803 containing legal description I do certify that there are (2) people residing in the described annexed area.

MBR# 14588

Marcy J. Grahger City Clerk-Treasurer

Dated at Beloit Wisconsin this 11th of September, 2023



ORDINANCE NO. 3803

AN ORDINANCE TO REPEAL ORDINANCE NO 3795 AND TO ANNEX TWO PROPERTIES LOCATED ON THE 5000 BLOCK OF COUNTY ROAD X FROM THE TOWN OF TURTLE TO THE CITY OF BELOIT

The City Council of the City of Beloit, Rock County, Wisconsin, do ordain as follows:

Section 1. Ordinance Repealed. Ordinance No. 3795 adopted by the City Council on June 19, 2023 is hereby repealed.

Section 2. Territory Annexed. In accordance with Section 66.0217(2) of Wisconsin Statutes and the *Petition for Direct Annexation* filed by Bradley Trewyn and Danita Trewyn with the City Clerk on the 21th day of April 2023, signed by all of the owners of real property of the following described property in the Town of Turtle, Rock County, Wisconsin, the following territory is annexed to the City of Beloit, Wisconsin:

PART OF THE NE ¼ OF THE NW ¼ OF SECTION 22, PART OF THE SE ¼ OF THE SW ¼ AND PART OF THE NE ¼ OF THE SW ¼ OF SECTION 15, T.1N., R.13E., OF THE 4TH P.M., TOWN OF TURTLE, ROCK COUNTY, WISCONSIN. INCLUDING LOT 1 OF A CERTIFIED SURVEY MAP RECORDED IN VOLUME 17, PAGE 117 OF CERTIFIED SURVEY MAPS OF ROCK COUNTY, WISCONSIN, AS DOCUMENT NO. 1222656.

DESCRIBED AS FOLLOWS: Commencing at the South ¼ Corner of said Section 15; thence °35'20"E 345.23 feet to the NE Corner of Lot 1 of a Certified Survey Map recorded in Volume 1, Page 148, also being at the place of beginning for the land to be herein described; thence S62°20'16"W 607.30 feet to the NW Corner of Lot 4 of said Certified Survey Map (Vol. 1, Pg. 148); thence N27°14'34"W 35.0 feet to the Centerline of E. County Road "X"; thence S62°40'16"W along said centerline, 160.21 feet; thence S27°35'34"E 33.0 feet to the South Line of E. County Road "X"; thence along said South Line along the following courses: S54°25'01"W 119.36 feet; thence S67°17'33"W 48.05 feet; thence S54°16'54"W 100.50 feet; thence S28°14'59"W 62.67 feet; thence S41°31'W 105.22 feet; thence S67°38'48"W 64.66 feet to the NE Line of Lot 1 of a Certified Survey Map recorded in Volume 15, Pages 212 thru 214 (also being the existing city limit line); thence N27°59′51″W along said NE Line, 86.60 feet to the most Northerly Corner of said Lot; thence N41°06'30"E 200.13 feet to a point on the North Line of C.T.H. "X"; thence N69°09'29"W 60.82 feet; thence N20°40'59"W 70.52 feet; thence N12°38'58"W 114.69 feet; thence N14°43'23"E 78.10 feet; thence along the South Line of Interstate "43" along the following courses: N40°11'27"E 125.28 feet; thence N32°22'54"E 215.03 feet; thence Northeasterly along a curve to the left, 234.48 feet, having a radius of 1235.92 feet and a chord bearing N37°48'48"E 234.13 feet; thence N32°22'42"E 199.99 feet; thence N32°36'13"E 274.73 feet; thence Northeasterly along a curve to the right, 477.54 feet, having a radius of 2217.83 feet and a chord bearing N45°39'44"E 476.61 feet; thence N53°00'29"E 164.82 feet to the NW Corner of Lot 2 of a Certified Survey Map recorded in Volume 36, Pages 376 thru 380; thence S0°26'42"W along the North-South Centerline of said Section, 709.56 feet to the North Line of said Lot 1 of said Certified Survey Map, Volume 17,

Page 117; thence S89°25'34" E along said North Line, 1.37 feet to the NE Corner of said Lot; thence S0°38'40" W along the East Line of said Lot, 142.06 feet; thence S0°26'44" W continuing along said East Line and its Southerly extension 286.70 feet to the place of beginning.

Section 3. Effect of Annexation. From and after the date of this Ordinance the territory described in Section 2 shall be part of the City of Beloit for any and all purposes provided by law and all persons coming or residing within such territory shall be subject to all Ordinances, rules, and regulations governing the City of Beloit.

Section 4. Payment to Town of Turtle. The City of Beloit agrees to pay the Town of Turtle, for five (5) years, an amount equal to the annual amount of property taxes levied on the annexed territory by the Town of Turtle as shown on the Town of Turtle's tax roll prepared pursuant to Section 70.65 Wisconsin Statutes.

Section 5. Ward Designation. The territory described in Section 2 of this Ordinance is hereby made a part of the <u>Twenty third (23nd) Ward</u> of the City of Beloit, subject to the Ordinances, rules, and regulations of the City, governing ward districts.

Section 6. Severability. If any provision of this Ordinance is invalid or unconstitutional, or if the application of this to any person or circumstance is invalid or unconstitutional, such invalidity or unconstitutionality shall not affect the other provisions or applications of this Ordinance, which can be given effect without the invalid or unconstitutional provision or application.

Section 7. Effective Date. This Ordinance shall take effect and be in force upon its passage and publication.

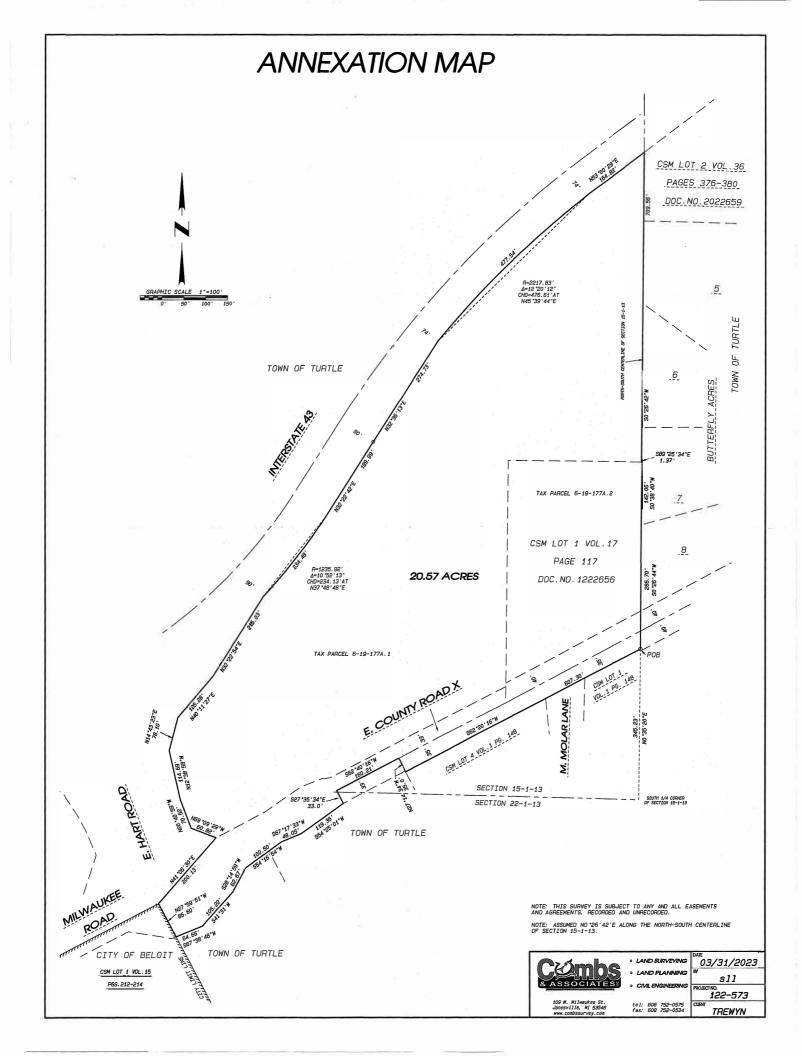
Adopted this <u>5</u> day of <u>September</u>, 2023.

CITY COUNCIL FOR THE CITY OF BELOIT

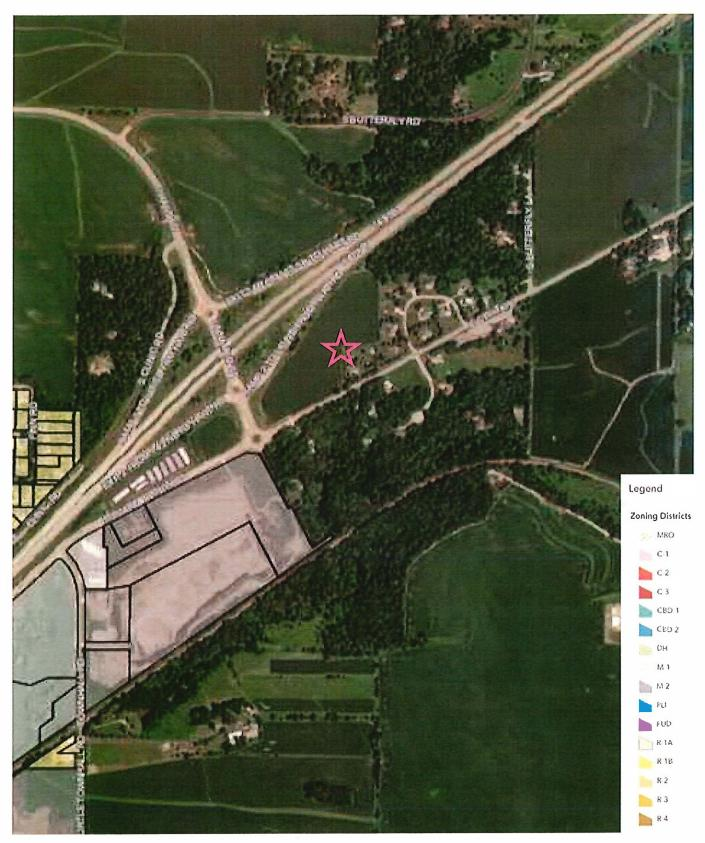
By:

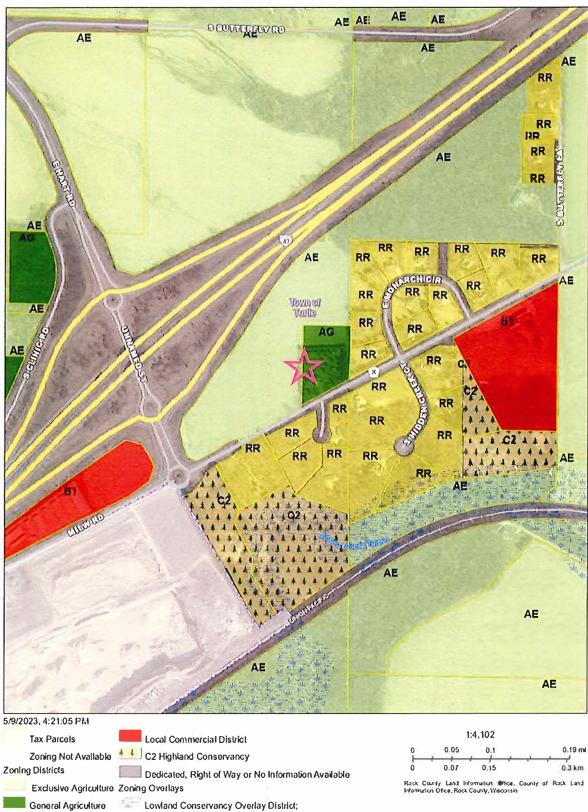
ATTEST:

01-611100-5231-23



City of Beloit Zoning Map





Rural Residential

Town of Turtle Zoning Map

	R ANNEXATION AND TO THE CITY OF BE		
Address of Property: 5037	E. COUNTY ROAD	X BELDIT, W	I
Property is located in (circle of	nc); Town of Turt	<u>Тоwn о</u>	<u>f Beloit</u>
If applicable, please circle the	Town of Turtle island in whi	ch the property is locate	:d:
Lindale Placo	l'urfle Ridge Shorw	ood Drivo	NA NA
Wisconsin, lying contiguous to City Council of the City of Be map to the City of Beloit, Ro include a legal description of t	tory to be annexed and/or att onstituting all of the owners o the City of Beloit, or lying in loit to annex the territory des ock County, Wisconsin. (Pi he subject property.)	ached is of the real property in a town island, respectfu cribed and shown on the at of Annexation or At take effect to the full es	ally petition the e attached scale tachment must
We further respectfully reques	st that this property be zoned Print Name:	Address:	
	Print Name: BRAJIEY TREWYN	Address: 5037 E. Countyx Beloit, W.I., 53511 5231 E. Ceix	2-3 Date: 4-20-2073
Owner/Petitjoner Signature:	Print Name:	Address: 5037 E. Countyx Beloit, WI, 5351	2-3 Date: <u>4-20-2023</u>
Owner/Petitjoner Signature:	Print Name: BRAJIEY TREWYN	Address: 5037 E. Countyx Beloit, W.I., 53511 5231 E. Ceix	2-3 Date: <u>4-20-2023</u>
Owner/Petitjoner Signature:	Print Name: BRAJIEY TREWYN	Address: 5037 E. Countyx Beloit, W.I., 53511 5231 E. Ceix	2-3 Date: <u>4-20-2023</u>