Request for Annexation Review

Wisconsin Department of Administration

WI Dept. of Administration Municipal Boundary Review PO Box 1645, Madison WI 53701 608-264-6102 <u>wimunicipalboundaryreview@wi.gov</u> https://doa.wi.gov/municipalboundaryreview

 Petitioner Information

 Name:
 Jennifer Bethke

 Phone:
 715-498-4553

 Email:
 vbethke@charter.net

 Contact Information if different than petitioner:
 February 28, 2022

 Municipal Boundary Review

 Representative's Name:
 Cynthia Anderegg

 Phone:
 715-286-2555

 E-mail:
 cityclerk@cityofaugusta.org

 1. Town(s) where property is located: Town of Bridge Creek

 2. Petitioned City or Village: City of Augusta

 3. County where property is located: Eau Claire

 4. Population of the territory to be annexed: One (1)

 5. Area (in acres) of the territory to be annexed: 2.87

 6. Tax parcel number(s) of territory to be annexed (if the territory is part or all of an existing parcel): Parcel Id# 18002-2-250608-110-0002

Include these required items with this form:

1. Legal Description meeting the requirements of <u>s.66.0217 (1) (c)</u> [see attached annexation guide]

2. Map meeting the requirements of <u>s. 66.0217 (1) (g)</u> [see attached annexation guide]

3. Signed Petition or Notice of Intent to Circulate [see attached annexation guide]

4. Check or money order covering review fee [see next page for fee calculation]

(2021)

Annexation Review Fee Schedule

A Guide for Calculating the Fee Required by ss.16.53 (4) and 66.0217, Wis. Stats.

Required Fees

There is an initial filing fee and a variable review fee

\$<u>350</u> Initial Filing Fee (required with the first submittal of all petitions)
 \$200 - 2 acres or less
 \$350 - 2.01 acres or more

\$600 Review Fee (required with all annexation submittals except those that consist ONLY of road right-of-way)

- 200 2 acres or less 600 - 2.01 to 10 acres 800 - 10.01 to 50 acres 1,000 - 50.01 to 100 acres 1,400 - 100.01 to 200 acres 2,000 - 200.01 to 500 acres4,000 - Over 500 acres
- \$950 TOTAL FEE DUE (Add the Filing Fee to the Review Fee)

Include check or money order, payable to: Department of Admin	istration							
DON'T attach the check with staples, tape,								
THE DEPARTMENT WILL NOT PROCESS AN ANNEXATION PETITION THAT IS NOT ACCOMPANIED BY THE REQUIRED FEE.								
THE DEPARTMENT'S 20-DAY STATUTORY REVIEW PERIOD COMMENCES UPON RECEIPT OF THE PETITION AND REVIEW FEE								
Shaded Area for Office Use Only Date fee & form received: $2 - 24 - 25$								
Payer: <u>City of Augusta</u>	Check Number: <u>31338</u> Check Date: <u>2-18-22</u>							
	Amount: <u>150</u>							

Eau Claire County

Owner (s): BETHKE, JENNIFER M Location:

NE-NE,Sect. 8, T25N,R6W

Mailing Address: JENNIFER BETHKE E 19780 SANDY HILL RD AUGUSTA, WI 54722-2618 Request Mailing Address Change School District:

0217 - AUGUSTA SCHOOL DISTRICT

Tax Parcel ID Number:Tax District:Status:18002-2-250608-110-0002002-TOWN OF BRIDGE CREEKActive

Alternate Tax Parcel Number:Government Owned:Acres: 002118803000 2.87

Description - Comments (Please see Documents tab below for related documents. For a complete legal description, see recorded document.): THAT PRT OF NE-NE LYG N OF C/L SANDY HILL RD, EX THAT PRT ANNEXED TO THE C OF AUGUSTA WHICH WAS PLATTED AS PRT OF LOT 1 CSM VOL 12 P 127 (#2237) CONT .046 AC M/L SEE 650/870 ON ADJOINING PCL IN C OF AUGUSTA (202-1108-08) SEE S-4013 SD PCL CONT 2.87 AC M/L WITH RD R/W OR 2.31 AC M/L WITHOUT RD R/W

Site Address (es): (Site address may not be verified and could be incorrect. DO NOT use the site address in lieu of legal description.) E 19780 SANDY HILL DR AUGUSTA, WI 54722

PETITION FOR DIRECT ANNEXATION BY UNANIMOUS APPROVAL

Pursuant to § 66.0217(2), Wis. Stats.

TO THE COMMON COUNCIL OF THE CITY OF AUGUSTA:

c/o Cynthia Anderegg, City Clerk 145 West Lincoln Street PO Box 475 Augusta, WI 54722

The undersigned Petitioner, constituting all (100 percent) of the owners of all of the described real estate and all of the electors residing upon the described real estate in the Town of Bridge Creek, Eau Claire County, Wisconsin, lying contiguous to the City of Augusta, does hereby petition the City of Augusta, Eau Claire County, Wisconsin, to annex the below described territory (and shown on attached map) to the corporate limits of the City of Augusta and to detach it from the Town of Bridge Creek, Eau Claire County, Wisconsin as permitted by Chapter 66 of the Wisconsin Statutes.

RESIDENTS

Jennifer M. Bethke is the only person residing in the territory.

SUBJECT REAL ESTATE

The real estate to be detached from the Town of Bridge Creek, Eau Claire County, Wisconsin and attached to the City of Augusta is described as follows:

THAT PART OF NE-NE SECTION 8 T25N R6W LYING NORTH OF THE SOUTH LINE OF SANDY HILL DRIVE AND EAST OF THE WEST LINE OF BUSH BROS DRIVE, EXCEPT THAT PART ANNEXED TO THE CITY OF AUGUSTA WHICH WAS PLATTED AS PART OF LOT 1 CSM VOL 12 P 127 (#2237).

ATTACHED

Attached to this Petition as Exhibit "A" is a scale map of the real estate to be annexed to the City of Augusta.

CONTIGUITY

The Petitioner affirms that the described real estate is contiguous to the existing boundaries of the City of Augusta, as is represented on the attached annexation map, Exhibit "A."

DIRECT ANNEXATION BY UNANIMOUS APPROVAL REQUEST

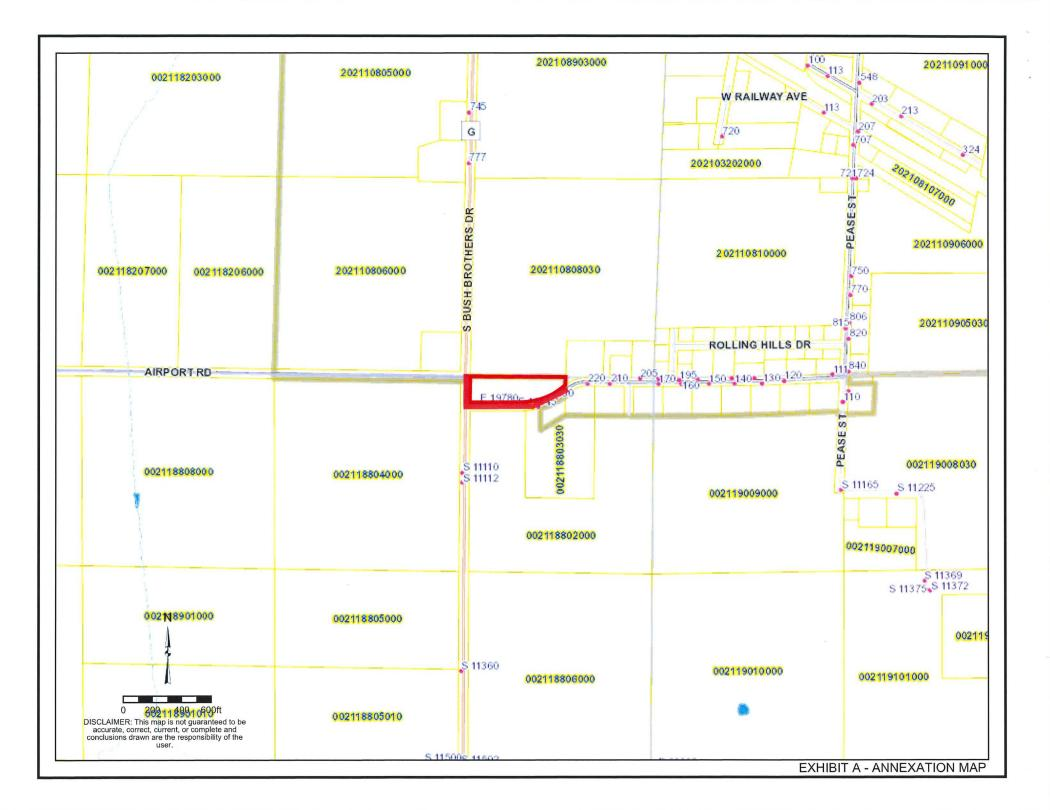
The Petitioner acknowledges that at the same time of filing this Petition with the City Clerk, it will file a copy of this Petition and real estate description and scale map with the Town Clerk of the Town of Bridge Creek.

The Petitioner further acknowledges that within 5 days of the date of filing this Petition with the City Clerk, they shall mail a copy of the scale map, legal description and Petition to the State of Wisconsin Department of Administration for its review pursuant to § 66.0217 (6).

By: Jennifer M. Bethke, Owner

2-18-2022

Date



PETITION FOR DIRECT ANNEXATION BY UNANIMOUS APPROVAL

Pursuant to § 66.0217(2), Wis. Stats.

TO THE COMMON COUNCIL OF THE CITY OF AUGUSTA:

c/o Cynthia Anderegg, City Clerk 145 West Lincoln Street PO Box 475 Augusta, WI 54722



Municipal Boundary Review Wisconsin Dept. of Admin.

The undersigned Petitioner, constituting all (100 percent) of the owners of all of the described real estate and all of the electors residing upon the described real estate in the Town of Bridge Creek, Eau Claire County, Wisconsin, lying contiguous to the City of Augusta, does hereby petition the City of Augusta, Eau Claire County, Wisconsin, to annex the below described territory (and shown on attached map) to the corporate limits of the City of Augusta and to detach it from the Town of Bridge Creek, Eau Claire County, Wisconsin as permitted by Chapter 66 of the Wisconsin Statutes.

RESIDENTS

Jennifer M. Bethke is the only person residing in the territory.

SUBJECT REAL ESTATE

The real estate to be detached from the Town of Bridge Creek, Eau Claire County, Wisconsin and attached to the City of Augusta is described as follows:

That part of the Northeast Quarter of the Northeast Quarter, and part of the Northwest Quarter of the Northeast Quarter, Section 8, Township 25 North, Range 6 West described as follows:

Commencing at the northwest corner of said Northeast Quarter of the Northeast Quarter; thence easterly along the north line of said Northeast Quarter of the Northeast Quarter to the easterly right-of-way of County Road G, being the point of beginning;

thence continuing easterly along said north line to the west boundary of Lot 1 Certified Survey Map Volume 12 Page 127 (#2237);

thence southerly along said west boundary of Lot 1 continuing to the south right-of-way line of Sandy Hill Drive;

thence westerly along the southerly right-of-way line of Sandy Hill Drive across County Road G to the westerly right-of-way of said County Road G;

thence northerly along said westerly right-of-way to the southerly right-of-way of Airport Road; thence easterly along the extension of said southerly right-of-way of Airport Road to the easterly right-of-way of said County Road G;

thence northerly along said right-of-way to said north line of the Northeast Quarter of the Northeast Quarter and the point of beginning.

Containing 157,102 square feet or 3.61 acres, more or less.

ATTACHED

Attached to this Petition as Exhibit "A" is a scale map of the real estate to be annexed to the City of Augusta.

CONTIGUITY

The Petitioner affirms that the described real estate is contiguous to the existing boundaries of the City of Augusta, as is represented on the attached annexation map, Exhibit "A."

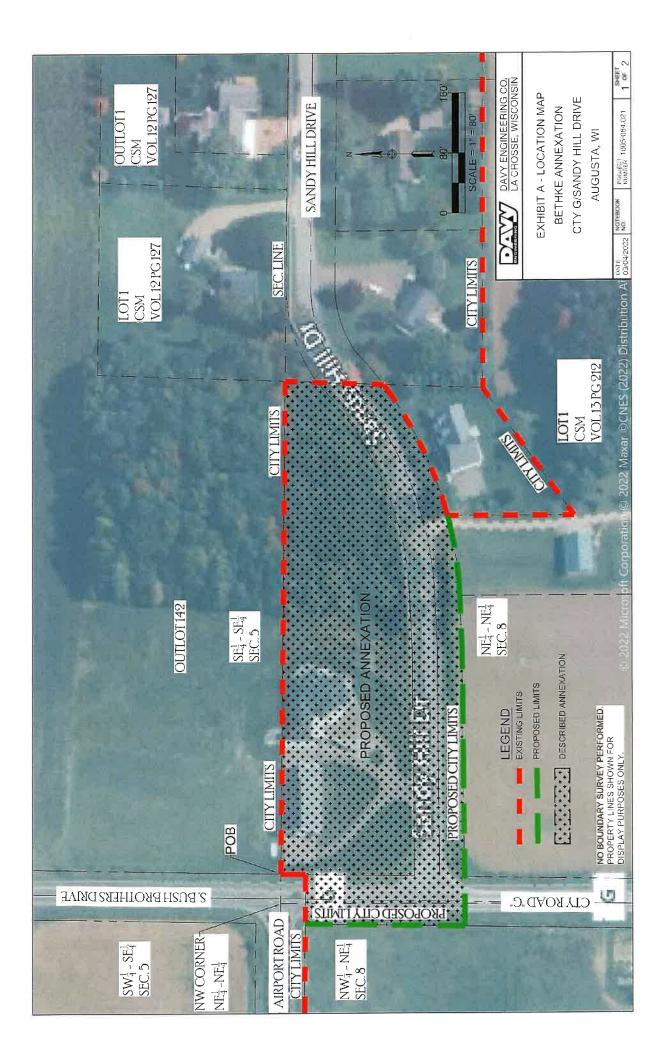
DIRECT ANNEXATION BY UNANIMOUS APPROVAL REQUEST

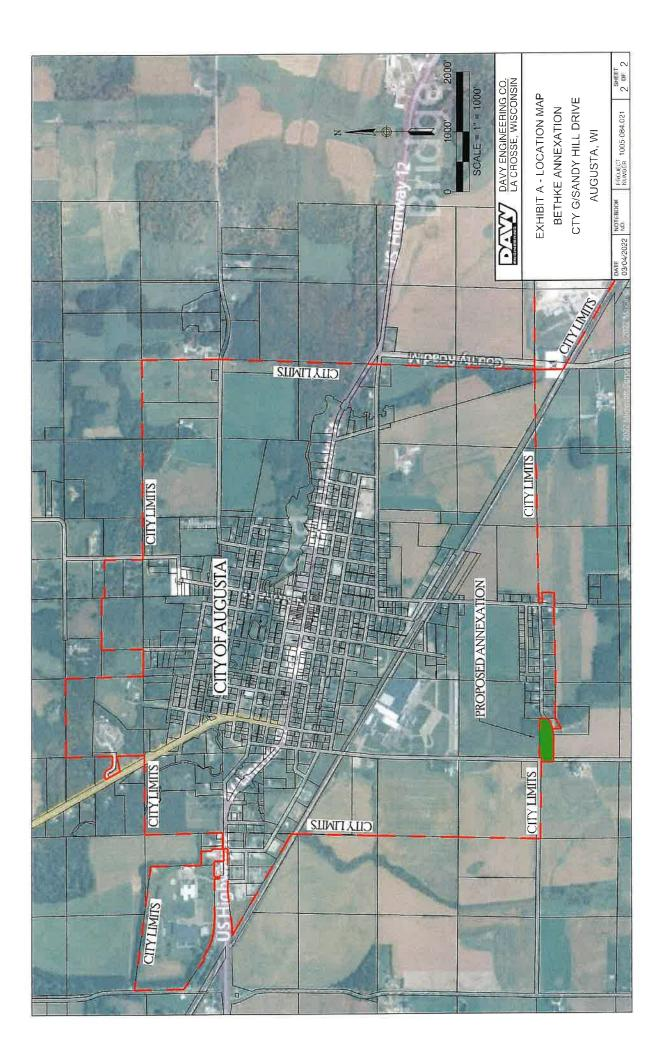
The Petitioner acknowledges that at the same time of filing this Petition with the City Clerk, it will file a copy of this Petition and real estate description and scale map with the Town Clerk of the Town of Bridge Creek.

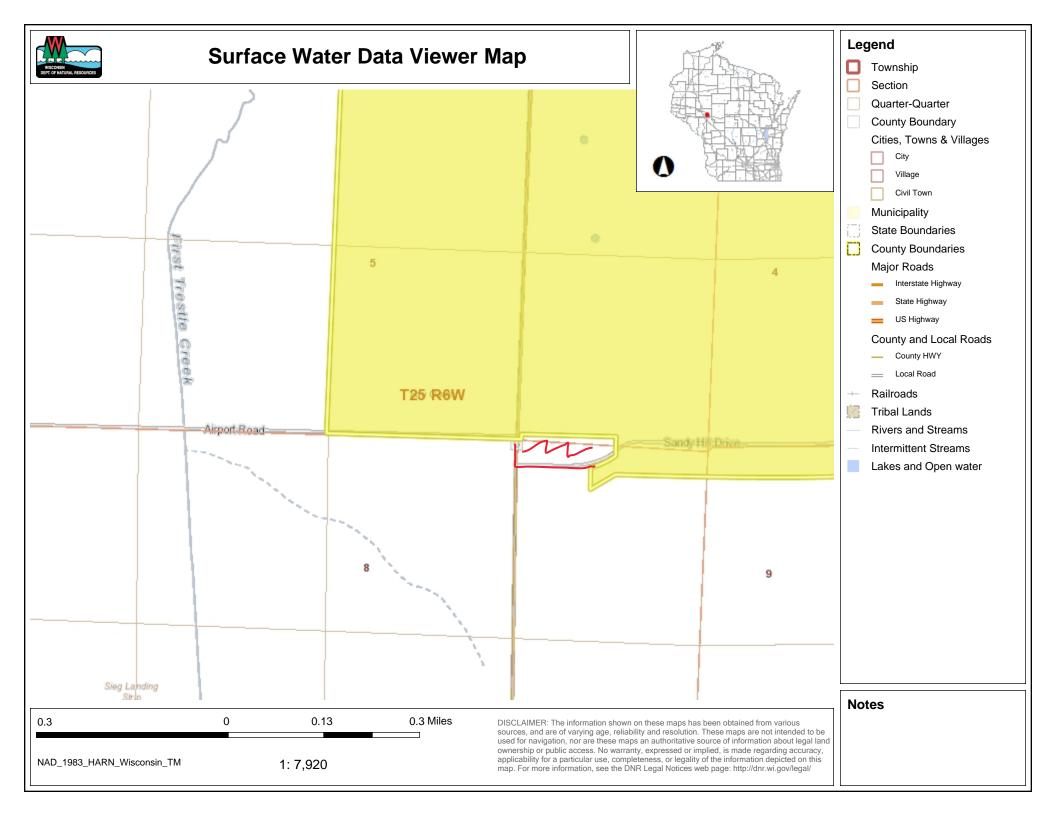
The Petitioner further acknowledges that within 5 days of the date of filing this Petition with the City Clerk, they shall mail a copy of the scale map, legal description and Petition to the State of Wisconsin Department of Administration for its review pursuant to § 66.0217 (6).

Jennifer M. Bethke, Owner

<u>3-17-2022</u> Date







Township Nº 25.N. Range Nº 6 West 4th Mer.

U.	(*30' U730'	fa	V.7=15'		V.7=40' ss	125	2.7-25'	Sec. 14	V.7 *25' 1=	a	7.7-40'	
	01	136,00 20		A A36.68 A37.13	A.97.58 A38.0.	3 3038000 338.83	A39.24 A39.63	A39.97 A40.10	A40.23 A40.36	A40.71 A41.2	Au1.82 A42.38	A42.62 A42.59 A
2:5-3	5.	5		25	5	of the	3	.61		N		2.
	137.91	S.		5			Sur	Annan and a second second				
	~~~~~~~~~~~~~~~~~~~~~~~~~~~~~~~~~~~~~~	Sec.6 A.610.53	3	1. A 02	Sec. 5	6 St A636.	ec.4.	5 State	ec.3.	6 : S	ec. 2. 6. 18	6 . Sec.s A.638.3.
	et.37.49			L'and C			S S	- ades	\$	104	10.10	Jru243.
the second se	0		A. 160.	A. 160	A. 160.	A. 160.	A. 1605	. A. 160.	A. 160.	A. 160.	A. 160.	A. 160.
P	21.37.07 N			·		N	E.	the second s		•	× ×	à
Section of the	18:43		2.6-36		2.3 2.7 *34	79	4 2.6-28 4/15	- N - 80	3 2.7-13 200	82	· 7.7+21'	1
	A36.98		A. 160.				R		$\sim$	2		and the second s
	A37.22		PALOU.				1 m			$\mathcal{Z}$		
		Sec. 7. A 629.33		5 St	ec.8.	sSe	c.9. / S	s Se	ec.10.	5 530	ec.11.	Sec.1.
	Aa7.45	H127.00			The la		R Ì	the second se			10.50 S	
2+30			A. 160.					~~~~~~~~~~~~~~~~~~~~~~~~~~~~~~~~~~~~~~		121	1 South	The second se
×	A37.68		À	Sec. 1		240	E Solo	ž	AL .	5	) ( )	hand the second
	18.90	a	2:6-21	79	5 20 3 27-01	79	4 - Wy-6 - 10		3 U.Y-23"		2 2:6=32'*	
	A37.93		1 1000									L Z
		Statistics and the	A. 160;	and the second s	State State State State		. ~					&
	A38.30	- Sec. 18.		4 St	c.17	.Se	c.16.	C.	c.15.	S	c.14.	Sec.1
	A38.46	A633.32	Ser A	. A gradie gas							Adt.	56.4
2.70			A 160.				1. Mais					
	A38.73		2				No.		2.2	$\langle \cdot \rangle$	$\left  \right\rangle $	
	19.43		V.6-15'	80	3 7.6-33' 22	80	4 2 2 2 2 2 2 2 2 2 2 2 2 2 2 2 2 2 2 2	•	3 7.7-15		2 2.6-00	
	239.19		in the second		a ju a		A management	and the	-		12/2/	80 00
	R		A. 160.	the the the			- (L) /			et all	15	
	139.80	Sec.19.		C.	c. 20.						IS !!	
à.	Aller	2012.74		J. J.	1. AU.	Se Se	S	3	C.22.	3	ec. 23. }-	Sec.2
5.5	1148,52	31	1. 160. 3				S	and the second			12 1	
1	141.19	V Ch	A A				D	and a start of the start of the	A MARKEN		1-5/	
	20.75	BAVI	CIS 1	A Contraction of the second	3 2.6-42		1 7. 7=24 S		B (17036)		e 15 27-20	
the ward have	AU1.76			End and		79	PA ·	71	·** Esperate	80	42 A 35	80.57
			4. 4.60				N.					
	AU2.25	Sec.30	1				S .				143	
		A 6119.98		2	<u>c.29.</u>	2 - SC		2	(27) ····································	e Sh	x 26. 5 m	Sec. 2
10	R42.74		A. 160.		A state of the sta						R	
	A113.23		i							The same		
and the second		6	V.5035		3 . 7.5 52'	2	1 27-221	5	3 Fridad		2 8 2.7-22'	
and the second second	2.1.74 Au3.25			80.	18	280	40	5 80	30	80	00 3 07 11	80 20
		des des	A. 160.	ter le ter				$\zeta$				
	\$42.78					1 - 3	and the second	$\left\{ \right\}$			1 Cm	
and the		Sec. 31. A 658.20,	2	So So	C.32.	sa Sa	<u>c.33. 🚽 👘</u>	Se Se	<u>c.34</u> .	A F A	(36. )	
A.	122.32	ANY AND	and the s	131-				A A age			L'é	
	241.85		A. 160. 3	131	i i i		i i i i i i i i i i i i i i i i i i i		1.2			
	20.81	20.00	40.00	2		77	C. C				the start of	
			V. 6-30'	y - 1.7*35" 1	V.G+30	R * 1	F	17 27 Tride 1	, 2.8-52 2.8-50 L	Strangers -		u .
							NA TO BOOM		and the second sec		W.	3 10 20 Scale 40 Cha


Total number of Acres. 23021.88 By Whom Surveyed Date of Contract Amount of Surveys When Surveyed When p^d for und ch^d in the Sur! Gen ^{Us} acc! Surveys Designated Ja? 6. Fryman Octor 6 th 1846 M. Chis Liks. Jany 1847 Odgan Sears June 28th 1853 60.01.48 Selsto 1853. S Township lines Subdivisions WEWN Townshiptimes Geo. O. Karrich July 1sthe 1848 17. 18. 40 Aug + Hepto 1808

Surveyor General's Office. Outruge January 17 1834

1

LZ, VPPP

The Contract And And Mar Mar Contraction





TONY EVERS GOVERNOR KATHY BLUMENFELD SECRETARY Municipal Boundary Review PO Box 1645, Madison WI 53701 Voice (608) 264-6102 Fax (608) 264-6104 Email: wimunicipalboundaryreview@wi.gov Web: http://doa.wi.gov/municipalboundaryreview

PETITION FILE NO. 14494

April 07, 2022

CYNTHIA ANDEREGG, CLERK CITY OF AUGUSTA PO BOX 475 AUGUSTA, WI 54722-0475 KATHY OLSON, CLERK TOWN OF BRIDGE CREEK E18650 NEHRING ROAD AUGUSTA, WI 54722-7552

Subject: BETHKE ANNEXATION

The proposed annexation submitted to our office on March 18, 2022, has been reviewed and found to be in the public interest. In determining whether an annexation is in the public interest, s. 66.0217 (6), Wis. Stats. requires the Department to examine "[t]he shape of the proposed annexation and the homogeneity of the territory with the annexing village or city...." so as, to ensure the resulting boundaries are rational and compact. The statute also requires the Department to consider whether the annexing city or village can provide needed municipal services to the territory. The subject petition is for territory that is reasonably shaped and contiguous to the City of Augusta, which is able to provide needed municipal services.

Note: The legal description of the territory to be annexed included with the petition and ordinance should commence at a monument at the section or 1/4 section corner of the section in which the territory lies (ref: s. 66.0217 (1) (c), Wis. Stats.).

The Department reminds clerks of annexing municipalities of the requirements of s. 66.0217 (9)(a), Wis. Stats., which states:

"The clerk of a city or village which has annexed shall file immediately with the secretary of administration a certified copy of the ordinance, certificate and plat, and shall send one copy to each company that provides any utility service in the area that is annexed. The clerk shall record the ordinance with the register of deeds and file a signed copy of the ordinance with the clerk of any affected school district..."

State and federal aids based on population and equalized value may be significantly affected through failure to file with the Department of Administration. Please file a copy of your annexing ordinance, including a statement certifying the population of the annexed territory. **Please include your MBR number 14494 with your ordinance.** Ordinance filing checklist available at <u>http://mds.wi.gov/</u>, click on "Help on How to Submit Municipal Records". Email scanned copy of required materials (color scan maps with color) to <u>mds@wi.gov</u> or mail to: Wisconsin Department of Administration, Municipal Boundary Review, PO Box 1645, Madison WI 53701-1645.

The petition file is available for viewing at: <u>http://mds.wi.gov/View/Petition?ID=2568</u> Please call me at (608) 264-6102, should you have any questions concerning this annexation review.

Sincerely,

find le

Erich Schmidtke, Municipal Boundary Review

cc: petitioner