# Request for Annexation Review

Wisconsin Department of Administration

WI Dept. of Administration
Municipal Boundary Review
PO Box 1645, Madison WI 53701
608-264-6102
wimunicipalboundaryreview@wi.gov
https://doa.wi.gov/municipalboundaryreview

Pho. 41111		
Petitioner	Intorr	matian
CUUCHE	1111011	Hauvi

Name: Please see Attachment to Request for Annexation Review.	RECEIVED
Phone:	
Email:	December 14, 2022
	Municipal Boundary Review
Contact Information if different than petitioner:	Wisconsin Dept. of Admin.
Representative's Name: Attorney Michael J. Bauer, Hopp Neumann Huml	ce LLP
Phone: 920-457-8400	
E-mail: mike.bauer@hopplaw.com	
1. Town where property is located: Sheboygan Falls	
2. Petitioned City or Village: Sheboygan Falls	
3. County where property is located: Sheboygan	
4. Population of the territory to be annexed: TWO (2)	
5. Area (in acres) of the territory to be annexed: 13.899	
6. Tax parcel number(s) of territory to be annexed (if the territory is part or all	of an existing parcel):
59026-388032, 59026-388100 AND 59026-388260	V. 44 14 14 14 14 14 14 14 14 14 14 14 14
Include these required items with this form:	
1. Legal Description meeting the requirements of s.66.0217 (1) (c) [see atta	
2. Map meeting the requirements of <u>s. 66.0217 (1) (g)</u> [see attached annexa	•
3. Signed Petition or Notice of Intent to Circulate [see attached annexation g	guide]
4.	tion]
(2021)	

# Annexation Review Fee Schedule

A Guide for Calculating the Fee Required by ss.16.53 (4) and 66.0217, Wis. Stats.

### **Required Fees**

There is an initial filing fee and a variable review fee

\$350 Initial Filing Fee (required with the first submittal of all petitions)

\$200 - 2 acres or less

\$350 - 2.01 acres or more

\$800 Review Fee (required with all annexation submittals except those that consist ONLY of road right-of-way)

\$200 - 2 acres or less

\$600 - 2.01 to 10 acres

\$800 - 10.01 to 50 acres

\$1,000 - 50.01 to 100 acres

\$1,400 - 100.01 to 200 acres

\$2,000 - 200.01 to 500 acres

\$4,000 - Over 500 acres

\$1150 TOTAL FEE DUE (Add the Filing Fee to the Review Fee)

Include check or money order, payable to: Department of Administration

DON'T attach the check with staples, tape, ...

THE DEPARTMENT WILL NOT PROCESS
AN ANNEXATION PETITION THAT IS NOT ACCOMPANIED
BY THE REQUIRED FEE.

THE DEPARTMENT'S 20-DAY STATUTORY REVIEW PERIOD COMMENCES UPON RECEIPT OF THE PETITION AND REVIEW FEE

			Shaded	Area	for	Office	Use	Only
 10	111-	2	7					,

Date fee & form received: 12-14-22

Payer: City of She BOYGAN Falls

Check Number: 44.

Check Date: 11-30-22

Amount; 4/150,60

## ATTACHMENT TO REQUEST FOR ANNEXATION REVIEW

Tax Parcel Numbers: 59026-388032, 59026-388100 and 59026-388260

### Petitioner Information:

Myers Tomlinson Living Trust of 2018 Richard L. Tomlinson, Trustee Phone Number: (920) 918-1685 Email: rtt5123@charter.net

James D. and Nancy J. Ottman Phone Number: (920) 467-4477 Email: inottman@att.net



# HOPP NEUMANN HUMKELLP

December 5, 2022

Wisconsin Department of Administration Municipal Boundary Review P.O. Box 1645 Madison, WI 53701

Re:

Request for Annexation Review

Petitioners:

Myers Tomlinson Living Trust of 2018

James D. and Nancy J. Ottman

Town of Sheboygan Falls, Wisconsin

To Whom It May Concern:

I am the attorney for the City of Sheboygan Falls and our office is assisting the Petitioners, Myers Tomlinson Living Trust of 2018 and James and Nancy Ottman, with a petition for annexation. Enclosed please find for review the *Request for Annexation Review* form and City of Sheboygan Falls check, number 44394, in the amount of \$1,150.00 for the review and filing fee.

Please do not hesitate to contact me, should you have any questions.

Very truly yours,

Michael J. Bauer e-mail: mike.bauer@hopplaw.com

MJB/cb Enclosures

ec:

Mr. Randy Meyer, Mayor

Ms. Paul Seymour, Clerk

Mr. Shad Tenpas, City Administrator/Utility Manager

R:\CLIENT\08281\00061\00202923.DOCX

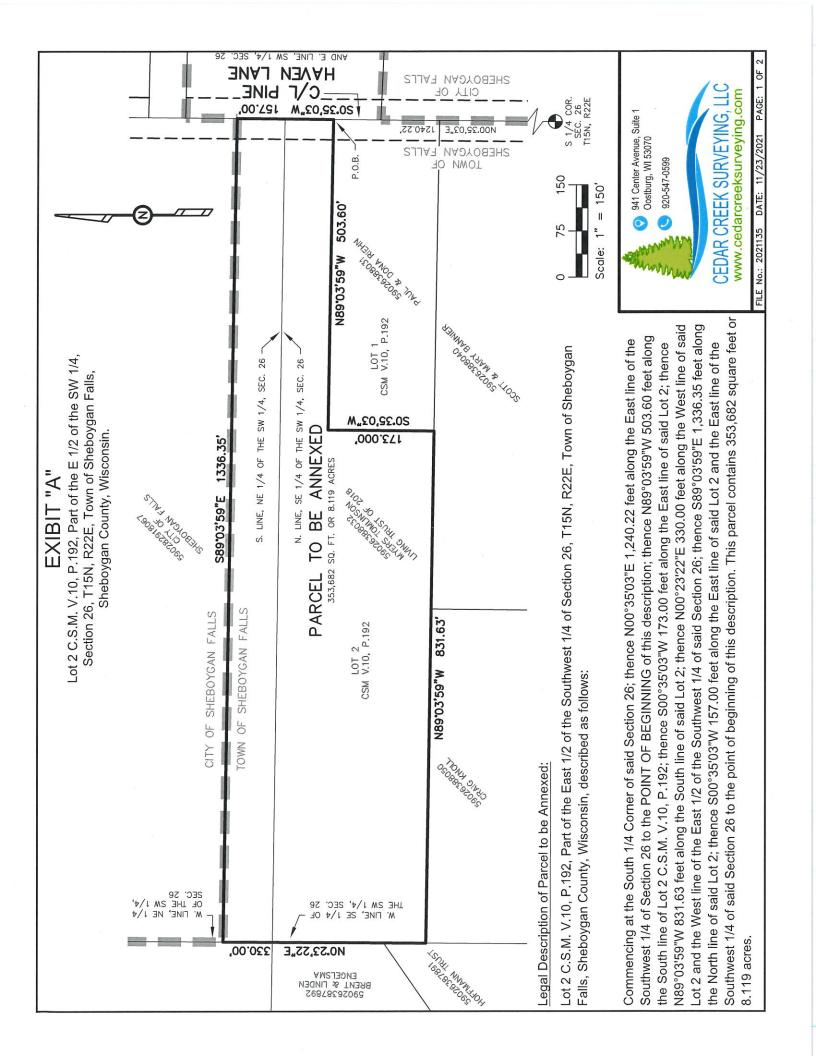
www.hopplaw.com

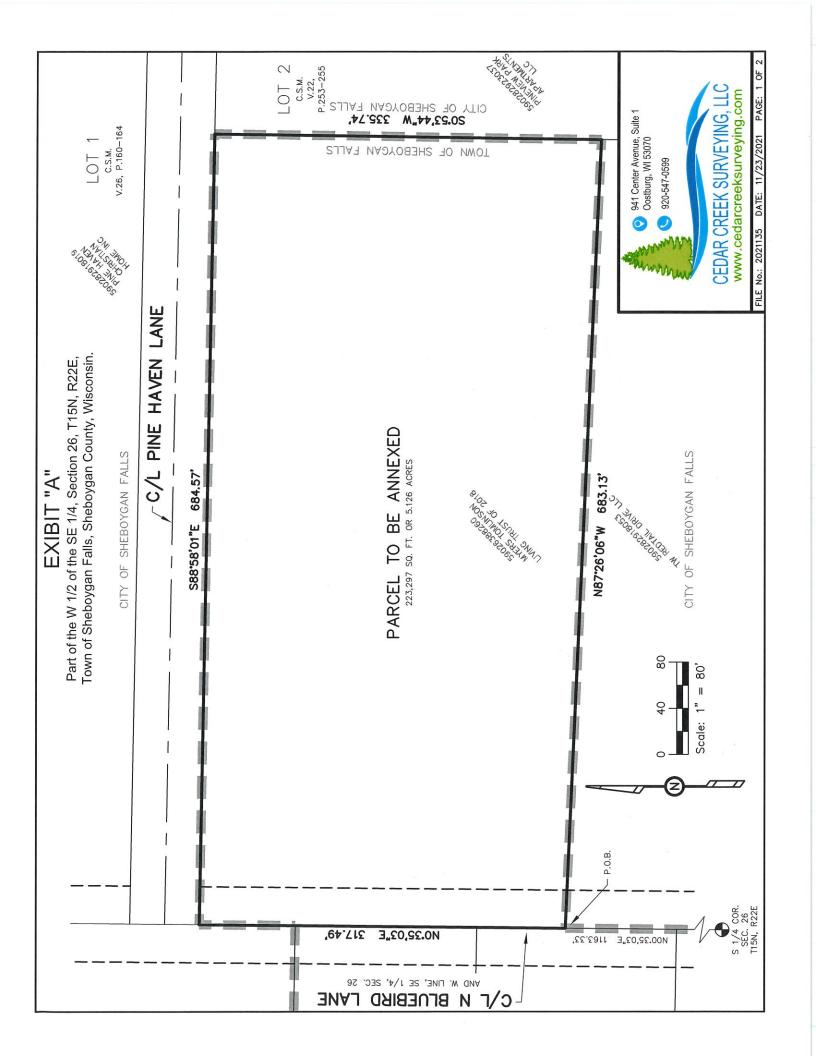
# PETITION FOR DIRECT ANNEXATION BY UNANIMOUS APPROVAL PURSUANT TO WISCONSIN STATUTE § 66.0217(2)

The undersigned, constituting all of the electors residing in the territory and all of the owners of real property in the following territory of the Town of Sheboygan Falls, Sheboygan County, Wisconsin, lying contiguous to the City of Sheboygan Falls, petition the Common Council of the City of Sheboygan Falls to annex the territory described and as shown on the attached **Exhibit A**, legal descriptions and scale maps to the City of Sheboygan Falls, Sheboygan County, Wisconsin:

The above-described territory contains a population of two (2).

Signature of Petitioner	Date of Signing	Mark an "X" if Owner	Mark an "X" if Elector	Address or Description of Property			
MYERS TOMLINSON LIVING TRUST OF 2018  By: Richard L. Tomlinson, Trustee		х		Vacant land west of North Bluebird Lane (PIN: 59026-388032)			
By: Nonda Myers Tomlinson, Trustee	)	х		(1111.00020 000002)			
MYERS TOMLINSON LIVING TRUST OF 2018		X		Vacant land at			
By: Nondally Amelina  Vonda Myers Tomlinson, Trustee		Х	-	southeast corner of Bluebird Lane and Pine Haven Lane (PIN: 59026-388260)			
James D. Ottman		х	х	118 N. Bluebird Lane Sheboygan Falls, Wl			
Nancy J. Ottman		Х	Х	(PIN: 59026-388100)			





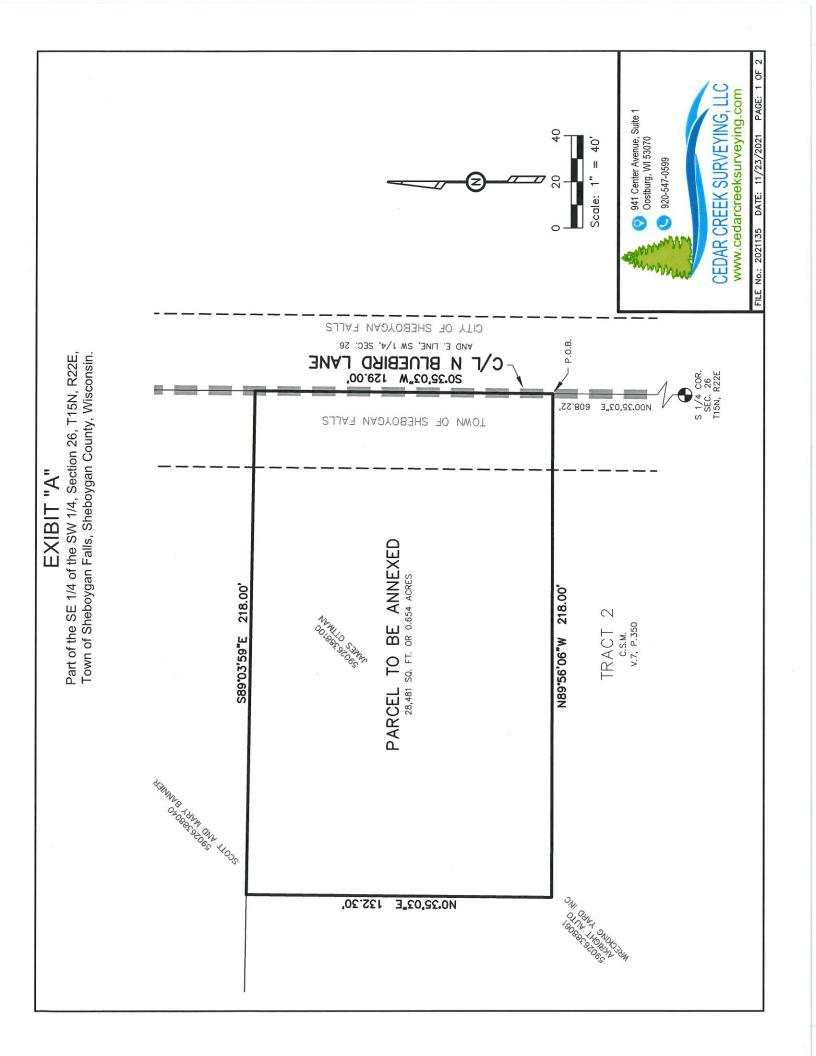
# EXIBIT "A"

Part of the W 1/2 of the SE 1/4, Section 26, T15N, R22E, Town of Sheboygan Falls, Sheboygan County, Wisconsin.

# Legal Description of Parcel to be Annexed:

Part of the West 1/2 of the Southeast 1/4 of Section 26, T15N, R22E, Town of Sheboygan Falls, Sheboygan County, Wisconsin, described as follows: Commencing at the South 1/4 Corner of said Section 26; thence N00°35'03"E 1,163.33 feet along the West line of Southeast 1/4 of said Section 2 to the POINT OF BEGINNING of this description; thence N00°35'03"E 317.49 feet along said West line; thence S00°53'44"W 335.74 feet along the East line of Lot 2 C.S.M. V.28, P253-255; thence N87°26'06"W 683.13 feet to the point of S88°58'01"E 684.57 feet along the South Right-of-Way line of Pine Haven Avenue per C.S.M. V.26, P.160-164; thence beginning of this description. This parcel contains 223,297 square feet or 5.126 acres.






# EXIBIT "A"

Part of the SE 1/4 of the SW 1/4, Section 26, T15N, R22E, Town of Sheboygan Falls, Sheboygan County, Wisconsin.

# Legal Description of Parcel to be Annexed:

Part of the Southeast 1/4 of the Southwest 1/4 of Section 26, T15N, R22E, Town of Sheboygan Falls, Sheboygan County, Wisconsin, described as follows:

V.7, P.350; thence N00°35'03"E 132.30 feet along the East line of said Tract 2; thence S89°03'59"E 218.00 feet; thence S00°35'03"W Commencing at the South 1/4 Corner of said Section 26; thence N00°35'03"E 608.22 feet along the East line of the Southwest 1/4 of Section 26 to the POINT OF BEGINNING of this description; thence N89°56'06"W 218.00 feet along the North line of Tract 2 C.S.M. 129.00 feet along the East line of the Southwest 1/4 of said Section 26 to the point of beginning of this description. This parcel contains 28,481 square feet or 0.654 acres.



PETITION # 14548

## REAL PROPERTY LISTERS ANNEXATION REVIEW

1. Territory to be annexed:	From Town of:	To City Village of:
	! Sheboygan Falls	Shebougan Falls
2. Checklist: (Y) Yes; (N) No; (NA) I	Not applicable; (NC) Not checked	
<b>Location and Position</b>		
(1) Location description by government	ment lot, recorded private claim, ¼ - ¼ section, sec	tion, township, range and county
Y (2) Contiguous with existing village.		
(3) Creates an island area in Towns	ship (completely surrounded by city)	
(4) Creates an island area in City (c	completely surrounded by town)	
Petition and Map Information	<u>on</u>	
(1) Identify owner(s) of annexed lan	nd	
(2) Identify parcel ID numbers incli	uded in annexation.	
NA (3) Identify parcel ID numbers bein	ng split by annexation	
Y (4) North arrow		
(5) Graphic Scale		A
(6) Streets and Highways shown an	id identified However the Street show	ush for parcel 59026388032
	nd identified However the Street show is incorrect. It hot Pine Haven	Should be N Bluebire Lun
(8) Total area/acreage of annexation	n hot blue haven	μωνε,
3. Other relevant information and com	nments:	
Prepared by:	Please RETURN PRO	MPTLY to:
Title:	Municipal Boundary Rev	view
Phone: (920) 459 - 36  Date: 12/16/22	Madison WI 53701	
	(608) 264-6102 FAX (	608) 264-6104

wimunicipalboundaryreview@wi.gov

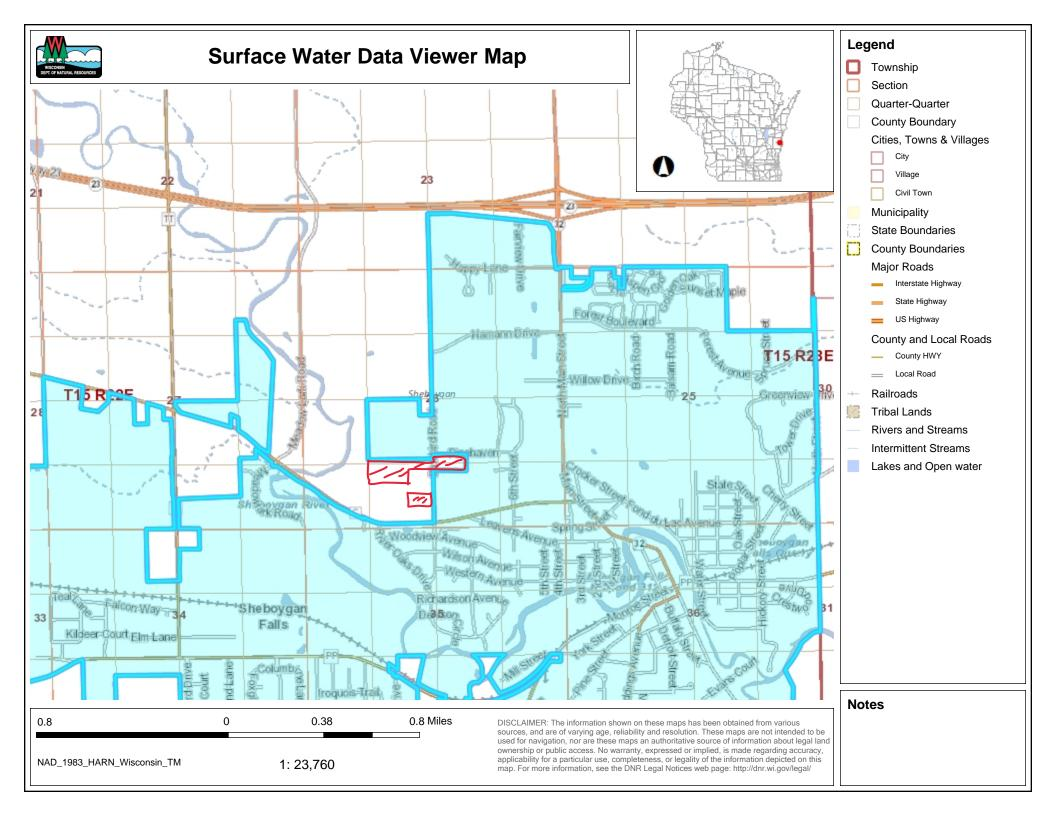
# Annexation Review Questionnaire

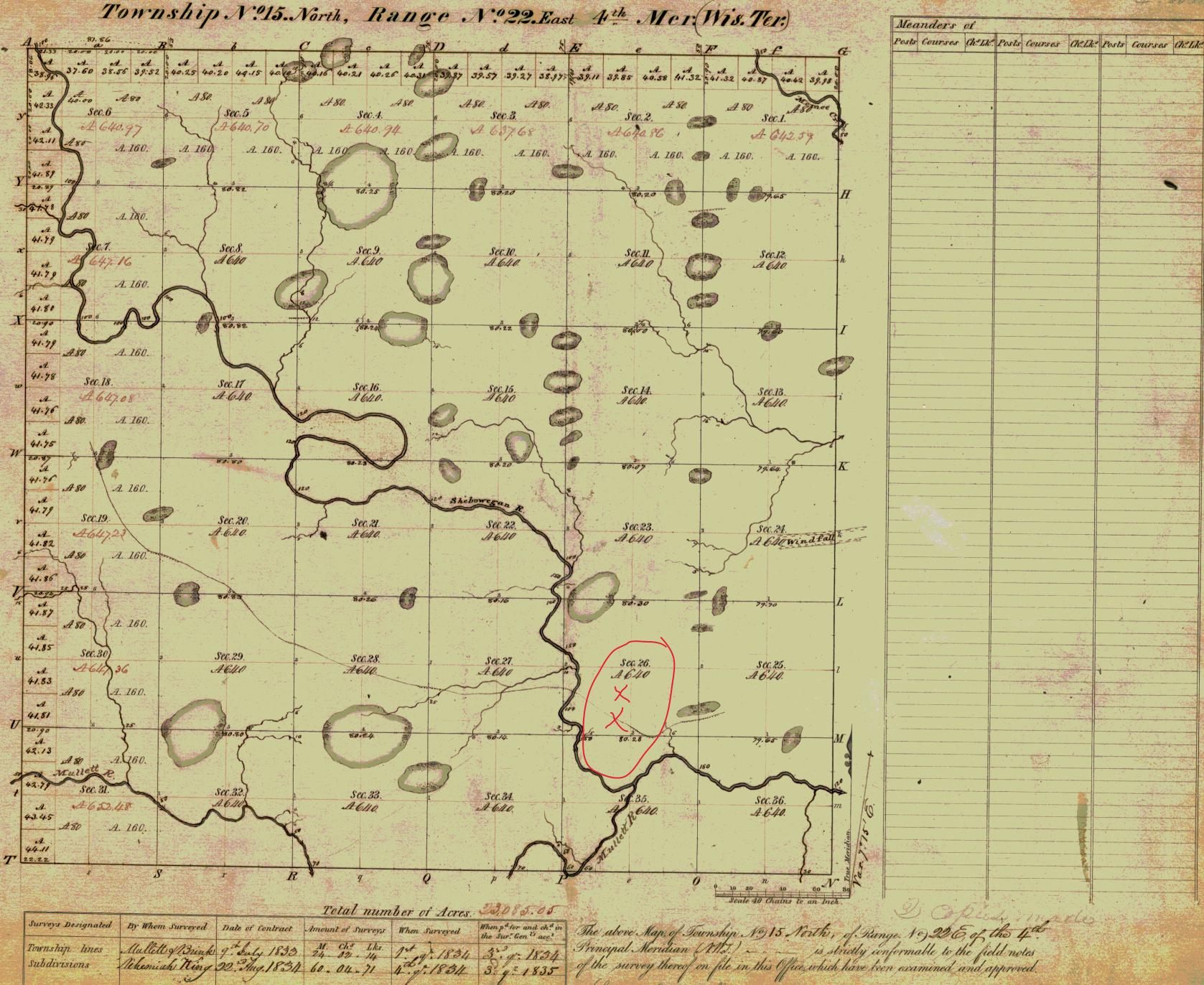
# Wisconsin Department of Administration

WI Dept. of Administration
Municipal Boundary Review
PO Box 1645
Madison WI 53701
608-264-6102 Fax: 608-264-6104
wimunicipalboundaryreview@wi.gov
http://doa.wi.gov/municipalboundaryreview

Petitioner: Myers Tomlinson Living Trust et al		Pe	tition Number: 14548
1. Territory to be annexed: From TOWN OF SHEBOYG	AN FALLS	To CITY OF SHEBOYGA	N FALLS
2. Area (Acres): 13.899		1	
3. Pick one: ☐ Property Tax Payments	OR 🗆 E	Soundary Agreement	
a. Annual town property tax on territory to be annexed:  \$ \( \alpha \) \( \begin{align*} \lambda \) \( \alpha \) \( \alph	b. Yea c. Part	of boundary agreement _ r adopted icipating jurisdictions utory authority (pick one)	
c. Paid by: ☐ Petitioner ☐ City ☐ Village	□ s.66.0301		
☐ Other:			
4. Resident Population: Electors:l Total:	1		
5. Approximate <b>present land use</b> of territory:			
Residential:% Recreational:% ( Undeveloped:			
6. If territory is undeveloped, what is the anticipated use?	-0 ((,) 0 1	1	
Residential:% Recreational:% ( Other:%  Comments:?	Commercial: _	% Industrial:	% 
7. Has a □ preliminary or □ final plat been submitted to the	Plan Commis	sion: ☐ Yes ☐ No	
Plat Name:			
8. What is the <b>nature of land use adjacent</b> to this territory	in the city or vi	llage?	
In the town?:			
9. What are the basic service needs that precipitated the r	equest for ann	exation?	
☐ Sanitary sewer ☐ Water supply ☐	Storm sewer	s	
☐ Police/Fire protection ☐ EMS ☐ Other	Zoning		

10. Is the city/village or town capable of providing needed utility services?										
City/Village	□ Y	es		No		Town		Yes		No
If yes, approxi	imate t	imeta	ıble :	for pro	viding s	ervice:	City	y/Village		Town
	Sanitary Sewers immediately									
	or,	write	in n	umbei	r of year	rs.				-
	Wa	ater S	upp	ly imm	ediately	<i>'</i>				
	or,	write	in n	umber	of year	rs.		_		
										ed for annexation require capital
		nent p	olant	expar	ision, ne	ew lift statio	ons, ir	ntercepto	or se	wers, wells, water storage facilities)?
□ Yes □ N	10									
l£ :		641		-41-1	4 m al 1 mans		لة أمصم	ا مسمام ا	ملطمة	a a a da c
If yes, identify the		e or u	ne a	писіра			and t	neir brot	Babie	e costs:
J	•	L			·	N10 (111 )	<b></b>	<u> </u>		
a. Do you have a comprehensive plan for the City/Village/Town?										
Is this annexation consistent with your comprehensive plan? ☐ Yes ☐ No										
b. How is the annexation territory now zoned?										
a Havy will the lend be wored and used if superval?										
c. How will the land be zoned and used if annexed?										
12. Elections: ☐ New ward or ☐ Existing ward? Will the annexation create a new ward or join an existing ward? For more information, please contact the Wisconsin Election Commission at (608) 266-8005, elections@wi.gov or see their										
annexation checklist here: http://elections.wi.gov/forms/el-100										
13. Other relevant information and comments bearing upon the public interest in the annexation:										
Prepared by: T	own		City		/illage			Please	RE	TURN PROMPTLY to:
Name: 10	UND	<u>He</u>	M	L Ma	yer			<u>wimun</u>	<u>icipa</u>	alboundaryreview@wi.gov
Email: O	Kρ	et (	W)Y	18X2	<u>nėlau</u>	<u>uganfa</u>	Usu	$\mathcal{U}$ . $\mathcal{O}$	Salar Contract Contra	oundary Review
Phone: (92[	<u>)) [</u>	10	1-1	92	<u>み `</u>			PØ Bo	164	45, Madison WI 53701
Date: 1	K	5- 6	22	)				Fax: (6	08) 2	264-6104
(March 2018)										





Subdivisions

Surveyor General's Office. CLOSITAyth Sur! Gen!



TONY EVERS
GOVERNOR
KATHY BLUMENFELD
SECRETARY-DESIGNEE

**Municipal Boundary Review** PO Box 1645, Madison WI 53701

Voice (608) 264-6102 Fax (608) 264-6104 Email: <a href="mailto:wimunicipalboundaryreview@wi.gov">wimunicipalboundaryreview@wi.gov</a> Web: <a href="http://doa.wi.gov/municipalboundaryreview">http://doa.wi.gov/municipalboundaryreview</a>

January 04, 2023

PETITION FILE NO. 14548

ALYSSA WALFORD, CLERK CITY OF SHEBOYGAN FALLS PO BOX 186 SHEBOYGAN FALLS, WI 53085-0186 JEANETTE MEYER, CLERK TOWN OF SHEBOYGAN FALLS W3860 COUNTY ROAD O SHEBOYGAN FALLS, WI 53085-0046

Subject: MYERS TOMLINSON LIVING TRUST ET AL ANNEXATION

The proposed annexation submitted to our office on December 14, 2022, has been reviewed and found to be in the public interest. In determining whether an annexation is in the public interest, s. 66.0217 (6), Wis. Stats. requires the Department to examine "[t]he shape of the proposed annexation and the homogeneity of the territory with the annexing village or city...." so as, to ensure the resulting boundaries are rational and compact. The statute also requires the Department to consider whether the annexing city or village can provide needed municipal services to the territory. The subject petition is for territory that is reasonably shaped and contiguous to the City of Sheboygan Falls, which is able to provide needed municipal services.

Note: It appears that the adjoining street name is shown incorrectly on the map of parcel 59026388032; please verify and revise as needed.

The Department reminds clerks of annexing municipalities of the requirements of s. 66.0217 (9)(a), Wis. Stats., which states:

"The clerk of a city or village which has annexed shall file immediately with the secretary of administration a certified copy of the ordinance, certificate and plat, and shall send one copy to each company that provides any utility service in the area that is annexed. The clerk shall record the ordinance with the register of deeds and file a signed copy of the ordinance with the clerk of any affected school district..."

State and federal aids based on population and equalized value may be significantly affected through failure to file with the Department of Administration. Please file a copy of your annexing ordinance, including a statement certifying the population of the annexed territory. **Please include your MBR number 14548 with your ordinance.** Ordinance filing checklist available at <a href="http://mds.wi.gov/">http://mds.wi.gov/</a>, click on "Help on How to Submit Municipal Records". Email scanned copy of required materials (color scan maps with color) to <a href="mailto:mds.wi.gov">mds.wi.gov</a> or mail to: Wisconsin Department of Administration, Municipal Boundary Review, PO Box 1645, Madison WI 53701-1645.

The petition file is available for viewing at: <a href="http://mds.wi.gov/View/Petition?ID=2622">http://mds.wi.gov/View/Petition?ID=2622</a>
Please call me at (608) 264-6102, should you have any questions concerning this annexation review.

Sincerely,

Erich Schmidtke, Municipal Boundary Review

Shout Lee

cc: petitioner