## PETITION OF ELECTORS AND PROPERTY OWNERS FOR UNANIMOUS DIRECT ANNEXATION UNDER §66.0217(2), WIS. STATS.

We, the undersigned, constituting all the owners of the real property in the below described territory in the Town of Oconomowoc, Waukesha County, Wisconsin, lying contiguous to the Village of Oconomowoc Lake, respectfully petition the Village Board of the Village of Oconomowoc Lake, to annex to the Village of Oconomowoc Lake, Waukesha County, Wisconsin, the following territory:

The territory comprising this legal description is shown on the attached scale map as Exhibit A.

The population of this territory is zero (0).

Michael Bickler Sr., Village President

ATTEST:

Messa Surles 12/19/2022
Theresa Sayles, Village Clerk

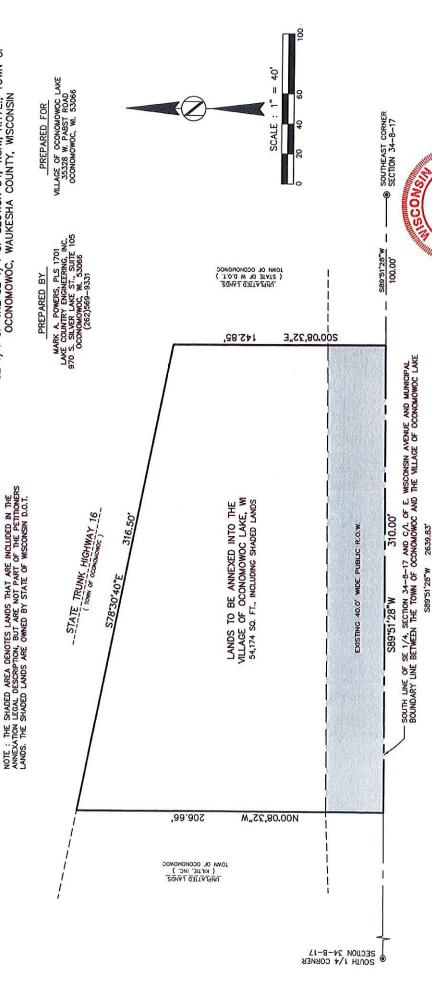
## EXHIBIT A Legal Description of Territory

Being a part of Lot 1 of C.S.M. No. 4358 and a part of the SE 1/4 of the SE 1/4 of Section 34, T8N, RI 7E, Town of Oconomowoc, Waukesha County, Wisconsin, more fully described as follows:

Commencing at the Southeast corner of said Section 34; thence S89°51'28"W, along the South line of said SE 1/4, 100.00 feet to the point of beginning of the following described lands; thence S89°51'28"W, continuing along said South line; 310.00 feet to a point; thence N00 ° 08'32"W, 206.66 feet to the southerly right-of-way line of S.T.H. 16; thence S78°30'40"E, along said southerly line, 316.50 feet to a point; thence S00° 08'32"E, 142.85 feet to the place of beginning. Said lands containing 54,174 sq. ft.

## ANNEXATION MAP

BEING A PART OF LOT 1 OF C.S.M. NO. 4358 AND PART OF THE SE 1/4 OF THE SE 1/4 OF SECTION 34, T.8N., R.17E., TOWN OF OCONOMOWOC, WAUKESHA COUNTY, WISCONSIN



## SUGGESTED ANNEXATION LEGAL DESCRIPTION

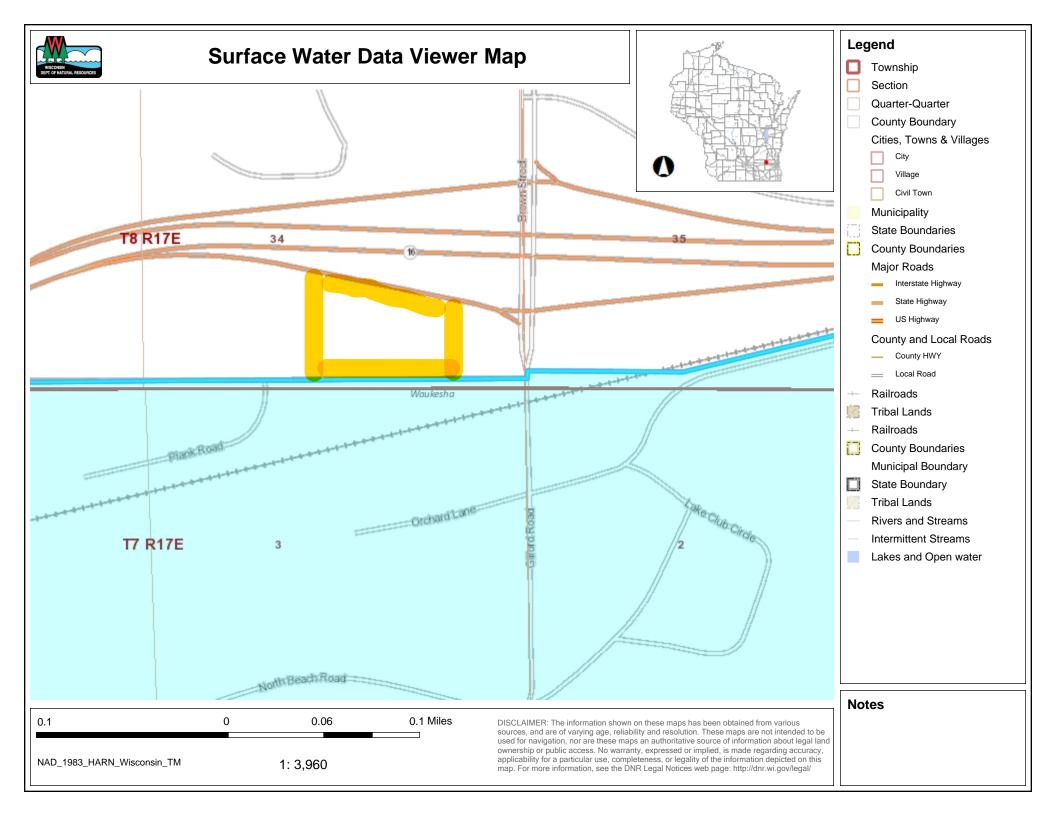
Being a part of Lot 1 of C.S.M. No. 4358 and a part of the SE 1/4 of the SE 1/4 of Section 34, T8N, R17E, Town of Oconomowoc, Waukesha County, Wisconsin, more fully described as follows:


Commercing at the Southeast corner of said Section 34; thence S89°5128"W, along the South line of said SE 1/4, 100.00 feet to the point of beginning of the following described lands; thence S89°5128"W, continuing along said South line; 310.00 feet to a point; thence NO0°08732"W, 206.66 feet to the southerly night-of-way line of S.T.H. 16; thence S78°30'40"E, along said southerly line, 316.50 feet to a point; thence S00°0832"E, 142.85 feet to the place of beginning. Said lands containing 54,174 sq. ft.

December 14,2022

muning

MARK A. POWERS S-1701







TONY EVERS
GOVERNOR
KATHY BLUMENFELD
SECRETARY-DESIGNEE

**Municipal Boundary Review** PO Box 1645, Madison WI 53701

Voice (608) 264-6102 Fax (608) 264-6104 Email: <a href="mailto:wimunicipalboundaryreview@wi.gov">wimunicipalboundaryreview@wi.gov</a> Web: <a href="mailto:http://doa.wi.gov/municipalboundaryreview">http://doa.wi.gov/municipalboundaryreview</a>

February 07, 2023

PETITION FILE NO. 14560

THERESA J. SAYLES, CLERK VILLAGE OF OCONOMOWOC LAKE 35328 W PABST RD OCONOMOWOC, WI 53066-4579 LORI OPITZ, CLERK TOWN OF OCONOMOWOC W359 N6812 BROWN ST OCONOMOWOC, WI 53066-1108

Subject: VILLAGE OF OCONOMOWOC LAKE ANNEXATION

The proposed annexation submitted to our office on January 19, 2023, has been reviewed and found to be in the public interest. In determining whether an annexation is in the public interest, s. 66.0217 (6), Wis. Stats. requires the Department to examine "[t]he shape of the proposed annexation and the homogeneity of the territory with the annexing village or city...." so as, to ensure the resulting boundaries are rational and compact. The statute also requires the Department to consider whether the annexing city or village can provide needed municipal services to the territory. The subject petition is for territory that is reasonably shaped and contiguous to the Village of Oconomowoc Lake which is able to provide needed municipal services.

The Department reminds clerks of annexing municipalities of the requirements of s. 66.0217 (9)(a), Wis. Stats., which states:

"The clerk of a city or village which has annexed shall file immediately with the secretary of administration a certified copy of the ordinance, certificate and plat, and shall send one copy to each company that provides any utility service in the area that is annexed. The clerk shall record the ordinance with the register of deeds and file a signed copy of the ordinance with the clerk of any affected school district..."

State and federal aids based on population and equalized value may be significantly affected through failure to file with the Department of Administration. Please file a copy of your annexing ordinance, including a statement certifying the population of the annexed territory. **Please include your MBR number 14560 with your ordinance.** Ordinance filing checklist available at <a href="http://mds.wi.gov/">http://mds.wi.gov/</a>, click on "Help on How to Submit Municipal Records". Email scanned copy of required materials (color scan maps with color) to <a href="mds.wi.gov">mds.wi.gov</a> or mail to: Wisconsin Department of Administration, Municipal Boundary Review, PO Box 1645, Madison WI 53701-1645.

The petition file is available for viewing at: <a href="http://mds.wi.gov/View/Petition?ID=2634">http://mds.wi.gov/View/Petition?ID=2634</a>
Please call me at (608) 264-6102, should you have any questions concerning this annexation review.

Sincerely,

Erich Schmidtke, Municipal Boundary Review

cc: petitioner