Request for Annexation Review

Wisconsin Department of Administration

WI Dept. of Administration Municipal Boundary Review PO Box 1645, Madison WI 53701 608-264-6102

wimunicipalboundaryreview@wi.gov https://doa.wi.gov/municipalboundaryreview

Online Submittal and Payment: Instead of this form go to https://appengine.egov.com/apps/wi/dir/annexation
This will speed up the process by eliminating the time it used to take to mail the check to us.

Petitioner Information

Name: Jill Swanson

Phone: 847-208-6308

Email: jill@fastcooling.com

RECEIVED

January 24, 2023

Municipal Boundary Review Wisconsin Dept. of Admin.

Contact Information if different than petitioner:

Representative's Name: Jill Swanson

Phone: 847-208-6308

E-mail: jill@fastcooling.com

- 1. Town(s) where property is located: Town of Rhine
- 2. Petitioned City or Village: Village of Elkhart Lake
- 3. County where property is located: Sheboygan
- 4. Population of the territory to be annexed: 3
- 5. Area (in acres) of the territory to be annexed: 40
- 6. Tax parcel number(s) of territory to be annexed (if the territory is part or all of an existing parcel): 59018257700

Include these required items with this form:

- 1. Legal Description meeting the requirements of s.66.0217 (1) (c) [see attached annexation guide]
- 2. Map meeting the requirements of s. 66.0217 (1) (g) [see attached annexation guide]
- 3. Signed Petition or Notice of Intent to Circulate [see attached annexation guide]
- 4. Check or money order covering review fee [see next page for fee calculation]

(November 2022)

Annexation Review Fee Schedule

A Guide for Calculating the Fee Required by ss.16.53 (4) and 66.0217, Wis. Stats.

Required Fees

There is an initial filing fee and a variable review fee

\$350 Initial Filing Fee (required with the first submittal of all petitions) \$200 - 2 acres or less

\$350 - 2.01 acres or more

Review Fee (required with all annexation submittals except those that consist ONLY of road right-of-\$800

\$200 - 2 acres or less

\$600 - 2.01 to 10 acres

\$800 - 10.01 to 50 acres

\$1,000 - 50.01 to 100 acres

\$1,400 - 100.01 to 200 acres

\$2,000 - 200.01 to 500 acres

\$4,000 - Over 500 acres

\$1150 TOTAL FEE DUE (Add the Filing Fee to the Review Fee)

Include check or money order, payable to: Department of Administration

DON'T attach the check with staples, tape, ...

THE DEPARTMENT WILL NOT PROCESS AN ANNEXATION PETITION THAT IS NOT ACCOMPANIED BY THE REQUIRED FEE.

THE DEPARTMENT'S 20-DAY STATUTORY REVIEW PERIOD COMMENCES UPON RECEIPT OF THE PETITION AND REVIEW FEE

Date fee & form received: 124-23	
Date lee a lollil received. 7 a 7 a 7	
Payer: Cleveland State Bank	Check Number:
	244279
	Check Date: 1-10-23
	Check Date. 770 05
	Amount: \$ //5 0 \

PETITION FOR DIRECT ANNEXATION BY UNANIMOUS APPROVAL

TO: The Honorable Village Board of the Village of Elkhart Lake

c/o Village Clerk

40 Pine Street PO Box 143 Elkhart Lake, WI 53020

Fast Forty LLC ("Petitioner") hereby respectfully petitions the Village Board of the Village of Elkhart Lake, Sheboygan County, Wisconsin, pursuant to §66.0217(2) of the Wisconsin Statutes, for the direct annexation to the Village of Elkhart Lake, Sheboygan County, Wisconsin (the "Village"), and the detachment from the Town of Rhine, Sheboygan County, Wisconsin (the "Town"), of the territory described below in Paragraph 6 (the "Territory").

In support of this petition, the Petitioner alleges and represents the following:

- 1. The Petitioner is the sole owner of all the land within the Territory.
- 2. There are 3 electors residing in the Territory.
- 3. The population of the Territory is three.
- 4. The purpose of this petition for direct annexation of the Territory to the Village is to obtain the benefits to be derived from owning land located within the limits of the Village, including, but not limited to, having Petitioner's property receive municipal services (e.g. water and sewer) within the same municipality. The Petitioner believes it to be in its own best interests and the best interests of the affected communities to have the Territory annexed to the Village.
 - 5. The Territory is contiguous to the Village.
 - 6. The legal description of the Territory is as follows:

The Northwest 1/4 of the Southwest 1/4 of Section 28, T16N, R21E, Town of Rhine, Sheboygan County, Wisconsin described as follows:

BEGINNING at the West Quarter Corner of said Section 28; thence N89°52'29"E 1303.53 feet along the North line of the Northwest 1/4 of the Southwest 1/4 of said section 28; thence S00°33'26"E 1312.65 feet along the East line of the Northwest 1/4 of the Southwest 1/4 of said Section 28; thence S89°49'36"W 1301.70 feet along the South line of the Northwest 1/4 of the Southwest 1/4 of said Section 28; thence N00°38'12"W 1313.76 feet along the West line of the Northwest 1/4 of the Southwest 1/4 of said Section 28 to the point of beginning.

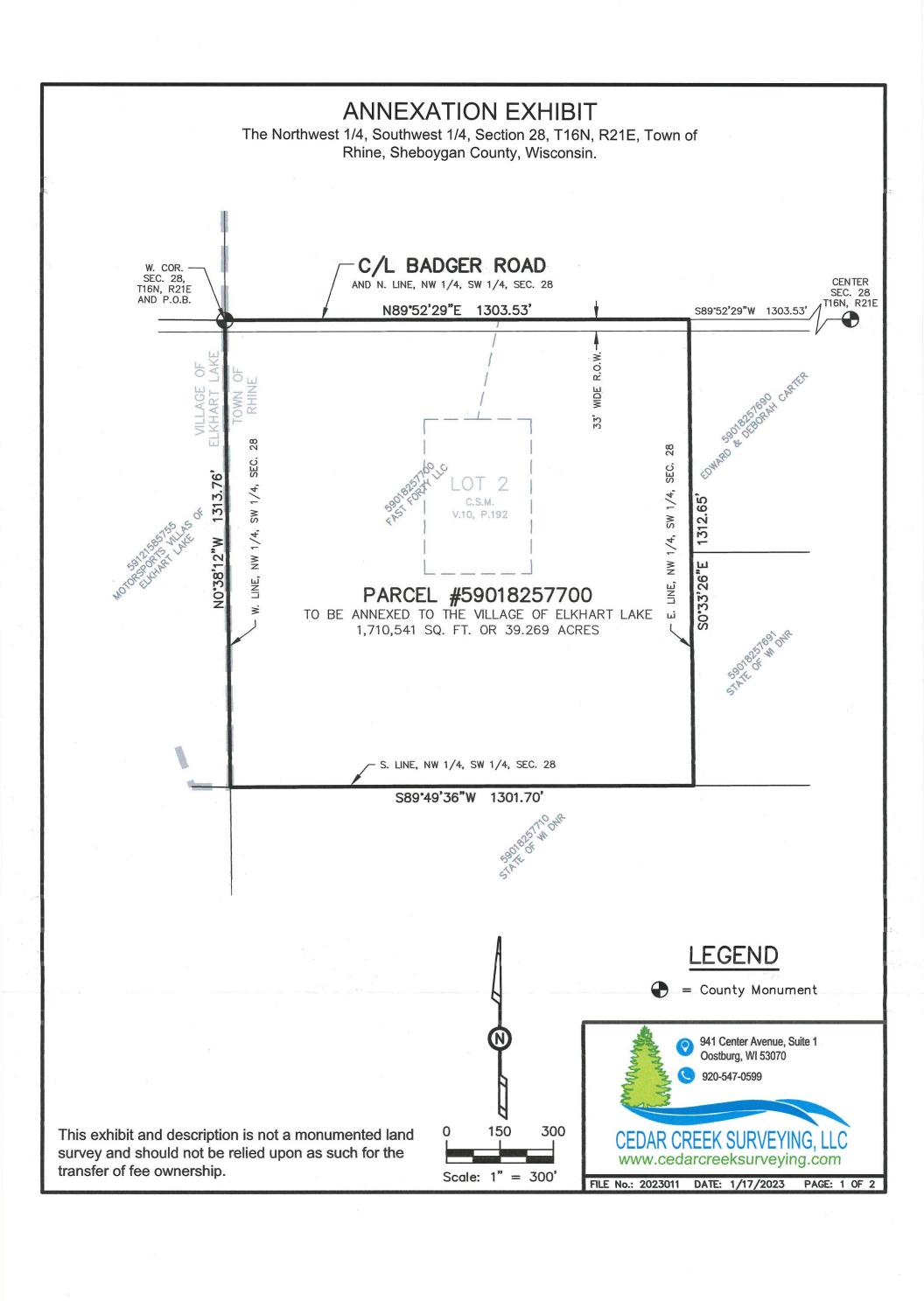
Tax Parcel No.: 59018257700

Said parcel contains 1,710,541 sq. ft (39.269 acres), more or less.

- 7. Attached to this Petition as <u>Exhibit A</u> is a scale map which reasonably shows the boundaries of the Territory.
- 8. Pursuant to §66.0217(8) of the Wisconsin Statutes, Petitioner hereby requests that the Territory be given a temporary zoning classification of Agricultural Holding under the Village zoning code until such time as a permanent zoning classification for the Territory can be applied for by Petitioner and approved by the Village.
 - 10. The filing of this Petition was duly authorized by the undersigned.

FAST FORTY LLC
By: Que Suxano
Print Name: Jill Swanson
Title: Owner
Date: 01/10/2023
ELECTOR
By: Michael Lienau
Print Name: Michael Lienau
Title: Elector
Date: 1/10/2023
ELECTOR
By: <u>Carmen Lienau</u>
Print Name: Carmen Lienau
Title: Elector
Date: 1/10/2023

ELECTOR
By: <u>Foshua Lienau</u>
Print Name: Joshua Lienau
Title: Elector
Date: 1/10/2023



ANNEXATION EXHIBIT

The Northwest 1/4, Southwest 1/4, Section 28, T16N, R21E, Town of Rhine, Sheboygan County, Wisconsin.

Legal Description of Parcel #59018257700 to be Annexed to he Village of Elkhart Lake:

The Northwest 1/4 of the Southwest 1/4 of Section 28, T16N, R21E, Town of Rhine, Sheboygan County, Wisconsin described as follows:

BEGINNING at the West Quarter Corner of said Section 28; thence N89°52'29"E 1303.53 feet along the North line of the Northwest 1/4 of the Southwest 1/4 of said section 28; thence S00°33'26"E 1312.65 feet along the East line of the Northwest 1/4 of the Southwest 1/4 of said Section 28; thence S89°49'36"W 1301.70 feet along the South line of the Northwest 1/4 of the Southwest 1/4 of said Section 28; thence N00°38'12"W 1313.76 feet along the West line of the Northwest 1/4 of the Southwest 1/4 of said Section 28 to the point of beginning.

This parcel contains 1,710,541 square feet or 39.269 acres.



PETITION # 14564

REAL PROPERTY LISTERS ANNEXATION REVIEW

1. Territory to be annexed:	From Town of:	To City Village of:
NW/SW Sec 28	Rhinz	To City Village of: Elk hart Lake
2. Checklist: (Y) Yes; (N) No; (NA) N	Not applicable; (NC) Not checked	
Location and Position		
(1) Location description by government	ment lot, recorded private claim, 1/4 - 1/4 section	on, section, township, range and county
(2) Contiguous with existing village	c/city boundaries	
(3) Creates an island area in Towns	ship (completely surrounded by city)	
(4) Creates an island area in City (c	completely surrounded by town)	
Petition and Map Information	<u>on</u>	
(1) Identify owner(s) of annexed la	nd	
(2) Identify parcel ID numbers incl	uded in annexation.	
(3) Identify parcel ID numbers being	ng split by annexation	
(4) North arrow		
Y (5) Graphic Scale		
(6) Streets and Highways shown an	nd identified	
Y (7) Legend		
(8) Total area/acreage of annexation	n	
3. Other relevant information and com		
- There was a CSA	1 done for part of t	his Parcel and then
removed at som. Thatremoval.	e point. Found noth	ing recorded concerning
- Apra Maps out to :	39.269 acres	
Prepared by: Kunt Eig		PROMPTLY to:
Title: Land Des	Municipal Boundary PO Box 1645	ary Review
Date: (/27/2)		01

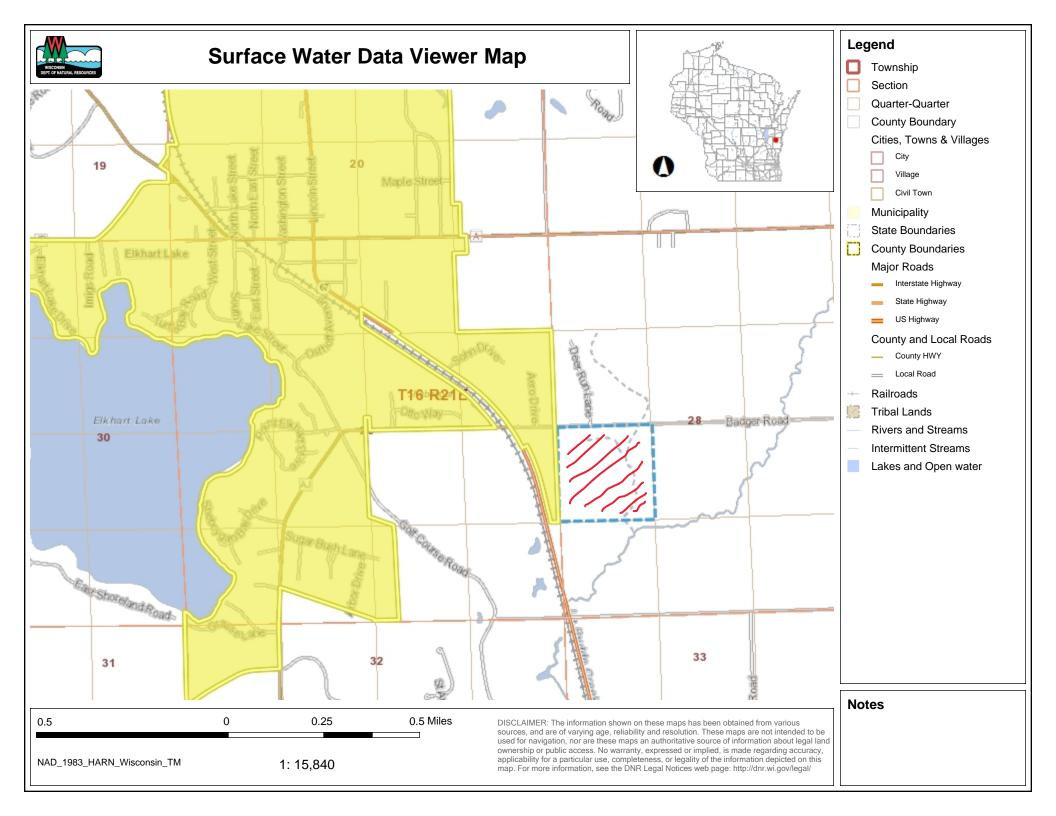
Annexation Review Questionnaire

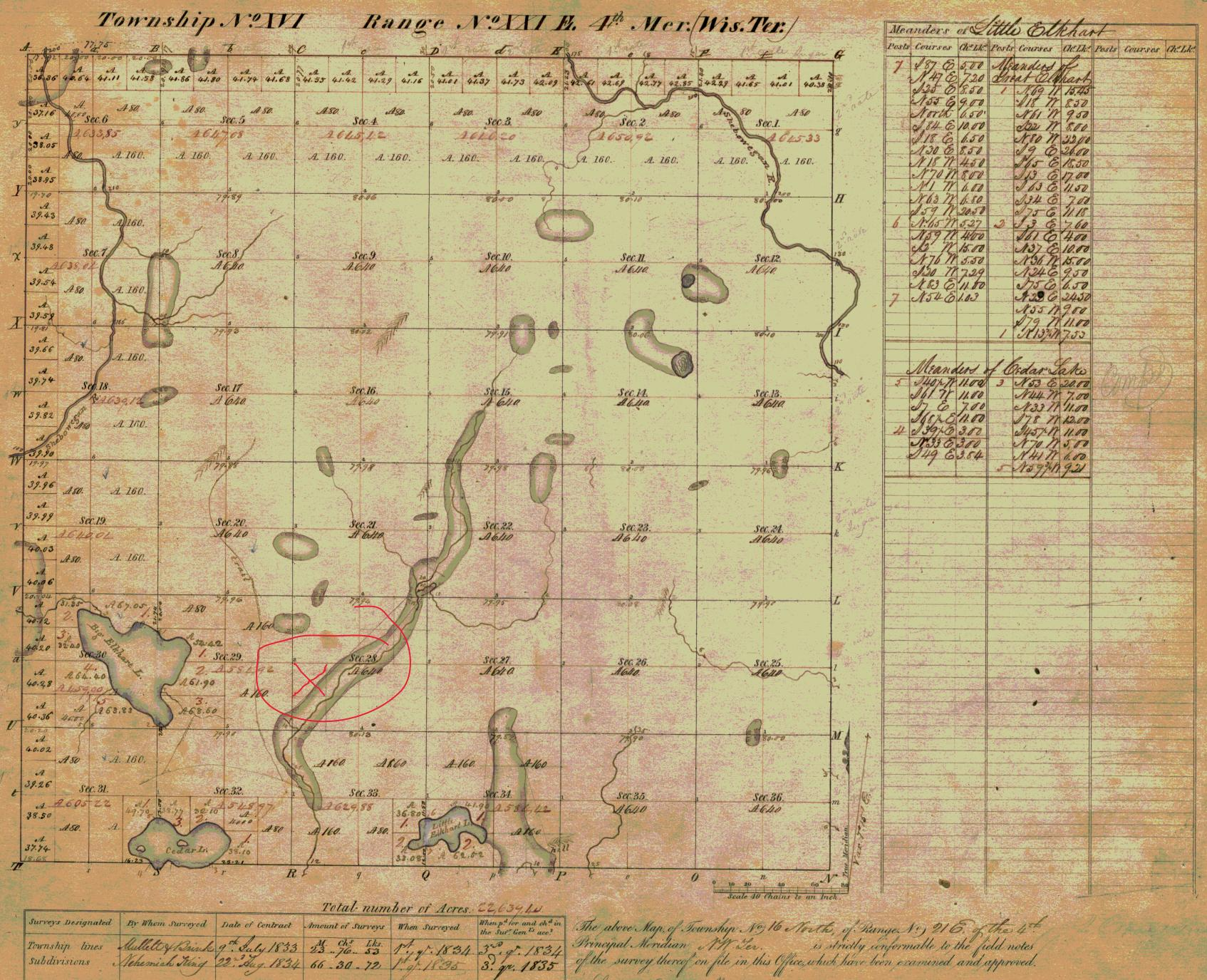
Wisconsin Department of Administration

WI Dept. of Administration
Municipal Boundary Review
PO Box 1645
Madison WI 53701
608-264-6102 Fax: 608-264-6104
wimunicipalboundaryreview@wi.gov
http://doa.wi.gov/municipalboundaryreview

Petitioner: Swanson			Petition Number: 14564		
1. Territory to be annexed: From TOWN OF RHINE		To VILLAGE OF ELKHART LAKE			
2. Area (Acres): 40					
3. Pick one: ☐ Property Tax	r Payments		OR ☐ Boundary Agreement		
a. Annual town property tax on territory to be annexed: \$_527.97		a. Title of boundary agreement			
			b. Year adopted		
b. Total that will be paid to Town			c. Participating jurisdictions		
(annual tax multiplied by 5 years): $2,639.85$			d. Statutory authority (pick one)		
c. Paid by: ☐ Petitioner ☐			□ s.66.0307 □ s.66.0225 □ s.66.0301		
□ Other:					
4. Resident Population:	Electors: 3 Tota	al:	3		
5. Approximate present land	l use of territory:				
Residential: <u>20</u> %	Recreational:%	Co	mmercial:% Industrial:%		
Undeveloped: 80 %					
6. If territory is undeveloped,					
Residential: 50_%	Recreational:%	Co	mmercial: 50% Industrial:%		
Other:%					
Comments:					
7. Has a □ preliminary or □	final plat been submitted to	the P	lan Commission: ☐ Yes 🔀 No		
Plat Name:					
8. What is the nature of land	d use adjacent to this territo	ory in	the city or village?		
	1 Iresidential				
In the town?: Reside	ntial / Undevelo	rec)		
9. What are the basic service	ce needs that precipitated th	ne rec	quest for annexation?		
🔀 Sanitary sewer	∠ Water supply		Storm sewers		
□ Police/Fire protection	n □ EMS	5	Zoning		
Other					

10. Is the city/villag	ge or town o	apable of prov	iding needed ut	ility services?	
City/Village	Yes Yes	□ No	Town	□ Yes	, ⊠ No
If yes, approx	ximate time	table for provid	ing service:	City/Village	e Town
	Sanita	ry Sewers imm	ediately	₽	
		e in number of	-	Typear	
	<u>Water</u>	Supply immed	iately	125	
	or, wri	te in number of	years.	jy.ear	
expenditures (i.e	e. treatment	plant expansi	on, new lift statio	ons, intercepto	oposed for annexation require capital or sewers, wells, water storage facilities)?
		the anticipated	d improvements	and their prob	bable costs: a lift Station costing \$500,000
11. Planning & Zor	_				
a. Do you have	·	·	, ,		☑ Yes □ No
Is this annexa	ation consis	tent with your o	comprehensive _l	plan? ⊅	⊠ Yes □ No
b. How is the annexation territory now zoned? Conservancy & Residential					
c. How will the land be zoned and used if annexed? Residential & Commercial					
12. Elections: ☐ New ward or ☑ Existing ward? Will the annexation create a new ward or join an existing ward? For more information, please contact the Wisconsin Election Commission at (608) 266-8005, elections@wi.gov or see their annexation checklist here: http://elections.wi.gov/forms/el-100					
13. Other relevant	information	and comment	s bearing upon	the public inte	erest in the annexation:
Prepared by: □	Town 🗆	City ⊠ Vill	age	Please	e RETURN PROMPTLY to:
Name: Jo	SSICO	Reilly		wimun	<u>nicipalboundaryreview@wi.gov</u>
Email: 🦒 🤇 e	allyDe	Ikhartla	akewi-gov	Munici	ipal Boundary Review
Phone: 92	0-876	9193			ox 1645, Madison WI 53701
Date: 2	6/23			Fax: (6	608) 264-6104
(March 2018					





Surveyor General's Office. Cincinnati September 14th. 1835

Most Latthe Sper " Gen!



TONY EVERS
GOVERNOR
KATHY BLUMENFELD
SECRETARY-DESIGNEE

Municipal Boundary Review PO Box 1645, Madison WI 53701

Voice (608) 264-6102 Fax (608) 264-6104 Email: <u>wimunicipalboundaryreview@wi.gov</u> Web: <u>http://doa.wi.gov/municipalboundaryreview</u>

February 13, 2023

PETITION FILE NO. 14564

JESSICA REILLY, CLERK VILLAGE OF ELKHART LAKE PO BOX 143 ELKHART LAKE, WI 53020-0143 LEXANN HOOGSTRA, CLERK TOWN OF RHINE W5250 COUNTY RD FF ELKHART LAKE, WI 53020-2020

Subject: SWANSON ANNEXATION

The proposed annexation submitted to our office on January 24, 2023, has been reviewed and found to be in the public interest. In determining whether an annexation is in the public interest, s. 66.0217 (6), Wis. Stats. requires the Department to examine "[t]he shape of the proposed annexation and the homogeneity of the territory with the annexing village or city...." so as, to ensure the resulting boundaries are rational and compact. The statute also requires the Department to consider whether the annexing city or village can provide needed municipal services to the territory. The subject petition is for territory that is reasonably shaped and contiguous to the Village of Elkhart Lake, which is able to provide needed municipal services.

The Department reminds clerks of annexing municipalities of the requirements of s. 66.0217 (9)(a), Wis. Stats., which states:

"The clerk of a city or village which has annexed shall file immediately with the secretary of administration a certified copy of the ordinance, certificate and plat, and shall send one copy to each company that provides any utility service in the area that is annexed. The clerk shall record the ordinance with the register of deeds and file a signed copy of the ordinance with the clerk of any affected school district..."

State and federal aids based on population and equalized value may be significantly affected through failure to file with the Department of Administration. Please file a copy of your annexing ordinance, including a statement certifying the population of the annexed territory. **Please include your MBR number 14564 with your ordinance.** Ordinance filing checklist available at http://mds.wi.gov/, click on "Help on How to Submit Municipal Records". Email scanned copy of required materials (color scan maps with color) to mds.gov or mail to: Wisconsin Department of Administration, Municipal Boundary Review, PO Box 1645, Madison WI 53701-1645.

The petition file is available for viewing at: http://mds.wi.gov/View/Petition?ID=2638
Please call me at (608) 264-6102, should you have any questions concerning this annexation review.

Sincerely,

Erich Schmidtke, Municipal Boundary Review

cc: petitioner