Request for Annexation Review

Wisconsin Department of Administration

WI Dept. of Administration Municipal Boundary Review PO Box 1645, Madison WI 53701 608-264-6102 wimunicipalboundaryreview@wi.gov https://doa.wi.gov/municipalboundaryreview

RECEIVED

Municipal Boundary Review

Wisconsin Dept. of Admin.

April 26, 2023

Petitioner Information

Name: Bradley & Danita Trewyn

Phone: 608 290 0620

Email:

Contact Information if different than petitioner:

Representative's Name: Jeff Garde

Phone: 608 752 0575

E-mail:jgarde@combssurvey.com

- 1. Town(s) where property is located: Town of Turtle
- 2. Petitioned City or Village: City of Beloit

3. County where property is located: Rock County

4. Population of the territory to be annexed: 2

5. Area (in acres) of the territory to be annexed: 20.57 acres

6. Tax parcel number(s) of territory to be annexed (if the territory is part or all of an existing parcel):

6-19-177A.1 and 6-19-177A.2.

Include these required items with this form:

1. Legal Description meeting the requirements of s.66.0217 (1) (c) [see attached annexation guide]

2. Map meeting the requirements of s. 66.0217 (1) (g) [see attached annexation guide]

3. Signed Petition or Notice of Intent to Circulate [see attached annexation guide]

4. Check or money order covering review fee [see next page for fee calculation]

(2021)

ANNEXATION SUBMITTAL GUIDE

s. 66.0217 (5) THE PETITION

State the purpose of the petition:	-Direct annexation by unanimous approval; OR -Direct annexation by one-half approval; OR -Annexation by referendum.
Petition must be signed by:	-All owners and electors, if by unanimous approval. -See <u>66.0217 (3) (a)</u> , if by one-half approval. -See <u>66.0217 (3) (b)</u> , if by referendum.

State the population of the land to be annexed.

[It is beneficial to include Parcel ID or Tax numbers, the parcel area, and identify the annexee (Town) and annexor (Village or City) in the petition.]

s. 66.0217 (1) (c) THE DESCRIPTION

The annexation petition must include a legal description of the land to be annexed. The land must be described by reference to the government lot, private claim, quarter-section, section, town and range in which the land lies. The land must be further described by metes and bounds commencing from a monumented corner of the section or quarter-section, or the monumented end of a private claim or federal reservation, in which the land lies; OR

L If the land is wholly and entirely within a lot or lots, or all of a block or blocks of a recorded subdivision plat or certified survey map, it must be described by reference to the lot (s) and/or block (s) therein, along with the name of the plat or the number, volume, page, and County of the certified survey map.

The land may NOT be described only by: -Aliquot part;

-Reference to any other document (plat of survey, deed, etc.);-Exception or Inclusion;-Parcel ID or tax number.

s. 66.0217 (1) (g) THE MAP

The map shall be an *accurate reflection* of the legal description of the parcel being annexed. As such, it must show: -A tie line from the parcel to the monumented corner of the section or quarter-section, or the monumented end of a private claim or federal reservation, in which the parcel lies. The corner and monument must be identified. -Bearings and distances along all parcel boundaries as described.

-All adjoiners as referenced in the description.

The map must include a graphic scale.

The map must show and identify the existing municipal boundary, in relation to the parcel being annexed.

[It is beneficial to include a North arrow, and identify adjacent streets and parcels on the map.]

s. 66.0217 FILING

The petition must be filed with the Clerk of the annexing City or Village and with the Clerk of the Town in which the land is located.

If the annexation is by one-half approval, or by referendum, the petitioner must post notice of the proposed annexation as required by <u>s. 66.0217 (4).</u>

Annexation Review Fee Schedule

A Guide for Calculating the Fee Required by ss.16.53 (4) and 66.0217, Wis. Stats.

Required Fees

There is an initial filing fee and a variable review fee

- \$<u>350</u> Initial Filing Fee (required with the first submittal of all petitions)
 \$200 2 acres or less
 \$350 2.01 acres or more
- \$800 Review Fee (required with all annexation submittals except those that consist ONLY of road right-of-way)
 - 200 2 acres or less 600 - 2.01 to 10 acres 800 - 10.01 to 50 acres 1,000 - 50.01 to 100 acres 1,400 - 100.01 to 200 acres 2,000 - 200.01 to 500 acres4,000 - Over 500 acres
- \$1150 TOTAL FEE DUE (Add the Filing Fee to the Review Fee)

Include check or money order, payable to: Department of Administration					
DON'T attach the check with staples, tape,					
THE DEPARTMENT WILL NOT PROCESS AN ANNEXATION PETITION THAT IS NOT ACCOMPANIED BY THE REQUIRED FEE.					
THE DEPARTMENT'S 20-DAY STATUTORY REVIEW PERIOD					
COMMENCES UPON RECEIPT OF THE PETITION AND REVIEW FEE					
Date fee & form received: <u>4-26-2</u> Payer: <u>Bradley & Danita Trewyn</u> Check Number: <u>4597</u>					
Payer: Bradley & Danita Trewyn Check Number: 4577					
Payer: Bradley & Danita Trewyn Check Number: 457/ Check Date: 4-2/-23					
Amount- <u>8/1/3/,0</u> 0					

UNANIMOUS PETITION FOR ANNEXATION

This petition is made for the purpose of annexing by unanimous approval to the City of Beloit, Rock County, Wisconsin, by detaching from the Town of Turtle, Rock County, Wisconsin, the following described territory:

PART OF THE NE ¼ OF THE NW ¼ OF SECTION 22, PART OF THE SE ¼ OF THE SW ¼ AND PART OF THE NE ¼ OF THE SW ¼ OF SECTION 15, T.1N., R.13E., OF THE 4TH P.M., TOWN OF TURTLE, ROCK COUNTY, WISCONSIN. INCLUDING LOT 1 OF A CERTIFIED SURVEY MAP RECORDED IN VOLUME 17, PAGE 117 OF CERTIFIED SURVEY MAPS OF ROCK COUNTY, WISCONSIN, AS DOCUMENT NO. 1222656.

DESCRIBED AS FOLLOWS: Commencing at the South ¼ Corner of said Section 15; thence N0°35'20"E 345.23 feet to the NE Corner of Lot 1 of a Certified Survey Map recorded in Volume 1, Page 148, also being at the place of beginning for the land to be herein described; thence S62°20'16"W 607.30 feet to the NW Corner of Lot 4 of said Certified Survey Map (Vol. 1, Pg. 148); thence N27°14'34"W 35.0 feet to the Centerline of E. County Road "X"; thence S62°40'16"W along said centerline, 160.21 feet; thence S27°35'34"E 33.0 feet to the South Line of E. County Road "X"; thence along said South Line along the following courses: S54°25'01"W 119.36 feet; thence S67°17'33"W 48.05 feet; thence S54°16'54"W 100.50 feet; thence S28°14'59"W 62.67 feet; thence S41°31'W 105.22 feet; thence S67°38'48"W 64.66 feet to the NE Line of Lot 1 of a Certified Survey Map recorded in Volume 15, Pages 212 thru 214 (also being the existing city limit line); thence N27°59'51"W along said NE Line, 86.60 feet to the most Northerly Corner of said Lot; thence N41°06'30"E 200.13 feet to a point on the North Line of C.T.H. "X"; thence N69°09'29"W 60.82 feet; thence N20°40'59"W 70.52 feet; thence N12°38'58"W 114.69 feet; thence N14°43'23"E 78.10 feet; thence along the South Line of Interstate "43" along the following courses: N40°11'27"E 125.28 feet; thence N32°22'54"E 215.03 feet; thence Northeasterly along a curve to the left, 234.48 feet, having a radius of 1235.92 feet and a chord bearing N37°48'48"E 234.13 feet; thence N32°22'42"E 199.99 feet; thence N32°36'13"E 274.73 feet; thence Northeasterly along a curve to the right, 477.54 feet, having a radius of 2217.83 feet and a chord bearing N45°39'44"E 476.61 feet; thence N53°00'29"E 164.82 feet to the NW Corner of Lot 2 of a Certified Survey Map recorded in Volume 36, Pages 376 thru 380; thence S0°26'42"W along the North-South Centerline of said Section, 709.56 feet to the North Line of said Lot 1 of said Certified Survey Map, Volume 17, Page 117; thence S89°25'34"E along said North Line, 1.37 feet to the NE Corner of said Lot; thence S0°38'40"W along the East Line of said Lot, 142.06 feet; thence S0°26'44"W continuing along said East Line and its Southerly extension 286.70 feet to the place of beginning.

Attached hereto and incorporated herein by reference is a map of the area to be annexed.


The undersigned, who are the owners of and electors in all of the above-described property, hereby petition the City Council of the City of Beloit, Rock County, Wisconsin, to accept the above-described property and to annex it to the City of Beloit. The area described above has two residents.

It is respectfully requested that the City Council accept this annexation by ordinance and as otherwise as may be required by state statute as promptly after receipt of this petition.

Name	Date	Elector (voting age individual)	Owner	Parcel No.	Acres
(1) Print Name: BRADLEY TREWYN Signature: Bradley Trewyn	,	yes	(yes)	6-19-177A.1 6-19-177A.2	20.57 ac
(2) Print Name Danita Trewyn Signature Danita Trewyn		yes	yes	6-19-177A.1 6-19-177A.2	20.57 ac
	-		-		

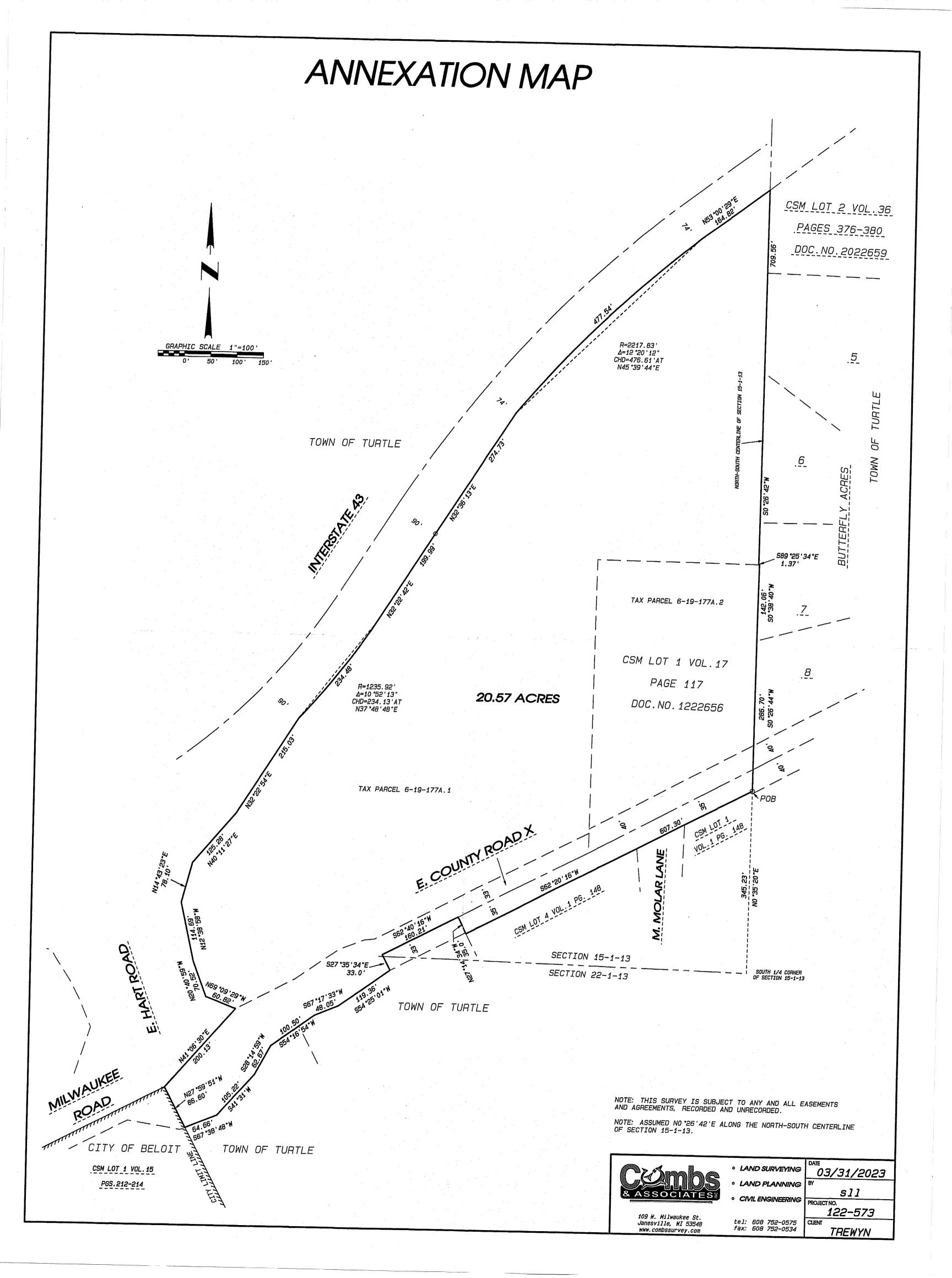
STATE OF WISCONSIN)ss. COUNTY OF ROCK) Personally came before me this <u>21St</u> day of <u>April</u>, 2023, the above named <u>Bradley & Danita</u> <u>Treuyn</u> o me known to be the persons who executed the foregoing

instrument and acknowledged the same.



ber anlaber

Notary Public, State of Wisconsin My Commission expires フ・タ・ころ




Annexation Review Questionnaire

Wisconsin Department of Administration

WI Dept. of Administration Municipal Boundary Review PO Box 1645 Madison WI 53701 608-264-6102 Fax: 608-264-6104 <u>wimunicipalboundaryreview@wi.gov</u> http://doa.wi.gov/municipalboundaryreview

Petitioner: Trewyn			Petition Number: 14588		
1. Territory to be annexed:	From TOWN OF TURTLE		To CITY OF BELOIT		
2. Area (Acres): 20, 57					
3. Pick one: 💢 Property Tax	Payments	0	OR D Boundary Agreement		
a. Annual town property tax on territory to be annexed:			a. Title of boundary agreement		
\$304.20			b. Year adopted		
b. Total that will be paid to Town		c. Participating jurisdictions			
(annual tax multiplied by 5	years): 1,821.00		d. Statutory authority (pick one)		
c. Paid by: 🛛 Petitioner 🕅	City D Village		□ s.66.0307 □ s.66.0225 □ s.66.0301		

Other:					
4. Resident Population:	Electors: Q To	otal:	2		
5. Approximate present land u	se of territory:				
Residential: 15 %	Recreational:	% Com	mercial:%	Industrial:	_%
Undeveloped: 85_%					
6. If territory is undeveloped, where the second se	hat is the anticipated us	se?			
Residential: 15 %	Recreational:	% Com	mercial: <u>85</u> %	Industrial:	_%
Other:%					
Comments:					_
7. Has a preliminary or D fin	al plat been submitted to	the Pla	n Commission: DY	es 🗆 No	
Plat Name: Annexo	tion map	tro	ject No. 12	22 - 573	_
8. What is the nature of land u	se adjacent to this territ	tory in th	e city or village?		
Inclustrial uses to u	rest - City of Beloit	Resi	dential to pay	+ - Town of TU	the
In the town?:					
9. What are the basic service needs that precipitated the request for annexation?					
Sanitary sewer	A Water supply	□ St	orm sewers		
Police/Fire protection	□ EMS	□ Zo	ning		
Other			1111 101		



10. Is the city/village or town capable of providing needed utility services? Yes City/Village 🗆 No Town □ Yes 🗆 No If yes, approximate timetable for providing service: City/Village Town Sanitary Sewers immediately 茵 0.5 years or, write in number of years. D.<u>5 yeurs</u> Water Supply immediately or, write in number of years.

Will provision of sanitary sewers and/or water supply to the territory proposed for annexation require capital expenditures (i.e. treatment plant expansion, new lift stations, interceptor sewers, wells, water storage facilities)?

- If yes, identify the nature of the anticipated improvements and their probable costs: 3250,000,000,000
- 11. Planning & Zoning:
 - a. Do you have a comprehensive plan for the City/Village/Town?
 - Is this annexation consistent with your comprehensive plan?
 - b. How is the annexation territory now zoned? Exclusive Agriculture and Agricultural Residential

 ∇

Yes

No


I No

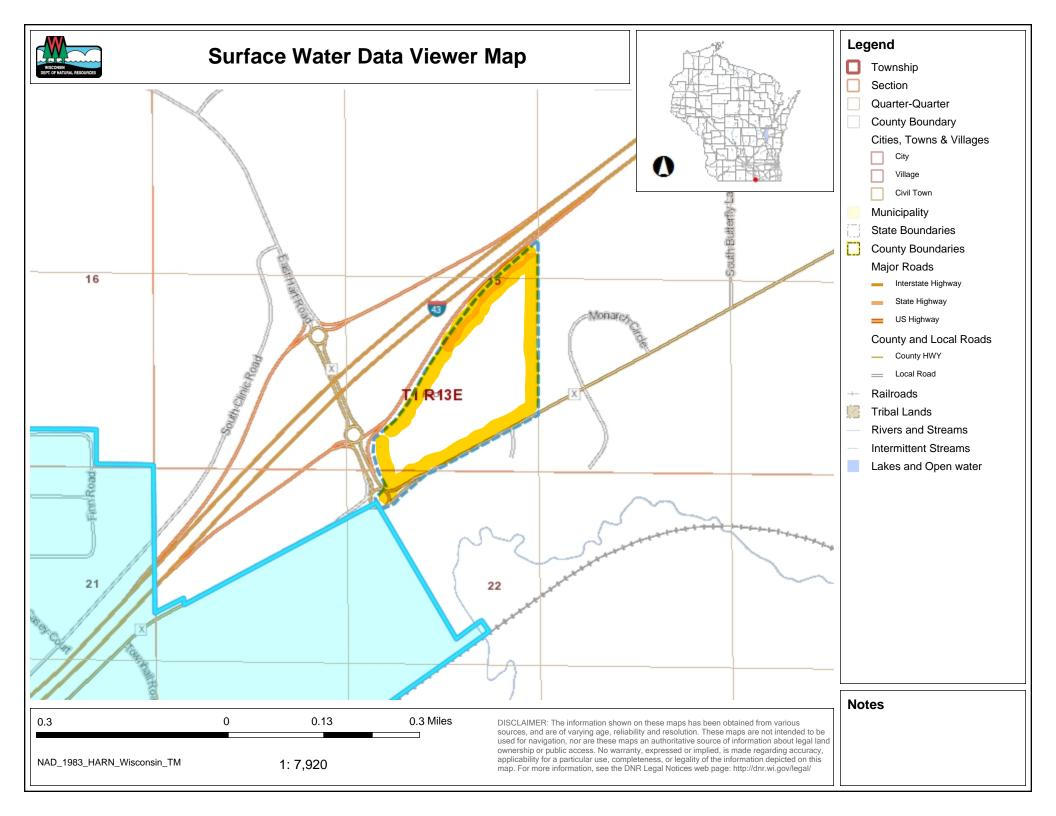
c. How will the land be zoned and used if annexed? Connercial and residential

12. Elections:
New ward or Existing ward? Will the annexation create a new ward or join an existing ward? For more information, please contact the Wisconsin Election Commission at (608) 266-8005, <u>elections@wi.gov</u> or see their annexation checklist here: <u>http://elections.wi.gov/forms/el-100</u>

13. Other relevant information and comments bearing upon the public interest in the annexation:

Prepared by:	□ Town 🛱 City □ Village	Please RETURN PROMPTLY to:
Name:	Hilden Rottmann	wimunicipalboundaryreview@wi.gov
Email:	Vottmannh@beloitwi .gov	Municipal Boundary Review
Phone:	608 -364 - 6708	PO Box 1645, Madison WI 53701
Date:	5/5/2003	Fax: (608) 264-6104





yon - 1- 13 to did eller. Township Nº 1, ___ Range Nº 13 East 4. Mer. Wis. Ter. Meanders of A 19.33 U B \$ Posts Courses CheLke. Posts Courses CheLke Posts Courses CheLke. 32.10 1 - X Sec.6 Sec.5 Sec.4. Sec.3. Sec. 2. Sec.1. A.650.90 A.674. 93 A.671. 72 :56 A. 160. 61.80 Y 15.13 80.21 80:24 80 28 79.65 Creek. 1 A. 160. Turtle 61.52 Sec. 7. Sec.9. Sec.10. Sec.II. Sec.12. A.604.04 A. 160. A 62.52 X. 16.13 80:28 0.00 80:25 79.74 A A. 160. 65.28 Sec.18. Sec.17 Sec.16. Sec.15. 10 Sec.14. Sec.13. A.612. A 160. A 66. 80 W. 16.88 79:50 .80.1 80.40 A. 160. A 66.32 Sec.19. Sec. 20. Sec. 21. Sec. 22. Sec.23. Sec. 24. 4.613.44 A. 160. 67.12 V 16.48 80:00 80.55 80.16 80.30 A. 160. 67.30 Sec. 30 Sec.29 Sec.28. Sec.27. Sec. 26. Sec.25. A. 160. 18.00 79.25 80 40 2-36.50 A. 160. A 37.50 Sec.32. Sec.33. Sec.34. Sec. 36. Sec.35. A. 160. S Scale 40 Chains to an Inch Total number of Acres. 23,108.69 The above Map of Township No 1. North of Range No 13 6. of the 14. Brincipal Meridian Miseonsin Les. is strictly conformable to the field notes of the survey thereof on file in this Office, which have been examined and approved. Surveys Designated When pa for and cha in the Sur! Gen is acc? By Whom Surveyed Date of Contract Amount of Surveys When Surveyed Mulletty Brink 17. Ang. 1835 18. 91" 61 Deson you 7" Jang. 1836 60. 04. 04 N. Exm Township lines 4. g. 1835 2. g. 1836 2: gt. 1836 Subdivisions 3 gr. South Roundary Lucius Lyon . 6.00.00 3. 9. 1833 Surveyor General's Office. Gincinnati, Lang. 19. 1837 Alor Jur Gen!

13



TONY EVERS GOVERNOR KATHY BLUMENFELD SECRETARY Municipal Boundary Review PO Box 1645, Madison WI 53701 Voice (608) 264-6102 Fax (608) 264-6104 Email: wimunicipalboundaryreview@wi.gov Web: http://doa.wi.gov/municipalboundaryreview

PETITION FILE NO. 14588

May 16, 2023

MARCY GRANGER, CLERK CITY OF BELOIT 100 STATE STREET BELOIT, WI 53511-6234 KRISTINA BENNETT, CLERK TOWN OF TURTLE 6916 COUNTY RD J BELOIT, WI 53511-8964

Subject: TREWYN ANNEXATION

The proposed annexation submitted to our office on April 26, 2023, has been reviewed and found to be in the public interest. In determining whether an annexation is in the public interest, s. 66.0217 (6), Wis. Stats. requires the Department to examine "[t]he shape of the proposed annexation and the homogeneity of the territory with the annexing village or city...." so as, to ensure the resulting boundaries are rational and compact. The statute also requires the Department to consider whether the annexing city or village can provide needed municipal services to the territory. The subject petition is for territory that is reasonably shaped and contiguous to the City of Beloit, which is able to provide needed municipal services.

The Department reminds clerks of annexing municipalities of the requirements of s. 66.0217 (9)(a), Wis. Stats., which states:

"The clerk of a city or village which has annexed shall file immediately with the secretary of administration a certified copy of the ordinance, certificate and plat, and shall send one copy to each company that provides any utility service in the area that is annexed. The clerk shall record the ordinance with the register of deeds and file a signed copy of the ordinance with the clerk of any affected school district..."

State and federal aids based on population and equalized value may be significantly affected through failure to file with the Department of Administration. Please file a copy of your annexing ordinance, including a statement certifying the population of the annexed territory. **Please include your MBR number 14588 with your ordinance.** Ordinance filing checklist available at <u>http://mds.wi.gov/</u>, click on "Help on How to Submit Municipal Records". Email scanned copy of required materials (color scan maps with color) to <u>mds@wi.gov</u> or mail to: Wisconsin Department of Administration, Municipal Boundary Review, PO Box 1645, Madison WI 53701-1645.

The petition file is available for viewing at: <u>http://mds.wi.gov/View/Petition?ID=2662</u> Please call me at (608) 264-6102, should you have any questions concerning this annexation review.

Sincerely,

Spontle

Erich Schmidtke, Municipal Boundary Review

cc: petitioner