Petition for Direct Annexation Pursuant to Section 66.0217(3)(a) WIS. STATS.

We, the undersigned, consulting all of the electors and all of the owners of the real property in the following territory of the Town of Union, Eau Claire County, Wisconsin, lying contiguous to the City of Eau Claire, petition the City of Eau Claire to annex the territory described in EXHIBIT A and show on scaled map in EXHIBIT B to the City of Eau Claire, Eau Claire County, Wisconsin.

Legal Description of the proposed territory to be annexed is attached (Exhibit A). Scaled map of proposed territory to be annexed is attached (Exhibit B) parcel #18022-2-271001-140-9000,

18022-2-271001-410-0001, 18022-2-271001-440-0001, & 18022-2-271001-440-9000

The current population of such territory is 0.

Steve Wiggins

Signature:

We, undersigned, elected that this annexation shall take effect to the full extent consistent with outstanding priorities of other annexation, incorporation or consolidation proceedings, if any.

Dated

Name of the Owner:Gateway Industrial Park Corporation				
Address of Owner: 4004 Oakwood Hills Pkwy, Ste 100, Eau Claire, WI 54701				
Date of Signing:				

EXHIBIT A

February 12, 2024

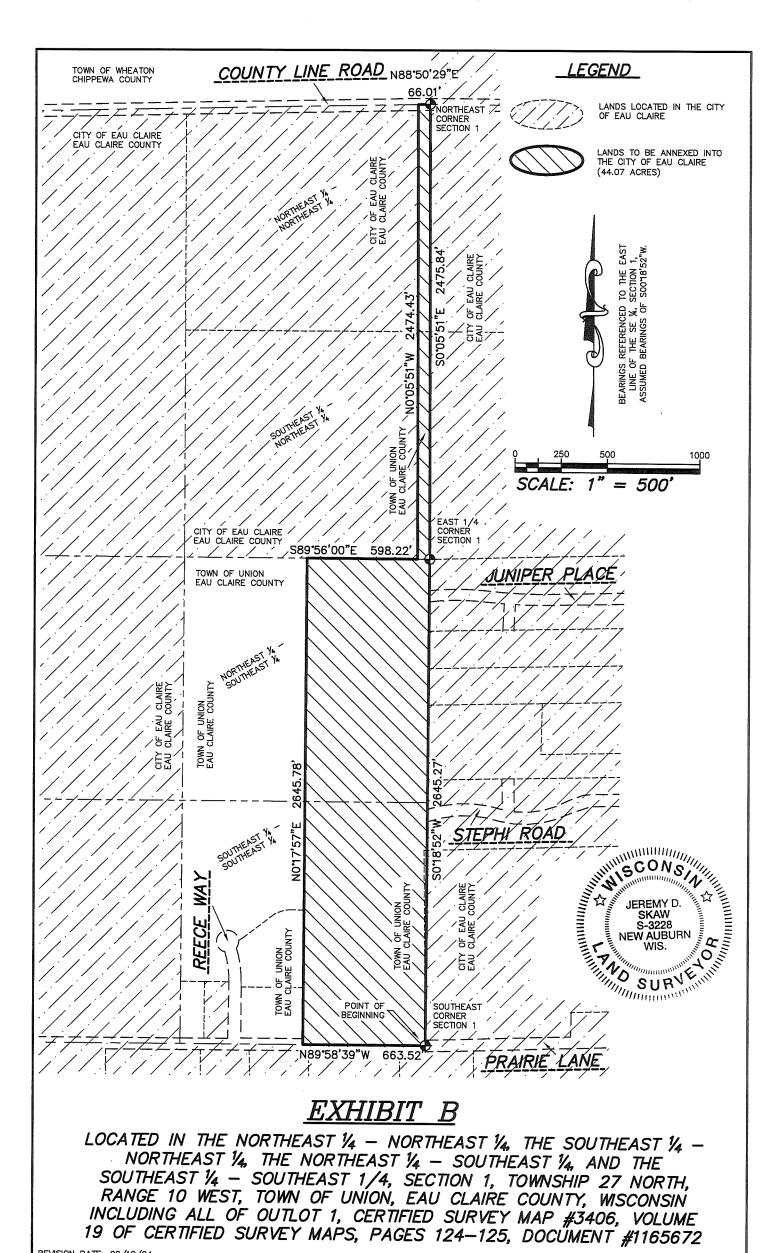
LEGAL DESCRIPTION OF LAND FOR PROPOSED ANNEXATION TO THE CITY OF EAU CLAIRE;

A PARCEL OF LAND LOCATED IN THE NORTHEAST 1/4 - NORTHEAST 1/4, THE SOUTHEAST 1/4 - NORTHEAST 1/4, THE NORTHEAST 1/4 - SOUTHEAST 1/4, AND THE SOUTHEAST 1/4 - SOUTHEAST 1/4, SECTION 1, TOWNSHIP 27 NORTH, RANGE 10 WEST, TOWN OF UNION, EAU CLAIRE COUNTY, WISCONSIN, INCLUDING ALL OF OUTLOT 1, CERTIFIED SURVEY MAP #3406, VOLUME 19 OF CERTIFIED SURVEY MAPS, PAGES 124-125, DOCUMENT #1165672 AND BEING MORE PARTICULARLY DESCRIBED AS FOLLOWS:

BEGINNING AT THE SOUTHEAST CORNER OF SAID SECTION 1; THENCE N.89°58'39"W., ALONG THE SOUTH LINE OF THE SOUTHEAST ¼ OF SAID SECTION, A DISTANCE OF 663.52 FEET; THENCE N00°17'57"E., A DISTANCE OF 2645.78 FEET TO A POINT ON THE NORTH LINE OF THE SOUTHEAST ¼ OF SAID SECTION 1, ALSO BEING THE NORTHEAST CORNER OF LOT 2 OF CERTIFIED SURVEY MAP #2593, VOLUME 14 OF CERTIFIED SURVEY MAPS, PAGES 213-216, DOCUMENT #996186; THENCE S.89°56'00"E., ALONG NORTH LINE OF THE SOUTHEAST ¼ OF SAID SECTION 1, A DISTANCE OF 598.22 FEET TO THE SOUTHWEST CORNER OF OUTLOT 1, CERTIFIED SURVEY MAP #3406, VOLUME 19 OF CERTIFIED SURVEY MAPS, PAGES 124-125, DOCUMENT #1165672; THENCE N.00°05'51"W., ALONG THE WEST LINE OF SAID OUTLOT 1, A DISTANCE OF 2474.43 FEET TO A POINT ON THE NORTH LINE OF THE NORTHEAST ¼ OF SAID SECTION 1; THENCE N.88°50'29"E., ALONG THE NORTH LINE OF THE NORTHEAST ¼ OF SAID SECTION 1, OF A DISTANCE OF 66.01 FEET TO THE NORTHEAST CORNER OF SAID SECTION 1; THENCE S.00°05'51"E., ALONG THE EAST LINE OF THE NORTHEAST ¼ OF SAID SECTION 1, A DISTANCE OF 2475.84 FEET TO THE EAST ¼ CORNER OF SAID SECTION 1; THENCE S.00°05'51"E., ALONG THE EAST LINE OF THE NORTHEAST ¼ OF SAID SECTION 1, A DISTANCE OF 2645.27 FEET TO THE SOUTHEAST CORNER OF SAID SECTION 1, A DISTANCE OF 2645.27 FEET TO THE SOUTHEAST CORNER OF SAID SECTION 1, ALSO BEING THE POINT OF BEGINNING.

SAID AREA DESCRIBED IS 1,919,621 SQ.FT., MORE OR LESS.





REVISION DATE: 02/12/24 CADD No. 23410 ANNEX

Annexation Review Questionnaire

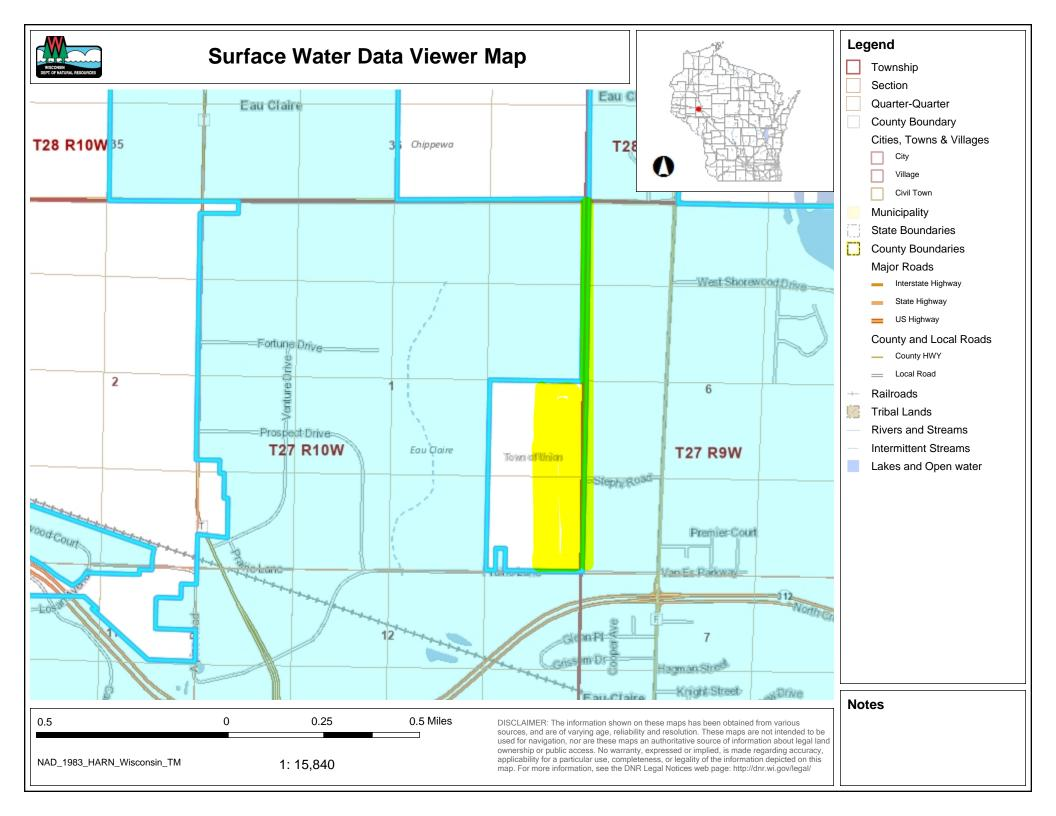
Wisconsin Department of Administration

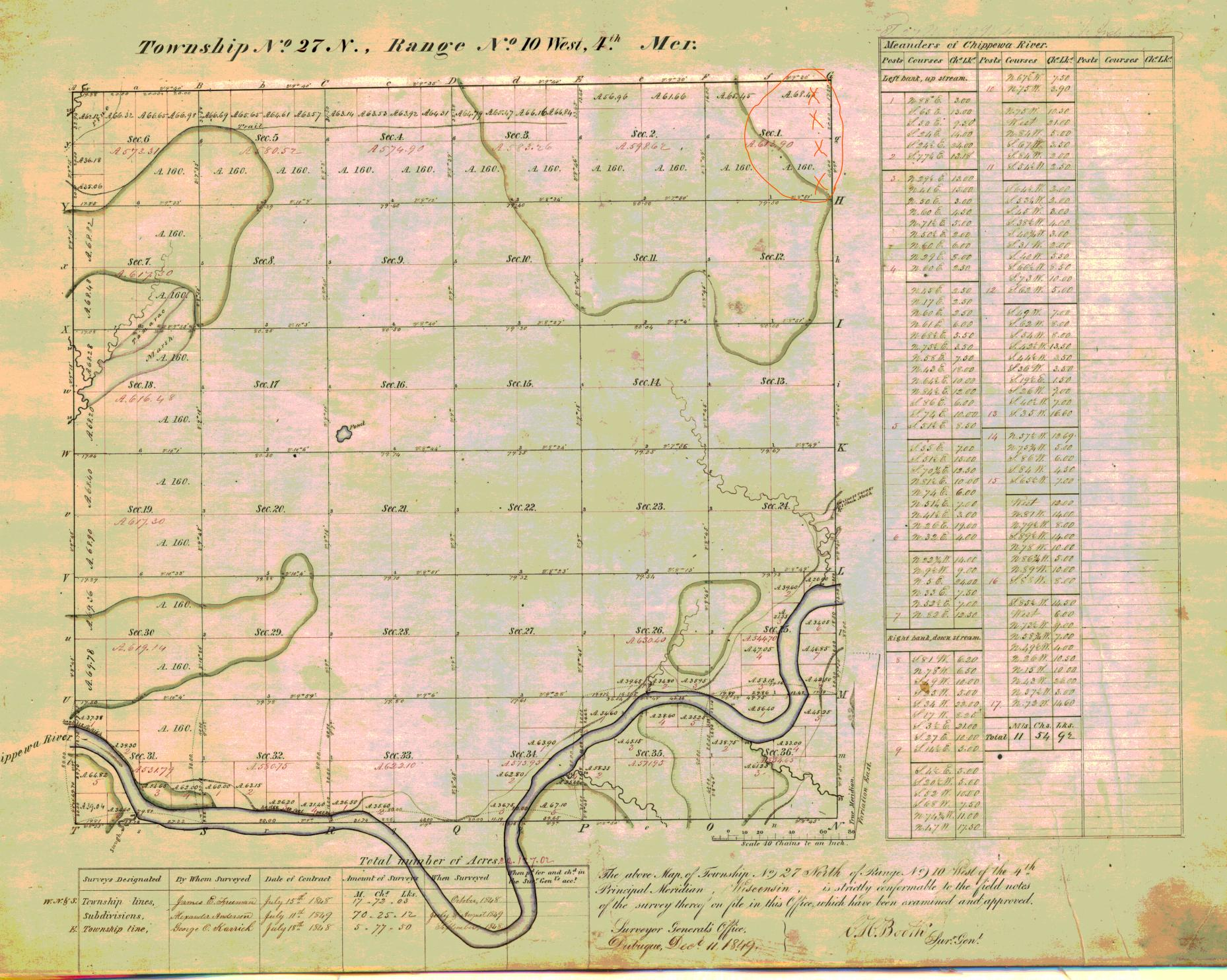
WI Dept. of Administration
Municipal Boundary Review
PO Box 1645
Madison WI 53701
608-264-6102 Fax: 608-264-6104
wimunicipalboundaryreview@wi.gov
http://doa.wi.gov/municipalboundaryreview

Petitioner: Wiggins et al		Petition Number: 14644		
Territory to be annexed:	From TOWN OF UNION	To CITY OF EAU CLAIRE		
2. Area (Acres): 1-44	TOTAL TOTAL CALL CALL	TO OTT OF EAC OFFICE		
	D	OD II Deve dom A successor		
3. Pick one: 🏻 Property Tax		OR		
a. Annual town property tax of	on territory to be annexed:	a. Title of boundary agreement		
\$		b. Year adopted		
b. Total that will be paid to To	own	c. Participating jurisdictions		
(annual tax multiplied by 5	i years):	d. Statutory authority (pick one)		
c. Paid by: □ Petitioner 🖾	City □ Village	☐ s.66.0307 ☐ s.66.0225 ☐ s.66.0301		
☐ Other:				
4. Resident Population: Electors: Total:				
5. Approximate present land	l use of territory:			
Residential:%	Recreational:%	Commercial:% Industrial:%		
Undeveloped:%				
6. If territory is undeveloped, what is the anticipated use?				
Residential: 100 % Recreational:% Commercial:% Industrial:%				
Other:%				
Comments:				
7. Has a □ preliminary or □	final plat been submitted to th	e Plan Commission: ☐ Yes		
Plat Name:				
8. What is the nature of land	I use adjacent to this territory	in the city or village?		
Residen Hal				
In the town?: Vacant/	Residential			
9. What are the basic service needs that precipitated the request for annexation?				
Sanitary sewer	Water supply □	Storm sewers		
☑ Police/Fire protection	☑ EMS	☑ Zoning		
Other	,			

10. Is the city/village or town capable of providing needed utility services?				
City/Village Ø Yes □ No Town	□ Yes □ No			
If yes, approximate timetable for providing service:	City/Village Town			
Sanitary Sewers immediately				
or, write in number of years.				
Water Supply immediately				
or, write in number of years.				
Will provision of sanitary sewers and/or water supply to the territory proposed for annexation require capital				
expenditures (i.e. treatment plant expansion, new lift stations, interceptor sewers, wells, water storage facilities)?				
□ Yes ☒ No				
If yes, identify the nature of the anticipated improvements an	d their probable costs:			
11. Planning & Zoning:				
a. Do you have a comprehensive plan for the City/Village/Town?				
Is this annexation consistent with your comprehensive plan?				
b. How is the annexation territory now zoned?				
b. How is the annexation territory now zoned?				
c. How will the land be zoned and used if annexed? R-1, R-7, R-3				
12. Elections: ☐ New ward or ☐ Existing ward? Will the annexation create a new ward or join an existing ward? For more information, please contact the Wisconsin Election Commission at (608) 266-8005, elections@wi.gov or see their				
annexation checklist here: http://elections.wi.gov/forms/el-100				
13. Other relevant information and comments bearing upon the public interest in the annexation:				
Prepared by: ☐ Town ဩr City ☐ Village	Please RETURN PROMPTLY to:			
Name: Ryan Petrie	wimunicipalboundaryreview@wi.gov			
Email: -yan. petre@earchirevi.gov	Municipal Boundary Review			
Phone: 715-839-4814	PO Box 1645, Madison WI 53701			
Date: 2-13-2024	Fax: (608) 264-6104			
(14 - 1 0040)				

(March 2018)







TONY EVERS
GOVERNOR
KATHY BLUMENFELD
SECRETARY

Municipal Boundary Review PO Box 1645, Madison WI 53701

Voice (608) 264-6102 Fax (608) 264-6104 Email: wimunicipalboundaryreview@wi.gov Web: http://doa.wi.gov/municipalboundaryreview

March 04, 2024

PETITION FILE NO. 14644

cc: petitioner

NICHOLAS KOERNER, CLERK CITY OF EAU CLAIRE PO BOX 5148 EAU CLAIRE, WI 54702-5148

BEVERLY CHRISTOPHERSON, CLERK TOWN OF UNION 1506 N TOWN HALL RD EAU CLAIRE, WI 54703-9018

Subject: WIGGINS ET AL ANNEXATION

The proposed annexation submitted to our office on February 12, 2024, has been reviewed and found to be in the public interest. In determining whether an annexation is in the public interest, s. 66.0217 (6), Wis. Stats. requires the Department to examine "[t]he shape of the proposed annexation and the homogeneity of the territory with the annexing village or city...." so as, to ensure the resulting boundaries are rational and compact. The statute also requires the Department to consider whether the annexing city or village can provide needed municipal services to the territory. The subject petition is for territory that is reasonably shaped and contiguous to the City of Eau Claire, which is able to provide needed municipal services.

Note: this annexation partially fills in an existing isolated town island area.

The Department reminds clerks of annexing municipalities of the requirements of s. 66.0217 (9)(a), Wis. Stats., which states:

"The clerk of a city or village which has annexed shall file immediately with the secretary of administration a certified copy of the ordinance, certificate and plat, and shall send one copy to each company that provides any utility service in the area that is annexed. The clerk shall record the ordinance with the register of deeds and file a signed copy of the ordinance with the clerk of any affected school district..."

State and federal aids based on population and equalized value may be significantly affected through failure to file with the Department of Administration. Please file a copy of your annexing ordinance, including a statement certifying the population of the annexed territory. **Please include your MBR number 14644 with your ordinance.** Ordinance filing checklist available at http://mds.wi.gov/, click on "Help on How to Submit Municipal Records". Email scanned copy of required materials (color scan maps with color) to mds.wi.gov or mail to: Wisconsin Department of Administration, Municipal Boundary Review, PO Box 1645, Madison WI 53701-1645.

The petition file is available for viewing at: http://mds.wi.gov/View/Petition?ID=2718
Please call me at (608) 264-6102, should you have any questions concerning this annexation review.

Sincerely,

Erich Schmidtke, Municipal Boundary Review

Sand Le