PETITION FOR ANNEXATION

The undersigned, constituting 100 percent of the owners of the following described territory located in the Town of Carson, Portage County, Wisconsin, lying contiguous to the Village of Junction City, petition the President and Common Council of said village to annex the territory described below and shown upon the attached maps, as permitted by Chapter 66 of the Wisconsin Statutes, to the Village of Junction City, Portage County, Wisconsin.

Being all of Outlot 1 of Certified Survey Map No. 11855 as recorded in Document No. 903116 and being a part of the Northwest 1/4 of Southeast 1/4 of Section 2, Township 24 North, Range 6 East, Town of Carson, Portage County, Wisconsin, being more particularly described as follows:

Commencing at the East 1/4 corner of Section 2, Township 24 North, Range 6 East;

Thence N 89°14'17" W along the North line of the Southeast 1/4 of said Section 2, 1613.67 feet, to the intersection of said North line and the northerly extension of the East line of Outlot 1 of Certified Survey Map No. 11855, said point also being the Point of Beginning (POB) of the Annexation Boundary to be described;

Thence S 01°45'01" W along the East line of Said Outlot 1 and the northerly extension thereof, 367.58 feet to the Southeast corner of said Outlot 1;

Thence N 89°09'54" W along the South line of said Outlot 1, 208.47 feet to the Southwest corner thereof;

Thence N 01°42'49" E along the West line of said Outlot 1 and the northerly extension thereof, 367.31 feet to the intersection of said West line and the North line of the Southeast 1/4 of said Section 2;

Thence S 89°14'17" E along said North line, 208.71 feet to the Point of Beginning.

Containing: 76,637 Square Feet – 1.759 Acres.

There are no persons residing in the territory.

Dated this 5th day of March, 2024

oesph J. Krzykowski/Owner

2559 Mallek Road

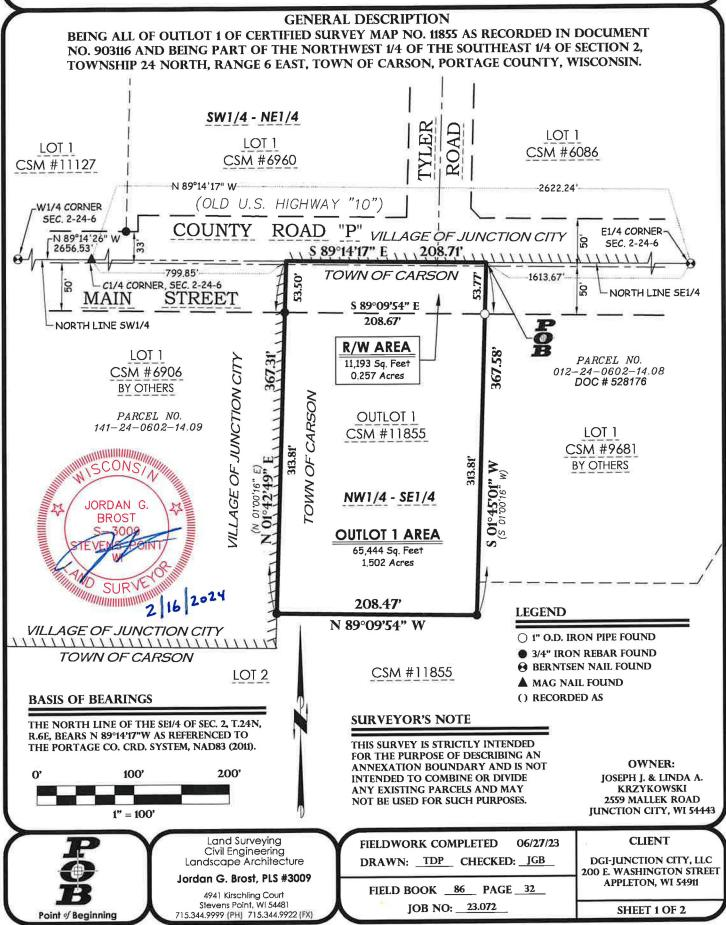
Junction City, WI 54443

Linda J. Krzykowski Owner

2559 Mallek Road

Junction City, WI 54443

ANNEXATION EXHIBIT



ANNEXATION EXHIBIT

GENERAL DESCRIPTION

BEING ALL OF OUTLOT 1 OF CERTIFIED SURVEY MAP NO. 11855 AS RECORDED IN DOCUMENT NO. 903116 AND BEING PART OF THE NORTHWEST 1/4 OF THE SOUTHEAST 1/4 OF SECTION 2, TOWNSHIP 24 NORTH, RANGE 6 EAST, TOWN OF CARSON, PORTAGE COUNTY, WISCONSIN.

Annexation Boundary - Legal Description

Being all of Outlot 1 of Certified Survey Map No. 11855 as recorded in Document No. 903116 and being a part of the Northwest 1/4 of the Southeast 1/4 of Section 2, Township 24 North, Range 6 East, Town of Carson, Portage County, Wisconsin, being more particularly described as follows:

Commencing at the East 1/4 corner of Section 2, Township 24 North, Range 6 East;

Thence N 89°14'17" W along the North line of the Southeast 1/4 of said Section 2, 1613.67 feet, to the intersection of said North line and the northerly extension of the East line of Outlot 1 of Certified Survey Map No. 11855, said point also being the Point of Beginning (POB) of the Annexation Boundary to be described;

Thence S 01°45'01" W along the East line of Said Outlot 1 and the northerly extension thereof, 367.58 feet to the Southeast corner of said Outlot 1;

Thence N 89°09'54" W along the South line of said Outlot 1, 208.47 feet to the Southwest corner thereof;

Thence N 01°42'49" E along the West line of said Outlot 1 and the northerly extension thereof, 367.31 feet to the intersection of said West line and the North line of the Southeast 1/4 of said Section 2;

Thence S 89°14'17" E along said North line, 208.71 feet to the Point of Beginning.

Containing: 76,637 Square Feet - 1.759 Acres.



OWNER:

JOSEPH J. & LINDA A.

KRZYKOWSKI

2559 MALLEK ROAD
JUNCTION CITY, WI 54443



Land Surveying Civil Engineering Landscape Architecture

Jordan G. Brost, PLS #3009

4941 Kirschling Court Stevens Point, WI 54481 715.344.9999 [PH] 715.344.9922 (FX) FIELDWORK COMPLETED 06/27/22
DRAWN: TDP CHECKED: JGB

FIELD BOOK <u>86</u> PAGE <u>32</u>

JOB NO: <u>23.072</u>

CLIENT

DGI-JUNCTION CITY, LLC 200 E. WASHINGTON STREET APPLETON, WI 54911

SHEET 2 OF 2

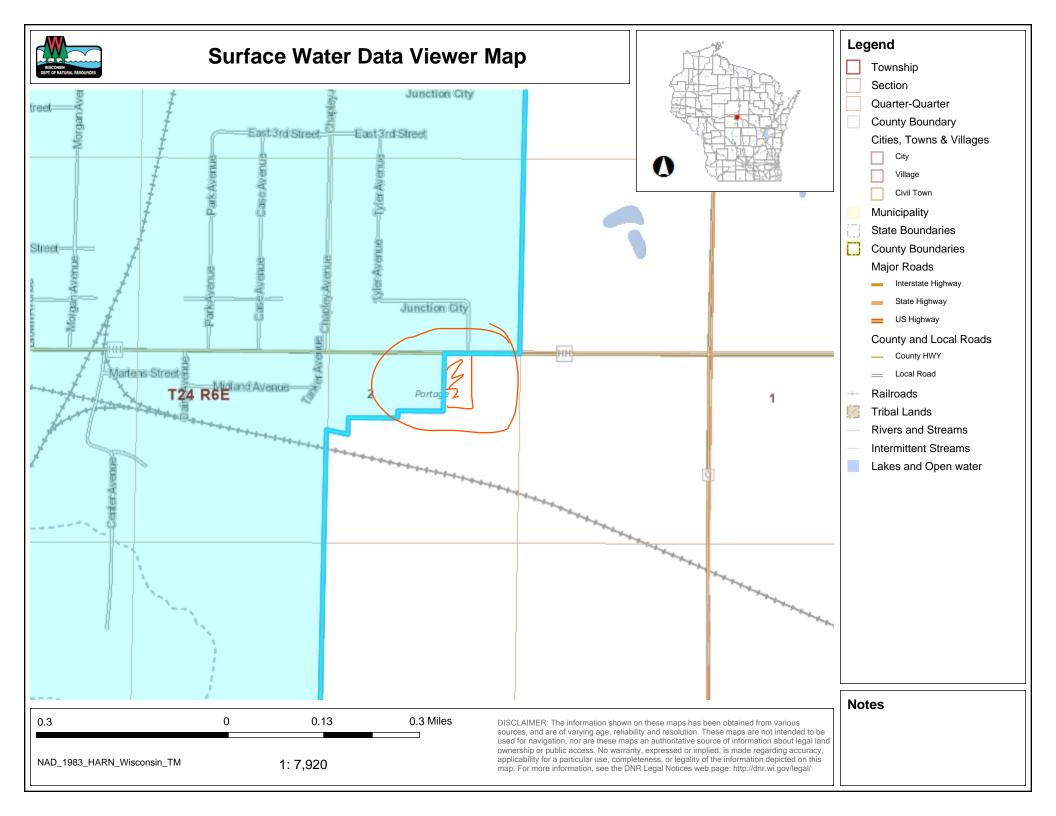
Annexation Review Questionnaire

Wisconsin Department of Administration

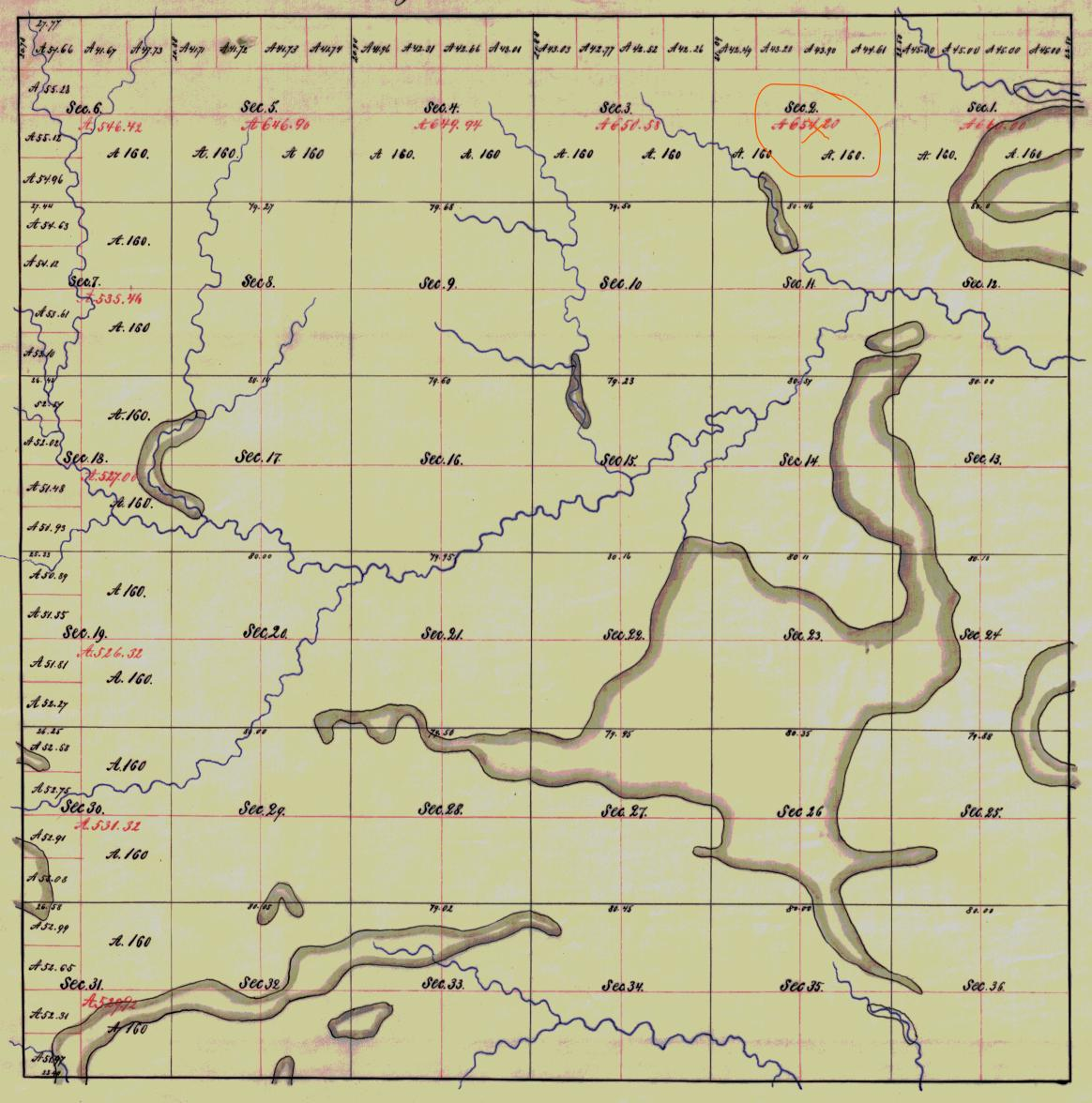
WI Dept. of Administration
Municipal Boundary Review
PO Box 1645
Madison WI 53701
608-264-6102 Fax: 608-264-6104
wimunicipalboundaryreview@wi.gov
http://doa.wi.gov/municipalboundaryreview

Petitioner: Krzykowski		Petition Number: 14650	
1. Territory to be annexed:	From TOWN OF CARSON	To VILLAGE OF JUNCTION CITY	
2. Area (Acres): 1, 759		**************************************	
3. Pick one: R Property Tax	Payments	OR Boundary Agreement	
a. Annual town property tax on territory to be annexed:		a. Title of boundary agreement	
\$ 21.68		b. Year adopted	
b. Total that will be paid to Town		c. Participating jurisdictions	
(annual tax multiplied by 5 years): 108,40		d. Statutory authority (pick one)	
c. Paid by: Petitioner		□ s.66.0307 □ s.66.0225 □ s.66.0301	
☐ Other:			
4. Resident Population: Electors: 925 Total: 1382			
5. Approximate present land	use of territory:		
Residential: 0,00 %	Recreational: 0.00 % Co	ommercial: 0.00 % Industrial: 0.00 %	
Undeveloped: 100.00 %			
6. If territory is undeveloped,	what is the anticipated use?		
Residential:% Recreational:% Commercial:% Industrial:%			
Other:%			
Comments:			
7. Has a □ preliminary or □	final plat been submitted to the F	Plan Commission: Yes No	
Plat Name:			
8. What is the nature of land	d use adjacent to this territory in	the city or village?	
In the town?: Undeve	loped		
9. What are the basic service	e needs that precipitated the re	quest for annexation?	
☐ Sanitary sewer	□ Water supply □	Storm sewers	
☐ Police/Fire protection	□ EMS □	Zoning	
Other			

10. Is the city/village or town capable of providing needed utility services?				
City/Village ☐ Yes ☐ No Town	□ Yes 🔼 No			
If yes, approximate timetable for providing service:	City/Village Town			
Sanitary Sewers immediately				
or, write in number of years.				
Water Supply immediately				
or, write in number of years.				
Will provision of sanitary sewers and/or water supply to the territory proposed for annexation require capital expenditures (i.e. treatment plant expansion, new lift stations, interceptor sewers, wells, water storage facilities)? □ Yes □ No				
If yes, identify the nature of the anticipated improvements and their probable costs:				
11. Planning & Zoning:				
a. Do you have a comprehensive plan for the City/Village/Town? ☑ Yes □ No				
Is this annexation consistent with your comprehensive plan? ☐ Yes ☒ No				
b. How is the annexation territory now zoned? A-4 General Agricultural				
c. How will the land be zoned and used if annexed?				
12. Elections: ☐ New ward or ☐ Existing ward? Will the annexation create a new ward or join an existing ward? For more information, please contact the Wisconsin Election Commission at (608) 266-8005, elections@wi.gov or see their annexation checklist here: http://elections.wi.gov/forms/el-100				
13. Other relevant information and comments bearing upon the public interest in the annexation:				
Prepared by: 🗓 Town 🗆 City 🗆 Village	Please RETURN PROMPTLY to:			
Name: Annette Stashet	wimunicipalboundaryreview@wi.gov			
Email: clerk @tn.carson.wi.go	✓ Municipal Boundary Review			
Phone: 715 498 1055	PO Box 1645, Madison WI 53701			
Date: March 17, 2024	Fax: (608) 264-6104			
(March 2018)				



Townships Nº 24 N. Range Nº 6 East 4th Sher.



Townships lines surveyed June + July 1851 Total number of oures 22,458.06 Tub divisions surveyed Septter. + October 1851



TONY EVERS
GOVERNOR
KATHY BLUMENFELD
SECRETARY

Municipal Boundary Review PO Box 1645, Madison WI 53701

Voice (608) 264-6102 Fax (608) 264-6104 Email: wimunicipalboundaryreview@wi.gov Web: http://doa.wi.gov/municipalboundaryreview

March 26, 2024

PETITION FILE NO. 14650

BETTY BRUSKI MALLEK, CLERK VILLAGE OF JUNCTION CITY PO BOX 93 JUNCTION CITY, WI 54443-0093 ANNETTE STASHEK, CLERK TOWN OF CARSON 5286 LONE ELM RD JUNCTION CITY, WI 54443-9432

Subject: KRZYKOWSKI ANNEXATION

The proposed annexation submitted to our office on March 06, 2024, has been reviewed and found to be in the public interest. In determining whether an annexation is in the public interest, s. 66.0217 (6), Wis. Stats. requires the Department to examine "[t]he shape of the proposed annexation and the homogeneity of the territory with the annexing village or city...." so as, to ensure the resulting boundaries are rational and compact. The statute also requires the Department to consider whether the annexing city or village can provide needed municipal services to the territory. The subject petition is for territory that is reasonably shaped and contiguous to the Village of Junction City, which is able to provide needed municipal services.

The Department reminds clerks of annexing municipalities of the requirements of s. 66.0217 (9)(a), Wis. Stats., which states:

"The clerk of a city or village which has annexed shall file immediately with the secretary of administration a certified copy of the ordinance, certificate and plat, and shall send one copy to each company that provides any utility service in the area that is annexed. The clerk shall record the ordinance with the register of deeds and file a signed copy of the ordinance with the clerk of any affected school district..."

State and federal aids based on population and equalized value may be significantly affected through failure to file with the Department of Administration. Please file a copy of your annexing ordinance, including a statement certifying the population of the annexed territory. **Please include your MBR number 14650 with your ordinance.** Ordinance filing checklist available at http://mds.wi.gov/, click on "Help on How to Submit Municipal Records". Email scanned copy of required materials (color scan maps with color) to mds@wi.gov or mail to: Wisconsin Department of Administration, Municipal Boundary Review, PO Box 1645, Madison WI 53701-1645.

The petition file is available for viewing at: http://mds.wi.gov/View/Petition?ID=2724
Please call me at (608) 264-6102, should you have any questions concerning this annexation review.

Sincerely,

Erich Schmidtke, Municipal Boundary Review

cc: petitioner