Request for **Annexation Review**

Wisconsin Department of Administration

WI Dept. of Administration Municipal Boundary Review 101 E. Wilson Street, 9th Floor Madison WI 53703 608-264-6102 Fax: 608-264-6104 wimunicipalboundaryreview@wi.gov

http://doa.wi.gov/municipalboundaryreview/ Petitioner Information Office use only: Name: J. Arndt. April 12, 2024 Municipal Boundary Review Wisconsin Dept. of Admin. (N6711 Linden St) 1. Town where property is located: Ta. of Lake All 5 Petitioners phone: 775 433 9143 2. Petitioned City or Village: 3. County where property is located: Jefferson Town clerk's phone: 4. Population of the territory to be annexed: 5. Area (in acres) of the territory to be annexed: 4 100 Acres 6. Tax parcel number(s) of territory to be annexed City/Village clerk's phone: (if the territory is part or all of an existing parcel): 018-0713-1223-006 (920)648-2344 Contact Information if different than petitioner: Representative's Name and Address: Surveyor or Engineering Firm's Name & Address: Phone: E-mail: E-mail: Required Items to be provided with submission (to be completed by petitioner): 1. Legal Description meeting the requirements of s.66.0217 (1) (c) [see attached annexation guide] 2. Map meeting the requirements of s. 66.0217 (1) (g) [see attached annexation guide] 3. Signed Petition or Notice of Intent to Circulate is included 4. Indicate Statutory annexation method used: Unanimous per s. 66.0217 (2), or, OR

Direct by one-half approval per s. 66.0217 (3)

5. Check or money order covering review fee [see next page for fee calculation]

Annexation Review Fee Schedule

A Guide for Calculating the Fee Required by ss.16.53 (4) and 66.0217, Wis. Stats.

Required Fees

There is an initial filing fee and a variable review fee

\$ 200 Initial Filing Fee (required with the first submittal of all petitions)

\$200 - 2 acres or less

\$350 - 2.01 acres or more

\$200 Review Fee (required with all annexation submittals except those that consist ONLY of road right-of-way)

\$200 - 2 acres or less

\$600 - 2.01 to 10 acres

\$800 - 10.01 to 50 acres

\$1,000 - 50.01 to 100 acres

\$1,400 - 100.01 to 200 acres

\$2,000 - 200.01 to 500 acres

\$4,000 - Over 500 acres

\$400. TOTAL FEE DUE (Add the Filing Fee to the Review Fee)

Attach check or money order here, payable to: Department of Administration

THE DEPARTMENT WILL NOT PROCESS AN ANNEXATION PETITION THAT IS NOT ACCOMPANIED BY THE REQUIRED FEE.

THE DEPARTMENT'S 20-DAY STATUTORY REVIEW PERIOD COMMENCES UPON RECEIPT OF THE PETITION AND REVIEW FEE

Shaded Area for Office Use Only

Date fee received: 3-25-2024


Payee: JACOB ARNDT + GAYAL OGLESBAY Check Number: 7236

Check Date: 3-25-24

Amount: 400°C

City Of Lake Mills

200D Water Street Lake Mills, WI 53551 (920) 648-2344 FAX: (920) 648-2347 www.ci.lake-mills.wi.us



Wednesday, April 10, 2024

Municipal Boundary Review Department of Administration P.O. Box 1645 Madison, WI 53701-1645

RE: Petition for Annexation; Parcel #018-0713-1223-006

To Whom It May Concern:

Please find enclosed a Request for Annexation Review with attachments, a map and legal description of the area to be considered for annexation, and a check made payable to the Wisconsin Department of Administration for the appropriate administration fees.

Please feel free to contact me with any questions.

Sincerely,

City of Lake Mills

Melissa Quest

City Clerk

Enclosures

cc:

Drake Daily, City Manager Town of Lake Mills Lake Mills Public School District Jefferson County Highway Department Jefferson County Zoning Department

ANNEXATION APPLICATION PACKET CITY OF LAKE MILLS

NOTE: YOU MUST ALSO SUBMIT AN ANNEXATION PETITION IN ACCORDANCE WITH WISCONSIN STATUTES 66.0217 or (Please Type or Print) Owner's Agent (Please Type or Print)


Property (Owner (Please Type	or Print)		s Agent (Please Type o	or Print)				
Name J. Arndt, H. Dalasbay			Bay Name_	Name M/A					
Address	527 Nob.	exry &	Addres	S		-			
City Za.	Ke 1/1/5,	10 B 5	305/ CITY_ ZODA	ono(a)					
	e(s) 775 43		relephi Mohil N	one(s) lo		-			
Fay No.			Fax No			-			
F-Mail	scbarnetta	2 1410	E-Mail	•					
L Wan _ C	- variaca	1							
1. Attacl applicat		petition	(with legal descri	ption) and scaled	map to this				
Annexati	ons (attachments) From the	<u>e Town of Lake Mi</u>	lls.					
				ls are required to c	omply with the	9			
procedu	es contained in t	he Munic	ipal Boundary Agr	eement between th	e City of Lake	9			
	I the Town of Lake				•				
Annexati	ions From the Tov	vn of Azta	alan and Town of N	Milford.					
Pursuan	t to Wisconsin St	atutes 66	5.0217(14), the Cit	y of Lake Mills is r	equired to pay	V			
annually	to these towns, f	or 5 vear	s. an amount equ	al to the amount of	property taxes	S			
that the	town levied on the	e annexe	d territory, as show	wn by the tax roll ur	nder §70.65, i	า			
the vear	in which the anno	exation is	final. As a conditi	on of annexation, th	ne City of Lake	Э			
Mills rea	uires that the petit	ioner info	orm the City of the	property taxes liabili	ty.				
			Ž						
List the	Town tax key nu	mber, ac	reage and equali	zed (full) value of e	each parcel a	S			
	essed by the tow								
	•								
			Egyplizod	(full) value	/Total)	Current Year			
Parcel	Town Tax Key #	Acrongo	· •	(Improvements)	(Total) (Value)	Taxes			
				69,400	128,700	2109.12			
2	018-0713-1223-0	400	3-11300	1,400	120, 100	21011			
3						, .			
4									
<u> </u>	<u> </u>				Annual Total				
					\$				
			• .		5 X Total \$				
					·	<u> </u>			
3 Lietth	e nonulation of th	e narcel(s) proposed to be	annexed.					
	dults (18 years ar		2 Ada	125					
	children (5-17 year								
	children (1-4 years		Marine Comments		-				
	otal	7)	****		-				

4. List the current use(s) of the land which is proposed to be annexed. If more than one general use, record the acreage of each use.
Residential
5. List the requested temporary zoning district(s) pursuant to the City Zoning Code.
RD (DeGult)
RD (Default) 6. List the existing town or extraterritorial zoning district(s) of the parcel(s).
7. Does this property contain Jefferson County Shoreland or Wetland zoning?
☐ yes ☑ no If yes, the required Annexation map is required to identify all County Shoreland or Wetland boundaries.
8. Does the property contain floodplain? ☐ yes ☑ no
9. Is this land zoned "exclusive agriculture" by the Town and has the property owner participated in a Farmland Preservation Program?
☐ yes no If yes, see acknowledgements
ACKNOWLEDGEMENTS
1. It is City of Lake Mills policy to require of all landowners filing an annexation petition to provide prior to City Council action on the petition, A) the dedication by deed of any required street or highway right-of-way in accordance with the City's Official Map, B) the payment of any existing special assessments and, C) the submission of a Certified Survey Map consistent with city code. These requirements may be incorporated into an Annexation Agreement.
2. Pursuant to the Wisconsin Department of Agriculture, Trade and Consumer Protection, when land zoned for exclusive agricultural use is rezoned, tax credits paid out must be paid back to the State of Wisconsin. You are required to complete and submit to the Department of Agriculture a Notice of Rezoning or Conditional Use/Special Exception.
3. The required annexation application fee is payable to "The Wisconsin Department of Administration" which covers the required state review costs.
4. The applicant will need to file a separate zoning amendment application for permanent zoning.
5. I ACKNOWLEDGE THAT THE ATTACHED ANNEXATION PETITION AND MAP HAVE BEEN PREPARED IN ACCORDANCE WITH WISCONSIN STATUTES 66.0217, AND THAT I HAVE READ AND UNDERSTAND THE ANNEXATION PROCEDURES AND THAT FAILURE TO PROVIDE ALL REQUIRED MATERIALS AND FEES IN ACCORDANCE WITH THE ANNEXATION PROCEDURES AND WISC. STATS. 66.0217 MAY RESULT IN THIS APPLICATION BEING WITHHELD FOR CONSIDERATION BY THE CITY.
Signature of PROPERTY OWNER Circulating the Petition 3-25-24 Date
J. Arndr Gayal Oglesbau 3-25-24 Print name

City Of Lake Mills

200D Water Street Lake Mills, WI 53551 (920) 648-2344

FAX: (920) 648-2347 website: ci.lake-mills.wi.us



PETITION OF ELECTORS AND PROPERTY OWNERS TO THE CITY OF LAKE MILLS, JEFFERSON COUNTY

We, the undersigned, constituting all of the electors and all of the owners of real property in the following territory of the Town of Lake Mills, Jefferson County, Wisconsin, lying contiguous to the City of Lake Mills petition the honorable Common Council of the said City to annex the said territory described in the attached legal description document, and shown on the attached scale map to the City of Lake Mills, Jefferson County, Wisconsin.

We, the undersigned, elect that this annexation shall take effect to the full extent consistent with outstanding priorities or other annexation, incorporation or consolidation proceedings, if any.

Signature of Petitioner

Date of Signing

Owner Elector (Mark with X)

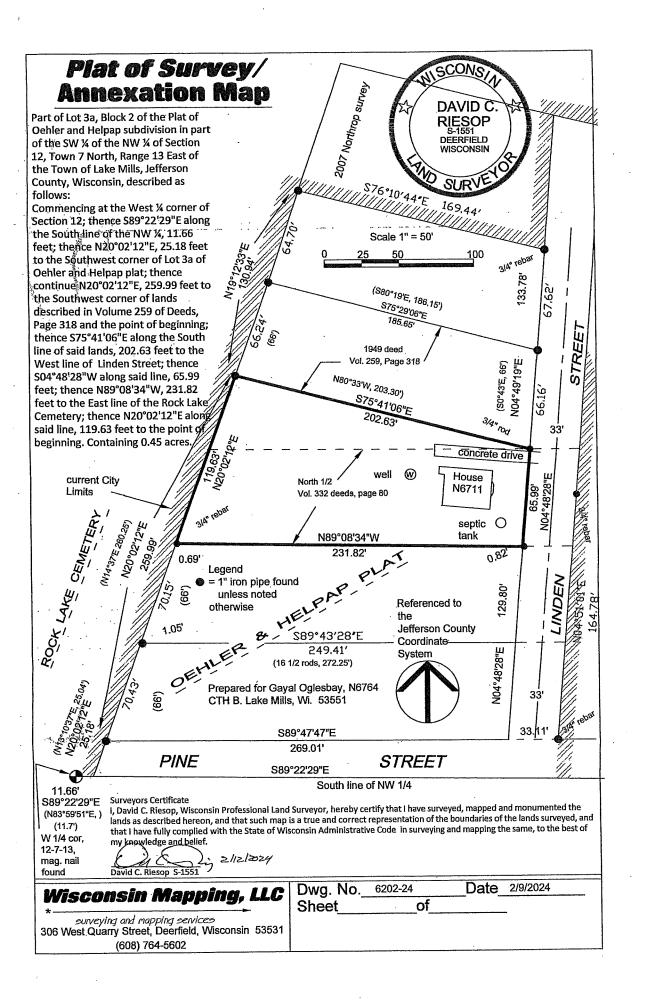
Address or Description of Property

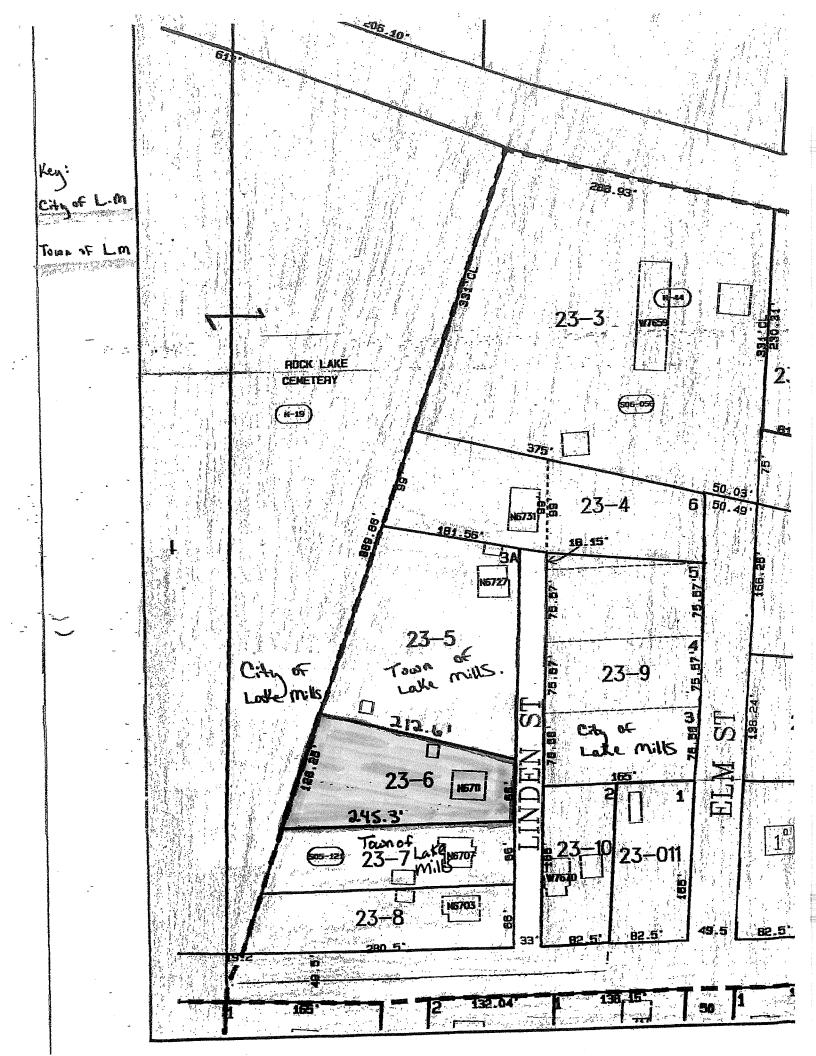
1. and

yal Ogidan

3.92.91

NGTI Linden St. Lake Mils, WI. 53551





Annexation Review Questionnaire

Wisconsin Department of Administration

WI Dept. of Administration
Municipal Boundary Review
PO Box 1645
Madison WI 53701
608-264-6102 Fax: 608-264-6104
wimunicipalboundaryreview@wi.gov
http://doa.wi.gov/municipalboundaryreview

Petitioner: Oglesbay					Pe	etition Number: 14663
1. Territory to be annexed:	From TOWN OF LAKE MIL	LS		To CITY (OF LAKE MILL	.s
2. Area (Acres):4						
3. Pick one: ☐ Property Tax	Payments	OR	□В	oundary A	greement	
a. Annual town property tax o	n territory to be annexed:		a. Title	of bounda	ry agreement _	
\$			b. Year adopted			
b. Total that will be paid to To	wn		c. Participating jurisdictions			
(annual tax multiplied by 5	years):1,034.75		d. Statu	tory author	ority (pick one)	
c. Paid by: ☐ Petitioner 📮	City □ Village		□ s.	66.0307	□ s.66.0225	□ s.66.0301
□ Other:		-				
4. Resident Population:		l:2				
5. Approximate present land	use of territory:					
Residential: 100 %	Recreational:%	Commo	ercial:	%	Industrial:	%
Undeveloped:%						
6. If territory is undeveloped,	what is the anticipated use?	?				
Residential:% Recreational:% Commercial:% Industrial:%						
Other:%						
Comments:						
7. Has a □ preliminary or □ f	inal plat been submitted to th	ne Plan (Commiss	sion: 🗆 Y	′es ⊠ No	
Plat Name:						
8. What is the nature of land use adjacent to this territory in the city or village?						
Cemetery to the West, Commercial and Residential to the East (Town Residential North and South)						
In the town?:						
9. What are the basic service needs that precipitated the request for annexation?						
	☑ Water supply I	□ Stor	m sewers	S		
☐ Police/Fire protection	□ EMS [□ Zoni	ng			
Other						

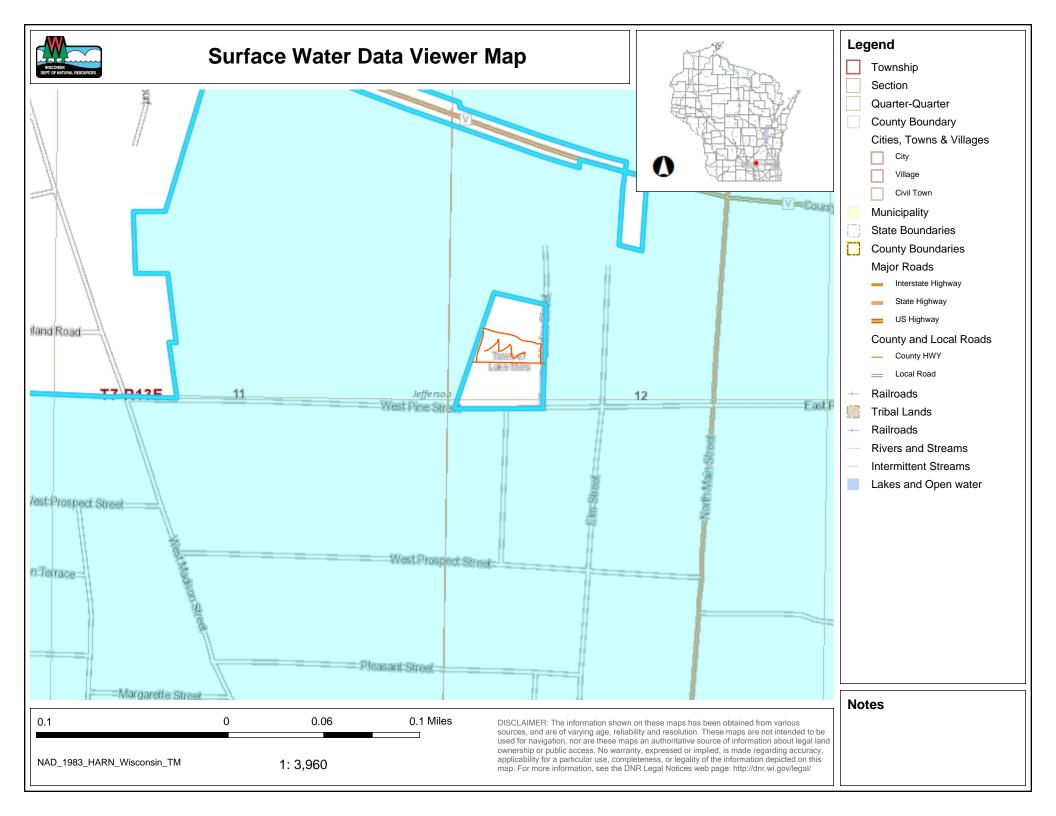
TO. IS THE CITY/VIIIA(e or	town ca	apab	le of providing	needed ut	ility se	rvices?		
City/Village	×	Yes		No	Town		Yes	X	No
If yes, approx	kimat	e timeta	able	for providing s	service:	City	/Village		Town
Sanitary Sewers immediately						X	J		
		or, write	in r	number of yea	rs.		_		
		Water S	Supp	<u>ly</u> immediately	/	X			
		or, write	in r	number of yea	rs.		_		
⊠ Yes □	No			·					wers, wells, water storage facilities)?
11. Planning & Zor		ure of t	ne a	inticipated imp	provements	and ti	neir prob	abie	e costs: water & sewer main and services
J	Ū	nnrohou	20 is 40	nlan for the	Situ /\ /illogo/	Town) [J	ı V	oo 🖂 No
a. Do you have		•		•			_		
Is this annexa	lliOH	COHSISIE	∃IIL V	nin your comp	nenensive p	Jiaii!	X.] Y	es □ No
b. How is the an	nexa	tion ter	ritory	now zoned?	Resident	ial			
c. How will the la	and b	e zone	d an	d used if anne	xed? <u>Defaul</u>	t Rura	l Develop	men	t (RD), then Zoning Amendment to Residential (R1
12. Elections: □ N	lew v	e conta	ict th	e Wisconsin E	Election Cor	mmiss	on creat	e a ı 08)	new ward or join an existing ward? For 266-8005, elections@wi.gov or see their
more information, p		re. <u>ntt</u> p	<u>.//ei</u>	•	v/torms/el	<u>-100</u>			_
more information, pannexation checkli	st he						blic inter	est	
more information, pannexation checkli 13. Other relevant	st he						blic inter	est	
more information, pannexation checkli	st he						blic inter	est	
more information, pannexation checkli 13. Other relevant	st he	mation a							
more information, pannexation checkli 13. Other relevant Prepared by:	infor	mation a	and City	comments bea			Please	RE	in the annexation:
more information, pannexation checkli 13. Other relevant Prepared by:	infor	mation :	and City City	comments bea			Please wimuni	RE	in the annexation: TURN PROMPTLY to:
more information, pannexation checkli 13. Other relevant Prepared by: Name: Mare: Mare	Town	mation and	and City City	comments bea			Please wimuni Municip	RE cipa	TURN PROMPTLY to:

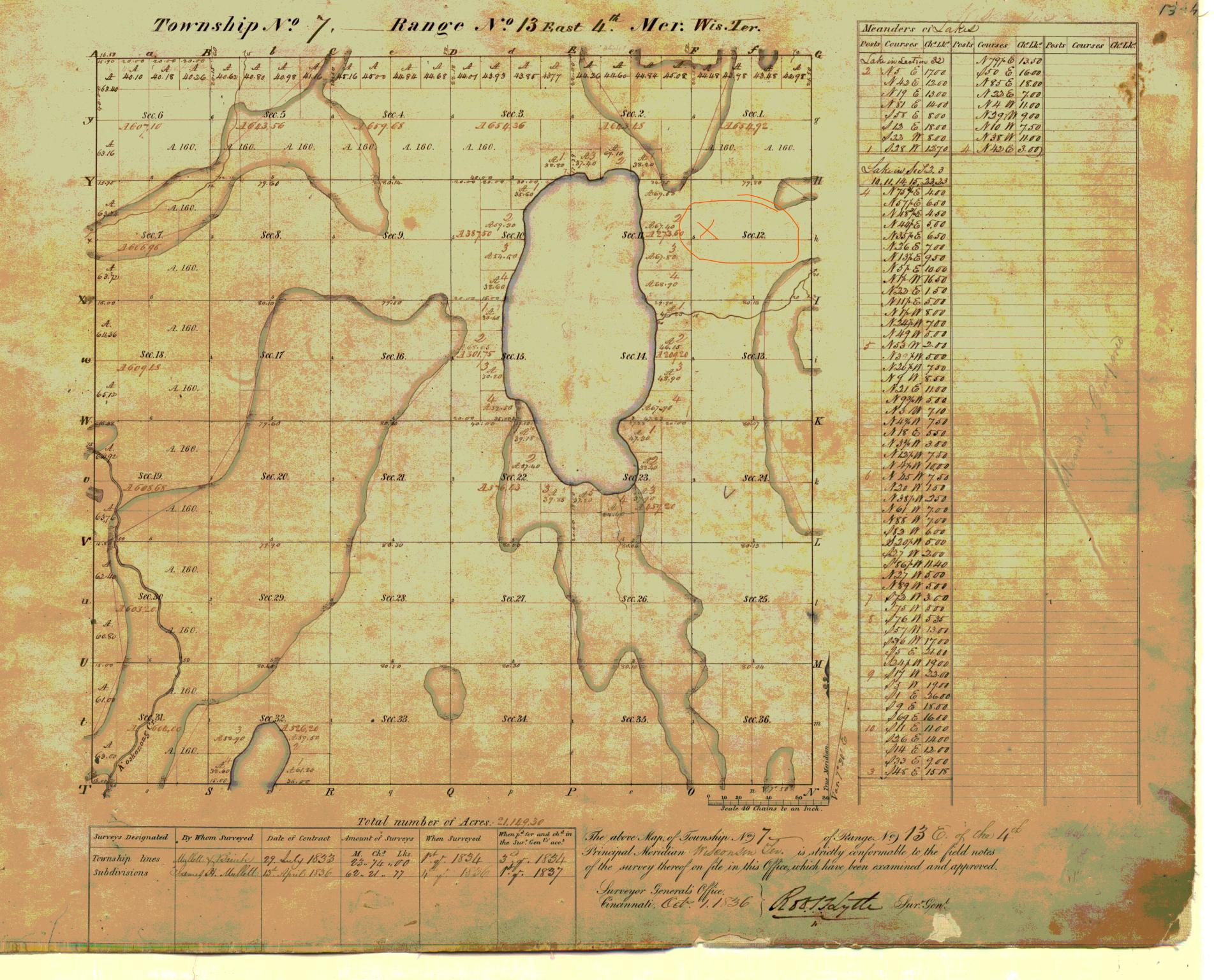
(March 2018)

PETITION # 14663	
FETTION # 14003	

REAL PROPERTY LISTERS ANNEXATION REVIEW

1. Territory to be annexed: 018-0713-1223-006	From Town of:	To City/Village of: Lake Mills
2. Checklist: (Y) Yes; (N) No; (NA)	Lake Mills Not applicable; (NC) Not checked	
Location and Position		
Y(1) Location description by gover	rnment lot, recorded private claim, ½ - ¼ s	ection, section, township, range and county
Y(2) Contiguous with existing villa	ge/city boundaries	
N (3) Creates an island area in Tow	nship (completely surrounded by city)	
N (4) Creates an island area in City	(completely surrounded by town)	
Petition and Map Informati	<u>on</u>	
Y(1) Identify owner(s) of annexed	land	
Y (2) Identify parcel ID numbers in	cluded in annexation.	
Y(3) Identify parcel ID numbers be	ing split by annexation	
Y(4) North arrow		
Y(5) Graphic Scale		
Y(6) Streets and Highways shown	and identified	
N/A (7) Legend		
Y(8) Total area/acreage of annexat	ion	
3. Other relevant information and con	nments:	
Prepared by: _Tracy Saxby_ Title: Real Property I Phone: 920-674-7254_ Date: April 16, 2024_	Municipal Bou PO Box 1645 Madison WI 53 (608) 264-6102	•







TONY EVERS
GOVERNOR
KATHY BLUMENFELD
SECRETARY

Municipal Boundary Review PO Box 1645, Madison WI 53701

Voice (608) 264-6102 Fax (608) 264-6104 Email: wimunicipalboundaryreview@wi.gov Web: http://doa.wi.gov/municipalboundaryreview

May 2, 2024

PETITION FILE NO. 14663

MISTY QUEST, CLERK CITY OF LAKE MILLS 200D WATER ST LAKE MILLS, WI 53551-1632 ROBIN UNTZ, CLERK TOWN OF LAKE MILLS 1111 S MAIN STREET LAKE MILLS, WI 53551-1816

Subject: OGLESBAY ANNEXATION

The proposed annexation submitted to our office on April 12, 2024, has been reviewed and found to be in the public interest. In determining whether an annexation is in the public interest, s. 66.0217 (6), Wis. Stats. requires the Department to examine "[t]he shape of the proposed annexation and the homogeneity of the territory with the annexing village or city...." so as, to ensure the resulting boundaries are rational and compact. The statute also requires the Department to consider whether the annexing city or village can provide needed municipal services to the territory. The subject petition is for territory that is reasonably shaped and contiguous to the City of Lake Mills, which is able to provide needed municipal services.

The Department reminds clerks of annexing municipalities of the requirements of s. 66.0217 (9)(a), Wis. Stats., which states:

"The clerk of a city or village which has annexed shall file immediately with the secretary of administration a certified copy of the ordinance, certificate and plat, and shall send one copy to each company that provides any utility service in the area that is annexed. The clerk shall record the ordinance with the register of deeds and file a signed copy of the ordinance with the clerk of any affected school district..."

State and federal aids based on population and equalized value may be significantly affected through failure to file with the Department of Administration. Please file a copy of your annexing ordinance, including a statement certifying the population of the annexed territory. **Please include your MBR number 14663 with your ordinance.** Ordinance filing checklist available at http://mds.wi.gov/, click on "Help on How to Submit Municipal Records". Email scanned copy of required materials (color scan maps with color) to mds@wi.gov or mail to: Wisconsin Department of Administration, Municipal Boundary Review, PO Box 1645, Madison WI 53701-1645.

The petition file is available for viewing at: http://mds.wi.gov/View/Petition?ID=2737
Please call me at (608) 264-6102, should you have any questions concerning this annexation review.

Sincerely,

Erich Schmidtke, Municipal Boundary Review

cc: petitioner