RESOLUTION

Initiated By:

Robert A. Fisher County Clerk

Submitted By:

Tom Cornford

County Board Chairman

SDO99

RECEIVED 06/23/2022

Municipal Boundary Review
WI Dept. of Administration

Drafted By:

Michal J. Peterson

Asst. Corporation Counsel

Date Drafted:

April 18, 2022

RESOLUTION TO AMEND DECENNIAL SUPERVISORY DISTRICT PLAN TO REFLECT ANNEXATIONS BY THE CITY OF PRAIRIE DU CHIEN

WHEREAS, Pursuant to §66.0233 Wis. Stats, the City of Prairie du Chien has annexed former Town of Bridgeport Tax Parcel Nos. 12-002-0112-00110 and 12-002-0514-0002 (see attached Exhibit "A" for "Certificate of Annexation" and "Annexation Ordinance 2022-01" recorded in the Register of Deeds Office as Doc. No. 347839) and the City has requested that both of the subject parcels be included in "County Supervisory District 1"; and,

WHEREAS, Pursuant to §66.0233 Wis. Stats, the City of Prairie du Chien has annexed former Town of Prairie du Chien Tax Parcel Nos. 12-014-0509-0000 and 12-014-0508-0005 (see attached Exhibit "B" for "Certificate of Annexation" and "Annexation Ordinance 2022-02" recorded in the Register of Deeds Office as Doc. No. 347838) and the City has requested that Parcel No. 12-014-0509-0000 be included in "County Supervisory District 6" and that Parcel No. 12-014-0508-0005 be included in "County Supervisory District 5"; and,

WHEREAS, Pursuant to §59.10(3)(c) Wis. Stats, the Crawford County Board of may amend the Decennial Supervisory District Plan to reflect municipal boundary adjustments due to annexations and the above adjustments will not change the number of Supervisory Districts; and,

WHEREAS, those adjustments will allow the subject premises to be included in existing contiguous "City Wards" and it has been determined that Districts under the "Amended Plan" shall be substantially equal in population as the current population of each parcel is zero (0).

NOW, THEREFORE, BE IT RESOLVED, that the Crawford County Board of Supervisors does hereby amend its "Decennial Supervisory District Plan" according to the municipal boundary adjustments made by the City of Prairie du Chien, the subject parcels are hereby included in the Supervisory Districts as set forth above and the amended plan is effective November 15, 2022.

BE IT FURTHER RESOLVED, that the County Clerk is directed to provide notice and copy of this Resolution to:

Municipal Boundary Review Wisconsin Department of Administration P.O. Box 1645 Madison, WI 53701-1645

Dated this 21 day of June, 2022.

Fom Cornford

County Board Chairman

Passed and approved this 2l day of June, 2022

Tom Cornford

County Board Chairman

County Clerk

CERTIFICATE OF ANNEXATION

I, Chad Abram, City Administrator of the City of Prairie du Chien, County of Crawford, State of Wisconsin, do hereby certify that the following described territory was detached from the Town of Bridgeport, Crawford County, Wisconsin and was annexed to the City of Prairie du Chien, Crawford County, Wisconsin pursuant to Section 66.0223 of the Wisconsin Statutes, by Ordinance adopted by the Common Council of the City of Prairie du Chien at a meeting held the 15th day of February, 2022:

See Exhibit "A" attached hereto and made a part hereof.

Dated this 16th day of February, 2022

(SEAL)

Chad Abram, City Administrator

City of Prairie du Chien, Crawford County, Wisconsin

Attached is a map and legal description of the area annexed, and includes parcels:

12-002-0112-0010 12-002-0514-0002

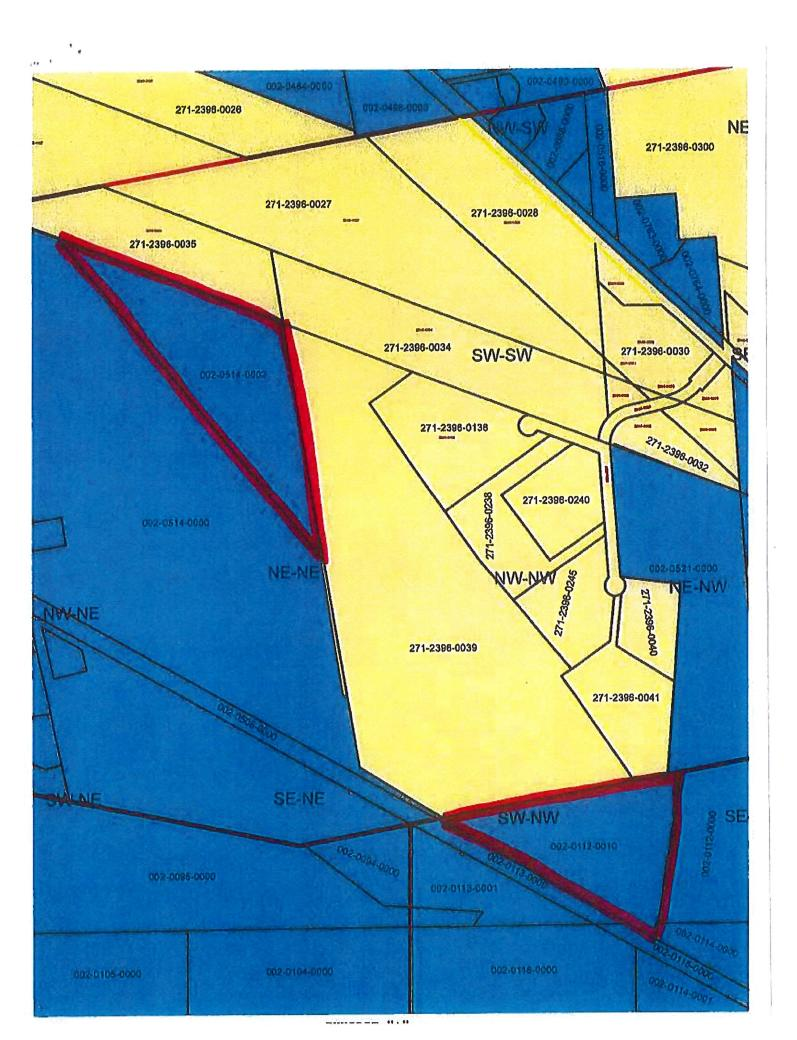
It is further certified that the population in the area annexed is 0.

I, Chad Abram, being the duly appointed and qualifying City Administrator of the City of Prairie du Chien, County of Crawford, State of Wisconsin, do hereby certify that the attached is a true, correct, and complete copy of an Ordinance Annexing Territory to the City of Prairie du Chien, Crawford County, Wisconsin duly passed on the 15th day of February, 2022, by the Common Council of the City of Prairie du Chien, Wisconsin.

I have hereunto set my hand and affixed the seal of the City of Prairie du Chien, State of Wisconsin this 16th day of February 2022.

Chad Abram, City Administrator

City of Prairie du Chien, Crawford County, Wisconsin



AN ORDINANCE ANNEXING TERRITORY FROM THE TOWN OF BRIDGEPORT TO THE CITY OF PRAIRIE DU CHIEN, CRAWFORD COUNTY, WISCONSIN

347839

RECORDED 02/17/2022 08:05 AM MELISSA C NAGEL REGISTER OF DEEDS OFFICE CRAWFORD COUNTY, WI

RECORDING FEE

30,00

PAGES: 5
**The above recording information
verifies that this document has
been electronically recorded and
returned to the submitter,**

Recording Area

Name and Return Address
Tina Fuller, City Clerk
City of Prairie du Chien
PO Box 324
214 East Blackhawk Avenue
Prairie du Chien, WI 53821

12-002-0112-0010 12-002-0514-0002

Parcel Identification Numbers (PIN)

ORDINANCE 2022-01

AN ORDINANCE ANNEXING TERRITORY TO THE CITY OF PRAIRIE DU CHIEN, CRAWFORD COUNTY, WISCONSIN

Purpose: Annexation of Territory Owned by the City Located in the Town of Bridgeport

The Common Council of the City of Prairie du Chien, Crawford County, Wisconsin, do ordain as follows:

Section 1: In accordance with the provisions of Sec. 66.0223, Wis. Stats., the real property below described located in the Town of Bridgeport, Crawford County, Wisconsin, shall be and is hereby annexed to the City of Prairie du Chien, Crawford County, Wisconsin:

See Exhibit "A" attached hereto and made a part hereof.

Section 2: From and after the date of this Ordinance, the territory described in Section 1 shall be a part of the City of Prairie du Chien for any and all purposes provided by law and all persons coming or residing within such territory shall be subject to all ordinances, rules, and regulations governing the City of Prairie du Chien. Further, that the premises above described from and after the date of this Ordinance shall be zoned AT (Agricultural Transition District).

Section 3: If any provision of this Ordinance is invalid or unconstitutional or if the application of the Ordinance to any person or circumstance is invalid or unconstitutional, such invalidity or unconstitutionality shall not affect the other provisions or applications of this Ordinance which can be given effect without the invalid or unconstitutional provision.

Section 4: This Ordinance shall be effective from and after its passage and publication as required by law.

Passed and approved this 15th day of February 2022

David Hemmer, Mayor

ATTESA

Chad Abram, City Administrator

ORDINANCE 2022-01 (ANNEXATION)

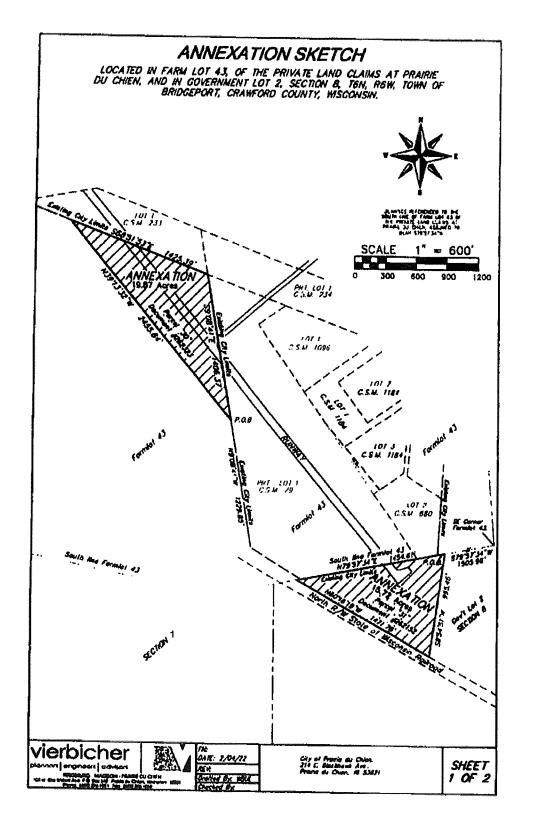
Certification

I, Tina Fuller, am the duly qualified and acting City Clerk of the City of Prairie du Chien, Crawford County, Wisconsin. I hereby certify that the aforementioned is a true and exact reproduction of the original ordinance or resolution adopted by the Common Council.

IN WITNESS WHEREOF, I have executed this Certificate in my official capacity on this 16 day of February, 2022.

(SEAL)

Tina Fuller City Clerk



Annexation Description To the City of Fraide du Chien

Parcel 002-0514-0002

A parcel of land located in form Lot 43 of the Private Land Claims at Prairie du Chien, Town of Bridgeport, Crawford County, Wisconsin, described as follows:

Commencing at the southwest comer of Lat 1, Crawford County Certified Survey Map Number 79: thence N58°01'40"W, along the westerly line of said Lat 1, 570.68 feet; thence N9°08'41"W, along the westerly line of said Lat 1, 1229.85 feet, to the Point of Beginning of this Annexation description; thence N39°13'32"W, 2455.84 feet to the southerly line of Lat 1, Crawford County Certified Survey Map Number 233, thence 568°51'53"E along the southerly line of Lat 1, Crawford County Certified Survey Map Number 233, 1425.39 feet to the easterly line of said Lat 1, Crawford County Certified Survey Map Number 79: thence 59°08'41"E, along the westerly line of said Lat 1, Crawford County Certified Survey Map Number 79: thence 59°08'41"E, along the westerly line of said Lat 1, Crawford County Certified Survey Map Number 79, 1406.37 feet to the Point of Beginning.

Annexation boundary containing 19.87 acres, more or less. And is subject to all other easements and right of ways of record,

Parcel 002-0112-0010

A parcel of land located in Government Lot 2, Section 8, T6N, R6W, Town of Bridgeport. Crawford County, Wisconsin, described as follows:

Commencing at the southeast comer of Farm Lot 43 of the Private Land Claims at Proble du Chien; thence \$79°57'34"W. 1505.96 feet along the southerly line of sold Farm Lot 43, to the Point of Beginning of this Annexation description; thence \$8°54'51"W. 995.46 feet to the northerly Right of Way line of State of Wisconsin Railroad; thence N60°16'19"W. along the northerly Right of Way line of State of Wisconsin Railroad, 1471.78 feet, to the southerly line of sold farm Lot 43; thence N79°57'34"E, along the southerly line of sold farm Lot 43; thence N79°57'34"E, along the southerly line of sold farm Lot 43; thence N79°57'34"E, along the

Annexation boundary containing 15.72 acres, more or less. And is subject to all other easements and right of ways of record.

Sheet 2 of 2

CERTIFICATE OF ANNEXATION

I, Chad Abram, City Administrator of the City of Prairie du Chien, County of Crawford, State of Wisconsin, do hereby certify that the following described territory was detached from the Town of Prairie du Chien, Crawford County, Wisconsin and was annexed to the City of Prairie du Chien, Crawford County, Wisconsin pursuant to Section 66.0223 of the Wisconsin Statutes, by Ordinance adopted by the Common Council of the City of Prairie du Chien at a meeting held the 15th day of February, 2022:

See Exhibit "A" attached hereto and made a part hereof.

Dated this 16th day of February, 2022

(SEAL)

Chad Abram, City Administrator

City of Prairie du Chien, Crawford County, Wisconsin

Attached is a map and legal description of the area annexed, and includes parcels:

12-014-0509-0000 12-014-0508-0005

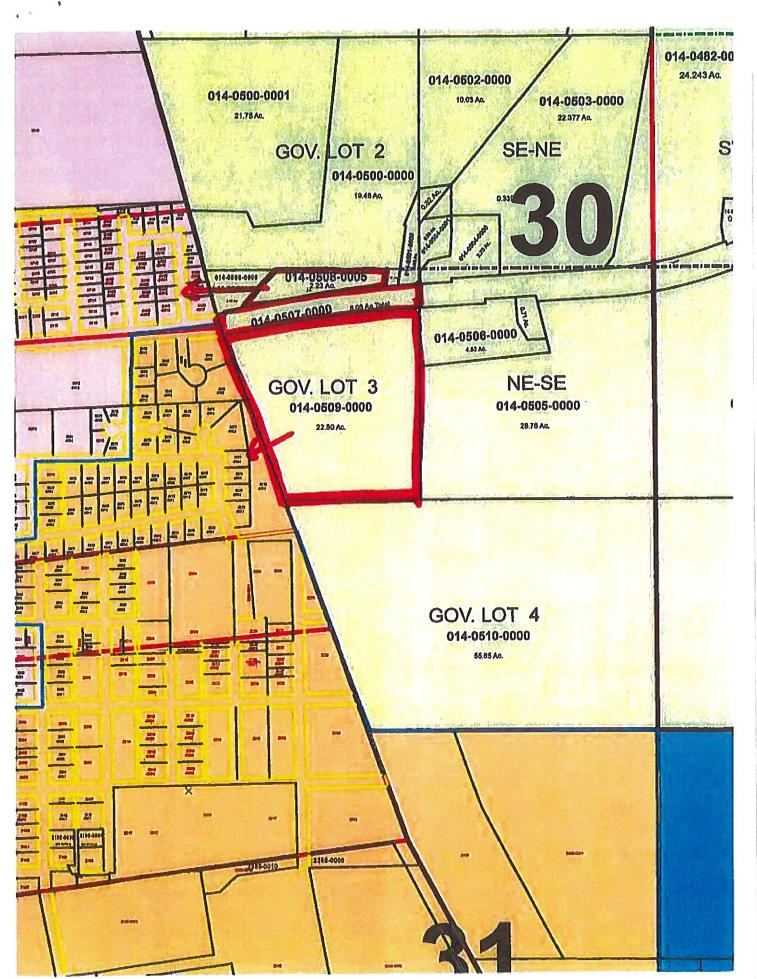
It is further certified that the population in the area annexed is 0.

I, Chad Abram, being the duly appointed and qualifying City Administrator of the City of Prairie du Chien, County of Crawford, State of Wisconsin, do hereby certify that the attached is a true, correct, and complete copy of an Ordinance Annexing Territory to the City of Prairie du Chien, Crawford County, Wisconsin duly passed on the 15th day of February, 2022, by the Common Council of the City of Prairie du Chien, Wisconsin.

I have hereunto set my hand and affixed the seal of the City of Prairie du Chien, State of Wisconsin this 16th day of February, 2022.

Chad Abram, City Administrator

City of Prairie du Chien, Crawford County, Wisconsin



AN ORDINANCE ANNEXING TERRITORY FROM THE TOWN OF PRAIRIE DU CHIEN TO THE CITY OF PRAIRIE DU CHIEN, CRAWFORD COUNTY, WISCONSIN

347838

RECORDED 02/17/2022 08:04 AM
MELISSA C NAGEL
REGISTER OF DEEDS OFFICE
CRAWFORD COUNTY, WI
RECORDING FEE 30.00

PAGES: 5

The above recording information verifies that this document has been electronically recorded and returned to the submitter.

Recording Area

Name and Return Address
Tina Fuller, City Clerk
City of Prairie du Chien
PO Box 324
214 East Blackhawk Avenue
Prairie du Chien, WI 53821

12-014-0509-0000 12-014-0508-0005 & that portion of State Highway 27 abutting

Parcel Identification Numbers (PIN)

ORDINANCE 2022-02

AN ORDINANCE ANNEXING TERRITORY TO THE CITY OF PRAIRIE DU CHIEN, CRAWFORD COUNTY, WISCONSIN

Purpose: Annexation of Territory Owned by the City Located in the Town of Prairie du Chien

The Common Council of the City of Prairie du Chien, Crawford County, Wisconsin, do ordain as follows:

Section 1: In accordance with the provisions of Sec. 66.0223, Wis. Stats., the real property below described located in the Town of Prairie du Chien, Crawford County, Wisconsin, shall be and is hereby annexed to the City of Prairie du Chien, Crawford County, Wisconsin:

See Exhibit "A" attached hereto and made a part hereof.

Section 2: From and after the date of this Ordinance, the territory described in Section 1 shall be a part of the City of Prairie du Chien for any and all purposes provided by law and all persons coming or residing within such territory shall be subject to all ordinances, rules, and regulations governing the City of Prairie du Chien. Further, that the premises above described from and after the date of this Ordinance shall be zoned AT (Agricultural Transition District).

Section 3: If any provision of this Ordinance is invalid or unconstitutional or if the application of the Ordinance to any person or circumstance is invalid or unconstitutional, such invalidity or unconstitutionality shall not affect the other provisions or applications of this Ordinance which can be given effect without the invalid or unconstitutional provision.

Section 4: This Ordinance shall be effective from and after its passage and publication as required by law.

Passed and approved this 15th day of February 2022

David Hemmer, Mayor

ATTEST

Chad Abram, City Administrator

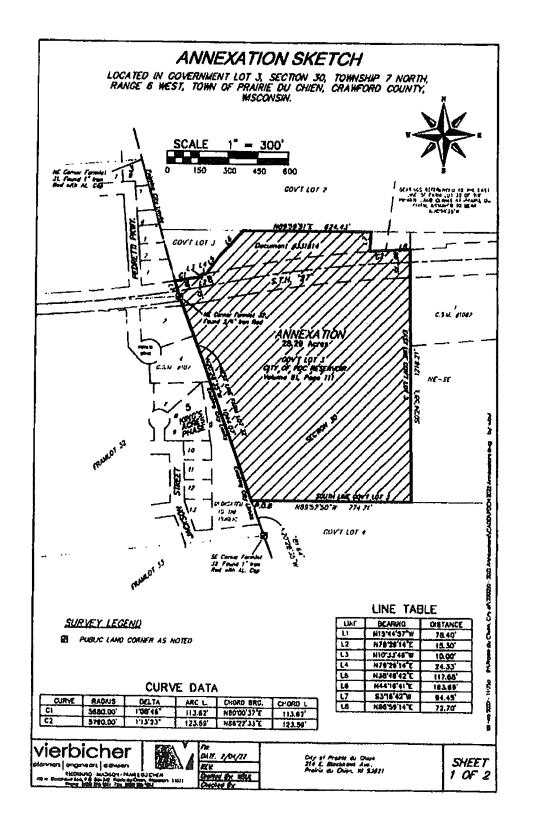
Certification

I, Tina Fuller, am the duly qualified and acting City Clerk of the City of Prairie du Chien, Crawford County, Wisconsin. I hereby certify that the aforementioned is a true and exact reproduction of the original ordinance or resolution adopted by the Common Council.

IN WITNESS WHEREOF, I have executed this Certificate in my official capacity on this 1/2 day of February, 2022.

(SEAL)

Tina Fuller City Clerk



Annexation Description To the City of Frairle du Chien

Parcels 014-0508-0005 and 014-0509-0000

A parcel of land located in Government Lot 3, Section 30, 17N, R&W, Town of Prairie du Chien, Crawford County. Wisconsin, described as follows:

Commencing at the southeast corner of Form Lot 32 of the Private Land Claims at Prairie du Chien; thence N20°28'35"W, 181.64 feet along the easterly line of said form Lot 32, to the southwest corner of Government Lot 3, Section 30, 17N, RéW, sold point being the Point of Beginning of this Annexation description; thence continuing N20*28'35"W, along the easterly line of sold Farm Lot 32, and the westerly line of sold Government Lot 3, 1044.07 feet to the northeast corner of sold Form Lot 32; thence N 15°44'57"W. along the easiety line of sold form Lot 31, and the westerly line of sold Government Lot 3, 78.40 feet to the northesty right of way line of State Trunk Highway 27, and the beginning of a curve to the left having a radius of 5680.00 feet and a central angle of 1*08'46"; thence easterly, along the northerly right of way line of State Trunk Highway 27, 113,62 feet along the arc at said curve, the long chord of which bears N80°00'37"E, 113.62 feet to the end of sold curve; thence N79°26' 14"E, along sold northerly right of way line of State Trunk Highway 27, 15.30 feet; thence N10°33'46"W, along said northerly right of way line of State Trunk Highway 27, 10,00 feet; thence N79°26' 14"E, along sold northerly right of way line of State Trunk Highway 27, 24.33 feet; thence N38°48'42"E, 117.68 feet; thence N44"16'41"E, 163.69 feet; thence N89"59'51"E, 624.43 feet; thence \$3"16'42"W, 94.45 feet to the northerly right of way line of State Trunk Highway 27, and the beginning of a curve to the right having a radius of 5790.00 feet and a central angle of 1°13'23"; thence easterly, along the northerly right of way line of State Trunk Highway 27, 123.59 feet along the arc of sold curve, the long chard of which bears N86°22'33'E, 123.59 feet to the end of sold curve; thence N86°59' 14"E, along sold northerly right of way line of State Trunk Highway 27, 72,70 feel to the easterly line of Government Lot 3, sold Section 30; thence 30°24'58"E, along said easterly line of Government Lot 3, 1218.21 feet, to the southeast corner of said Government Lot 3; thence NB9*52'50"W, along the southerly line of said Government Lot 3, 774.71 feet, to the Point of Beginning,

Annexation boundary containing 28.29 acres, more or less. And is subject to all other easements and right of ways of record,

Sheet 2 of 2